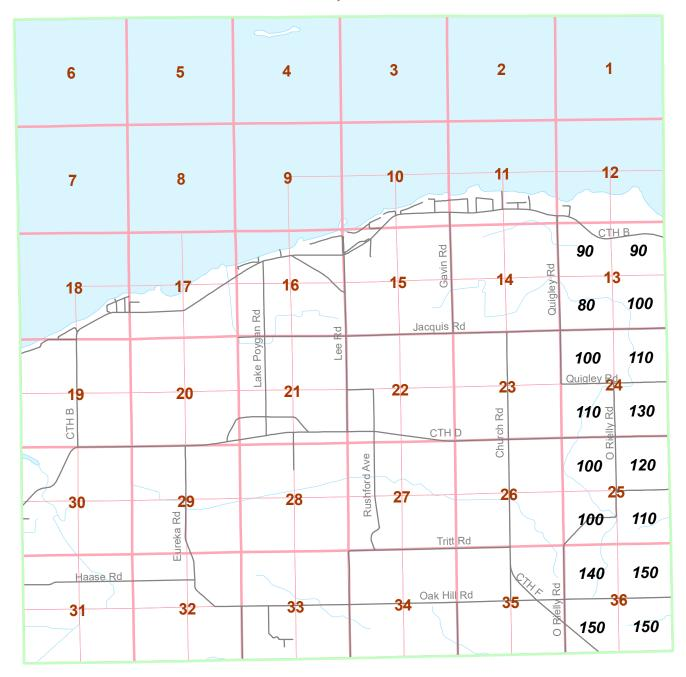
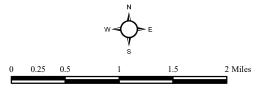
Minimum Well Casing & Cement Grout Depth* For Bedrock Wells Within the Arsenic "Special Well Casing Pipe Depth Area" Town of Poygan, Winnebago County T19N, R14E



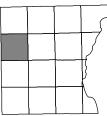
*Within each quarter section the minimum depth of the upper-enlarged drillhole, casing pipe, and cement grout is indicated by the number provided. Although unlikely, the minimum casing/grout depths provided above may not get you down to the Cambrian Sandstone. However, in any case, the casing and grout shall extend at least to the top of the Cambrian Sandstone.

Note: the first 10-15 feet of the Cambrian Sandstone is usually reddish in color and can produce water with a high iron content. You may want to also case and grout through this top layer.

Section Boundary Quarter-Section Boundary Township Boundary Roads Rivers/Streams
--



Wisconsin Department of Natural Resources Bureau of Drinking Water & Groundwater



Winnebago County

Effective Date: June 3, 2024