UNIVERSITY OF WISCONSIN SYSTEM

The University of Wisconsin System (UWS) undertakes groundwater-related research, teaching, and outreach responsibilities. These three missions are integrated through cooperation and joint appointments of research, education, and outreach and extension personnel, along with postgraduate fellows, who address groundwater issues. UWS staff members work with state and federal agencies and other partners to solve groundwater resources issues. Research is coordinated through the University of Wisconsin Water Resources Institute, which conducts annual calls for proposals followed by rigorous peer and panel review of the proposed projects. Typically, four to seven projects are funded through the Institute each year. Citizen outreach is accomplished through publications, video and audio podcasts, social media, media relations, public meetings and presentations, teleconferences, and water testing and satellite programs. In the following sections, we describe the activities of several university programs, including the University of Wisconsin Water Resources Institute, the Central Wisconsin Groundwater Center (affiliated with UW-Madison's Division of Extension and UW-Stevens Point), the Natural Resources Institute's Land and Water Programs at UW-Madison's Division of Extension, the University of Wisconsin Nutrient and Pest Management Program, and the Wisconsin State Laboratory of Hygiene.

Details of Ongoing Activities:

University of Wisconsin Water Resources Institute (WRI)

The University of Wisconsin Water Resources Institute (WRI) is one of 54 water resources institutes located on universities across the nation with core funding provided and administered by the U.S. Department of the Interior through the U.S. Geological Survey. The Institute promotes research, training, and information dissemination focused on **Wisconsin's and the nation's water resources problems. WRI is a UWS program** administratively housed at UW-**Madison's Aquatic Sciences Center, along with the** University of Wisconsin Sea Grant College Program.

FY 2023 Highlights

- In support of the Wisconsin Groundwater Research and Monitoring Program, provided UWS funding to six research projects focused on groundwater contaminants, including nitrate and road salt; water quantity challenges in the Central Sands; geochemistry and microbiology; and understanding public perspectives and values, and supported graduate and undergraduate students at UW-Milwaukee, UW-Madison, and UW-Platteville.
- Coordinated the Request for Proposals and the review process for the FY24 Joint Solicitation for the Wisconsin Groundwater Research and Monitoring Program.



Per- and polyfluoroalkyl substances (PFAS) are chemicals used in everyday items like clothing and cookware. They can accumulate in fish, wildlife and humans. Here, a WRI-funded researcher is in his lab. He is partnering with tribal communities to study PFAS in wild rice, maple sap and walleye. *Photo: Bonnie Willison*

- Supported five Water Resources Science-Policy post-graduate fellows in partnership with the Wisconsin Department of Natural Resources (DNR), Wisconsin Department of Health Services (DHS), and University of Wisconsin-Milwaukee Center for Water Policy to work on state priority groundwater and surface water challenges, including groundwater toxicology, statewide public health tracking for harmful algal bloom toxin exposure, and a statewide phosphorus conference. WRI also leveraged Aquatic Sciences Center funding to support 15 additional post- graduate fellows working on aquatic toxicology and PFAS, community flood resiliency, coastal hazards, coastal wetlands, Great Lakes fisheries, and aquaculture.
- Conducted a successful 2022 undergraduate research pilot experience for nine summer interns, resulting in several students applying for graduate water-related studies. The program expanded for summer 2023 and is offering opportunities for 31 students throughout the University of Wisconsin System. It is funded by the Freshwater Collaborative of Wisconsin, WRI, the Sea Grant College Program and Water@UW-Madison.
- Supported the annual Wisconsin Chapter of the American Water Resources Association meeting. The Wisconsin Water Library and the Wisconsin Geological and Natural History Survey continue to



Several of the undergraduates participating in the 2023 summer research opportunity program. *Photo: Jim Hurley*

post digital copies of the meetings' proceedings from 1978 to the present on a University of Wisconsin-Madison library <u>website</u> to make the water science material widely available.

- Produced six episodes of a podcast called <u>Wisconsin Water News</u> that explores relevant water topics through this easily downloadable and informative tool.
- Supported the production of 14 final project reports, 10 theses, and 58 peerreviewed publications over the past five years.

<u>Research</u>

The WRI research portfolio is supported by UW System funding for the Wisconsin Groundwater Research and Monitoring Program and includes interdisciplinary projects in four areas: groundwater, surface water, groundwater-surface water interactions, and drinking water. Groundwater is a top priority and an area of particular strength at the WRI.

During FY23, the WRI directed a wide-ranging program of priority groundwater research consisting of four new projects and three continued projects. These included short- and long-term studies both applied and fundamental in nature. They provide a balanced program of laboratory, field, and computer-modeling studies and applications aimed at preserving or improving groundwater quality and quantity. Key areas of emphasis in FY23 included research focused on groundwater contaminants, including nitrate and road salt; water quantity challenges in the Central Sands; geochemistry and microbiology; and understanding public perspectives and values and supported graduate and undergraduate students at UW-Milwaukee, UW-Madison, and UW-Platteville.

Groundwater issues investigated during the past year included:

- Measurement of bacterial transport and immobilization in variably saturated geologic materials of Wisconsin. Christopher Zahasky, Eric Roden, and Vy Le, UW-Madison. (continuing)
- Mass discharge of road salt via groundwater to surface waters in Southeastern Wisconsin. Charles Paradis, Laura Herrick, Cheryl Nenn, and Timothy Wahl, UW-Milwaukee, and Southeast Wisconsin Regional Planning Commission. (continuing)
- Data-driven groundwater depth and risk forecasting in the Central Sands region of Wisconsin for sustainable management. Jingji Huang and Ankur Desai, UW-Madison. (continuing)
- Assessment of biochar application to reduce nitrate leaching through agricultural vegetative treatment areas. Joseph Sanford, UW-Platteville. (continuing)



A WRI research project is surveying rural residents about their perceptions related to groundwater quantity and quality. This first-of-its kind survey was earlier this year mailed to those who live in rural communities across Wisconsin.

- Aligning the Wisconsin Idea on water: Interpreting public perspectives and values. Michael Cardiff, Ken Genskow, and Bret Shaw, UW-Madison. (new)
- Biomanipulation of groundwater flooding. Steven Loheide and Kenneth Potter, UW-Madison. (new)

For FY24, the UWS selected two new groundwater research projects from proposals submitted in response to the Joint Solicitation for Wisconsin Groundwater Research and Monitoring Program and will continue four **projects selected from the previous years'** solicitations. The projects are based at UW-Madison and include:

- Long-term threat of geogenic contaminants to water quality and quantity in the Midwestern Cambrian Ordovician Aquifer System. Matthew Ginder-Vogel, UW-Madison. (new)
- An experimental investigation on the leaching of per- and polyfluoroalkyl substances (PFAS) from contaminated soil. Shangping Xu and Yin Wang, UW-Milwaukee and Erin Berns-Herrboldt, UW-Green Bay. (new)
- Risk from pathogens and exposure to antibiotic resistance genes in private wells in southwest Wisconsin. Maureen Muldoon, UW-Madison. (new)


Additionally, the WRI receives an annual federal 104(B) allocation that can be used to advance groundwater and other water resources research and initiatives. This allocation is often used to fully support or augment a project selected through the state groundwater competition, freeing up state resources to invest in additional strong proposals submitted to the groundwater competition. In FY23, this allocation supported:

- Aligning the Wisconsin Idea on water: Interpreting public perspectives and values. Michael Cardiff, Ken Genskow, and Bret Shaw, UW-Madison. (continuing)
- Biomanipulation of groundwater flooding. Steven Loheide and Kenneth Potter, UW-Madison. (continuing)

In addition, this federal allocation was matched by state agency partners and used to:

• Support a Water Resources Science-Policy postdoctoral fellow in partnership with **DNR's** Fisheries Management Program to build understanding of habitat needs to support statewide fisheries in inland lakes (Dr. Ellen Albright, 2022-23).

- Support a Water Resources Science-Policy postdoctoral fellow in partnership with DNR's Fisheries Management Program to work on understanding habitat needs for the state (Dr. Bryan Maitland, 2020-22).
- Recruit and support a Water Resources Science-Policy fellow in partnership with DHS to work on public health aspects of harmful algal bloom toxin exposure (Jordan Murray, 2021-23).
- Recruit and support a Water Resources Science-Policy fellow in partnership with DHS to work on public health aspects of groundwater toxicology (AJ Jeninga, 2022-23).
- Recruit and partially support two Water Resources Science-Policy legal fellows placed at the UW-Milwaukee Center for Water Policy to work on water policy issues (Misbah Husain and Sarah Martinez, 2021-22).



Jordan Murray, a WRI-supported fellow researching harmful algal blooms at the Wisconsin Department of Health Services, shared her findings as part of the spring 2023 UW-Madison Day at the Capitol.

Lastly, the Aquatic Sciences Center (home to WRI) successfully secured a grant from the U.S. Environmental Protection Agency (EPA) to support two UW-U.S. EPA Human Health and the Environment Postdoctoral Research Fellows and two post-Masters Fellows (Drs. Prarthana Shankar and Sally Mayasich, 2019-23, and Emily Pavlovic and Alexandra Pesano, 2022-23). And, through a variety of partnerships, the Aquatic Sciences Center was also able to support post-graduate fellows to work on community flood resiliency (Jackson Parr, DHS, 2021-23), coastal hazards (Lydia Salus, Emily Rau, Sarah Brown, and Hannah Paulson, Wisconsin Department of Administration, 2019-23), coastal wetlands (Drs. Nicole Ward and Sophie Lafond-Hudson, DNR, 2021-22), aquaculture (Dr. Patrick Blaufuss, UW-Stevens Point and Milwaukee, 2020-22), and water policy (Anya Janssen and Andrian Lee, UW-Milwaukee Center for Water Policy, 2022-23).

<u>Teaching</u>

Institutions within the UWS continue to offer undergraduate- and graduate-level courses and opportunities focusing on diverse issues regarding groundwater resources. Additionally, several campuses offer for-credit, field-oriented water curriculum courses for middle and high school teachers during summer sessions. The WRI also views continuing education for P-12 teachers as an important component of its outreach and training effort. The Wisconsin Water Library, housed on the UW-Madison campus and funded by the WRI, maintains an extensive collection of curricula with innovative approaches and other educational materials for teaching water-related science in P-12 classrooms. Through the librarian's outreach to teachers last year, 33,925 students were exposed to water-science learning. The library's curricula are available for checkout by all teachers and residents in Wisconsin. The librarian also has deep experience in working with children. She put that experience to use in developing kits based on field-tested science, technology, engineering, art, and math. New this year will be additional teaching materials about marine debris, along with a new play about marine debris written in collaboration with the respected regional theater group American Players Theatre. The play premiered in Door County in fall 2022 and a video about its creation can be found here

https://www.youtube.com/watch?v=wmN4BAxN31A&t=1s The other education kits will eventually number 27 on topics such as the water cycle, art and water, and pond science. The kits contain several books, directions for a guided science experiment and other themed activities. Finally, the library provides checkout of an aquatic invasive species elementary- and middle-school curriculum collection known as an attack pack. The packs have been used to educate people about aquatic invasive species in the waters of Wisconsin and are being updated to include additional information about fish.

Grants Administration

The WRI conducts the annual outside peer review of all proposals submitted to the state of Wisconsin Joint Solicitation for Groundwater Research and Monitoring. In FY23, WRI continued to use a web-based proposal submission, review, and reporting system <u>eDrop</u>. The website enables seamless online submission and review of proposals. At the site, prospective investigators submit a proposal by filling out a series of forms and uploading their full proposal and budget. Assigned reviewers then complete their reviews through eDrop by answering a series of questions online. Once all the reviews are completed, the UW Groundwater Research Advisory Council is granted access to anonymous reviews and original proposals to help decide which proposals to recommend for funding. Agency partners also have access to the reviews to inform their selection processes. The website provides a framework for consistently capturing the same information from all the prospective investigators and reviewers, ensuring all proposals are treated equally.

Information-Sharing and Outreach Activities

The <u>University of Wisconsin Water Resources Institute website</u> offers research projects and publications. One of the site's main audiences is researchers. To that end, the site provides a clear navigational path to the WRI project listings, project reports, a groundwater research database, funding opportunities, and conference information. All of these areas are updated on a regular basis to ensure currency of information transfer. Additionally, WRI has a presence on Twitter, Facebook, and Flickr.

Video is a compelling way to share water-science information. The Institute's video catalog includes seven titles. The most popular one is "Testing well water for microorganisms." To date it has more than 13,000 views, which is a large number for a scientific topic.

The Pew Research Center, in a spring 2023 report, noted that about half of adults in this country have listened to a podcast in the past year. One in five of those responding to the Pew survey say they listen a few times a week. About 66% of survey respondents say podcasts appeal to them for learning, diversion, and entertainment. Satisfying this desire for learning through podcasts is an important reason why WRI offers podcasts. It provides five multi-part <u>podcast</u> series on topics such as groundwater, mercury in aquatic environments, and aquifers and watersheds.

During this reporting period, WRI staff were integral to the leadership and contentpopulation of Water@UW-Madsion located here - <u>https://water.wisc.edu/</u>. The site is a portal to the breadth and depth of water-**related work on the state's flagship campus, the** UW-Madison, and serves as the first stop for anyone interested in water research. Graduate students can search for departments offering courses and degrees that fit their interests. Prospective graduate students can use the site to investigate potential faculty advisors. Finally, staff and faculty can search for colleagues working on topics complementary to their own to facilitate greater interdisciplinary collaboration and efficiencies. This year, Institute Associate Director Dr. Jennifer Hauxwell advised the Water@UW-Madison executive committee, and Moira Harrington, the Institute's communications lead, and Natalie Chin, tourism outreach specialist, served on the committee. The group hosted a hybrid spring event that reached about 100 people in person and several dozen online. Additionally, WRI Director Jim Hurley serves on the Steering Committee for the Freshwater Collaborative of Wisconsin, another entity promoting collaboration, this time among University of Wisconsin System campuses.

Water Resources Publications

The program offers easily accessible publications through an <u>online site</u>, with free information or information available for a nominal cost. Topics include nitrates in groundwater, siting rain gardens, and arsenic in groundwater. The program also produces the <u>Aquatic Sciences Chronicle</u> on a quarterly basis. It circulates to roughly 5,800 electronic and print subscribers with an interest in WRI projects and related water topics. The newsletters are also posted online.

Wisconsin's Water Library

Wisconsin's Water Library is a unique resource for Wisconsin citizens. It contains more than 30,000 volumes of water-related information about the Great Lakes and the other waters of Wisconsin. The library includes a curriculum collection, dozens of educational videos, a children's collection, and more than five journals and 30 newsletters.

In addition to archival benefits, the library provides outreach by answering many in-depth reference questions on a wide range of water-related topics. In partnership with the Wisconsin Department of Natural Resources and the Wisconsin Wastewater Operator's Association (WWOA), the library offers assistance to current and future wastewater and drinking water operators of Wisconsin. The library catalogs the essential technical manuals and loans them to WWOA members around the state in support of required state license examinations.

Wisconsin's Water Library continues to catalog all groundwater research reports from projects funded by the WRI into WorldCat and MadCat, two library indexing tools that provide both worldwide and statewide access to WRI research. By having this information permanently indexed, the research results are easily available to other scientists throughout the University of Wisconsin System as well as across the nation and the world.

The library also maintains a digital archive of the entire collection <u>of Groundwater</u> <u>Research and Monitoring Program reports.</u> The archive was created in partnership with the UW Digital Collections Center and ensures a permanent and accessible electronic record of Wisconsin groundwater-related activities since 1984. Paper copies of the reports continue to be a part of the Wisconsin Water Library.

In 2022, the library started a brand-new book club to raise awareness of Ojibwe culture and teach children, parents, librarians, and educators about the water resources, with a focus on the Great Lakes. Each month, the virtual book club reached about a dozen

people. Participants expressed that the experience made them proud of their culture. Library staff also created a guide for librarians and information professionals about Traditional Ecological Knowledge, and added Ojibwe word keys to existing teaching kits about fish and freshwater ponds.

<u>Technical Research Publications Resulting From Recent WRI Groundwater</u> <u>Research and Monitoring Program-Sponsored and Other WRI-Supported Projects</u> <u>(Past Five Years):</u>

Water Resources Institute Reports

- Booth, E. G., S. P. Loheide II, D. Bart, P. A. Townsend, and A. C. Ryzak. 2019. Linking groundwater and nutrients to monitor fen ecosystems using airborne imaging spectroscopy. (University of Wisconsin-Madison). Final Report, University of Wisconsin Water Resources Institute. 20p. WR17R001/2018WI372B.
- Grundl, T., R. Newton, N. Gayner, and M.J. Salo. 2020. Anthropogenically driven changes to shallow groundwater in southeastern Wisconsin and its effects on the aquifer microbial communities. (University of Wisconsin-Milwaukee). Final Report, University of Wisconsin Water Resources Institute. 36p. WR16R001.
- Kucharik, C.J., T. Campbell. 2020. Improving water and nitrogen use efficiency under changing weather variability in the Central Sands. (University of Wisconsin-Madison). Final Report, University of Wisconsin Water Resources Institute. 18p. WR18R001.
- Lark, T., and Y. Xie. 2020. Mapping annual irrigation extent at 30-m resolution across the United States, 1997-2017. (University of Wisconsin-Madison). Final Report, UW-USGS Irrigation Mapping Project. 60 pp. G19AC00080/2016WI354G.
- Loheide, S. 2022. Impacts of Changing Frozen Ground Regimes on Groundwater Recharge. (University of Wisconsin-Madison). Final Report, University of Wisconsin Water Resources Institute. 17 pp. WR19R005/2020WI308B.
- Loheide, S., and D. M. Ciruzzi. 2019. Historic changes in groundwater use by trees in Wisconsin due to high-capacity groundwater pumping and climate variability. (University of Wisconsin-Madison). Final Report, University of Wisconsin Water Resources Institute. WR17R002.
- McLellan, S. 2021. Detection of Sewage Contamination in Urban Areas of the Great Lakes. . (University of Wisconsin-Milwaukee). Final Report, University of Wisconsin Water Resources Institute. 3 pp. WR16R005/2016WI354G.
- Plank, E., H. Yang, X. Min, Y. Wang, S. Xu. 2020. Dynamics of arsenic concentration and speciation in Wisconsin private drinking water wells. (University of Wisconsin-Milwaukee). Final Report, University of Wisconsin Water Resources Institute. 32p. WR18R002.
- Price, J. 2022. Valuing groundwater quality: A cost function analysis of Wisconsin water utilities. (University of Wisconsin-Milwaukee). Final Report, University of Wisconsin Water Resources Institute. 16 pp. WR20R002.
- Remucal, C. 2020. The impact of dissolved organic matter composition on the formation of disinfection byproducts in groundwater. (University of Wisconsin-Madison). Final Report, Final Report, University of Wisconsin Water Resources Institute. 18p. WR18R003.
- Stewart, E.D., W. Fitzpatrick, E.K. Stewart. 2021. Correlating bedrock folds and fractures to arsenic detection in drinking water, southeast Wisconsin. WR20R004
- Stewart, E.K., J. Rasmussen, J. Skalbeck, L. Brengman, M. Gotkowitz. 2018. Mapping the base of the Cambrian aquifer through geophysical modeling of Precambrian

topography, southern Wisconsin. (University of Wisconsin-Extension). Final Report, University of Wisconsin Water Resources Institute. 15p. WR17R003.

- Vitale, S., J.B. Mahoney, A. Baker. 2020. Assessment of the source and mobility of phosphorus in the hydrologic system in western Wisconsin. (University of Wisconsin-Eau Claire). Final Report, Final Report, University of Wisconsin Water Resources Institute. 19p. WR19R002.
- Vitale, S., J.B. Mahoney, A. Baker. 2021. Source to sink evaluation of phosphorus in the hydrologic system in Wisconsin: Implications for lake eutrophication. Final Report, University of Wisconsin Water Resources Institute. 17 pp. WR20R003.

Theses

- Gayner, Natalie June. 2018. River Bank Inducement Influence on a Shallow Groundwater Microbial Community and Its Effects on Aquifer Reactivity. M.S. Thesis. Freshwater Science. University of Wisconsin - Milwaukee. <u>https://dc.uwm.edu/etd/1990</u>. WR16R001.
- Haas, Lisa. 2021. Microbially-Mediated Oxidation of Trace Element-Bearing Sulfide Minerals in Sandstones of Trempealeau County, WI. MS Thesis. Geosciences. University of Wisconsin-Madison. WR19R001.
- Hamby, A., 2018. The effects of faults and changing water levels on confined sandstone aquifer water chemistry in northeastern Wisconsin. MS Thesis. University of Wisconsin-Green Bay, Green Bay, WI. WR12R004/2013WI329O.
- Hyman-Rabeler, Katrina. 2021. Impacts of Changing Frozen Ground Regimes on Groundwater Recharge. MS Thesis. 160 pp. Geological Engineering, University of Wisconsin-Madison. WR19R005/2020WI308B.
- Lepak, R. 2018. Multidimensional Tracing of Mercury Sources and Bioaccumulation Pathways Using Stable Isotopic Analyses. PhD Thesis. Environmental Chemistry and Technology. University of Wisconsin - Madison. WR18R005.
- Michaud, 2018. Long term performance of radon barrier in limiting radon flux from four uranium mill tailings containment facilities. MS Thesis, Geological Engineering, University of Wisconsin-Madison. WR13R004/2013WI314B.
- Peterson, Benjamin. 2021. Ecophysiology of mercury-methylating microorganisms in freshwater ecosystems. Ph.D. Thesis. 218 pp. Environmental Chemistry and Technology, University of Wisconsin-Madison. WR19R006/2019WI001G.
- Plank, Evvan. 2019. The Dynamics and Speciation of Arsenic in Drinking Water Wells in Eastern Wisconsin. M.S. Thesis. Geosciences. University of Wisconsin - Milwaukee. <u>https://dc.uwm.edu/etd/2328</u>. WR18R002.
- Salo, Madeline Jean. 2019. Anthropogenically Driven Changes to Shallow Groundwater in Southeastern Wisconsin and Its Effects on the Aquifer Microbial Communities. M.S. Thesis. Geosciences. University of Wisconsin - Milwaukee. <u>https://dc.uwm.edu/etd/2116.</u> WR16R001.
- Voter, Carolyn. 2019. Hydroecologic Effects of Urban Development Decisions in Residential Areas. Doctoral dissertation. University of Wisconsin-Madison, Madison, WI. WR12R002/2013WI327O.

Other Publications

Armstrong, G.J., S.E. Janssen; M.T. Tate. 2022. Measurements of Mercury Stable Isotopes during Photochemical Demethylation of Methylmercury: U.S. Geological Survey Data Release. <u>https://doi.org/10.5066/P93LDG5B</u>. WR18R005.

- Barker D, DeMaria A, Caraco D, Corsi S, Kinzelman J, Liner B, McLellan S, McFadden L, Nenn C. 2019. Detection of Wastewater Contamination - Knowledge Development Forum. Water Environment Federation, Water Science & Engineering Center, WSEC-2019-KDF_TR-001. WR16R005/2016WI354G.
- Bradbury, K., J.A. Hauxwell, M. Zhuikov. 2021. The Wisconsin Groundwater Coordinating Council: 37 years of state agency cooperation. Groundwater. Guest Editorial. <u>https://doi.org/10.1111/gwat.13141</u>.
- Bradbury, K.R., J. Hauxwell, and M. Zhuikov. 2022. The Wisconsin Groundwater Coordinating Council: 37 years of state agency cooperation. Groundwater 60. <u>https://doi.org/10.1111/gwat.13141</u>.
- Byrnes, T. K. Genskow, M. Husain, A. Meyer, Z. Raff, M. Scanlan, Z. Wu. 2022. Exploring **Wisconsin's innovative water** quality nutrient trading options. Nelson Issue Brief, April 2022, Volume 3, Number 2, p. 5. WR19R007/2020WI294B.
- Ciruzzi, D.M., S.P. Loheide II. 2021. Groundwater subsidizes tree growth and transpiration in sandy humid forests. Ecohydrology. <u>https://doi.org/10.1002/eco.2294</u>. WR17R002.
- Corsi, S.R., L.A. De Cicco, A.M. Hansen, P.L. Lenaker, B.A. Bergamaschi, B.A. Pellerin, D.K. Dila, M.J. Bootsma, S.K. Spencer, M.A. Borchardt, and S.L. McLellan. 2021.
 Optical properties of water for prediction of wastewater contamination, human-associated bacteria, and fecal indicator bacteria in surface water at three watershed scales. Environmental Science & Technology 55: 13770-13782.
 WR16R005/2016WI354G.
- Dematatis, M., A. Plechacek, M. Mathews, D.B. Wright, F. Udenby, M.B. Gotkowitz, and M. Ginder-Vogel. 2020. Spatial and temporal variability of radium in the Wisconsin Cambrian-Ordovician aquifer system. AWWA Water Science. <u>https://doi.org/10.1002/aws2.1171</u>.
- Feiner, Z.S., A.D. Shulz, G.G. Sass, A. Trudeau, M.G. Mitro, C.J. Dasso, A.W. Latzka, D.A. Isermann, B.M. Maitland, J.J. Homola, H.S. Embke, M. Preul. 2022. Resist-accept-direct (RAD) considerations for climate change adaptation in fisheries: the Wisconsin experience. Fisheries Management and Ecology 00: 1-18. https://doi.org/10.1111/fme.12549. WR19R007/2020WI294B
- Fuhrmann, M., C. Benson, J. Waugh, M. Williams, and H. Arlt. 2019. Proceedings of the Radon Barriers Workshop July 25–26, 2018, NRC Headquarters, Rockville, MD. US Nuclear Regulatory Commission, NUREG/CP-0312. WR15R008/2015WI359S.
- Fuhrmann, Mark; Michaud, Alex; Salay, Michael; Benson, Craig H; Likos, William J;
 Stefani, Nicolas; Waugh, W. Joseph; Williams, Morgan M. Lead-210 profiles in radon barriers, Indicators of long-term Radon-222 transport. Applied Geochemistry, November 2019, Vol.110. DOI: 10.1016/j.apgeochem.2019.104434.
 WR15R008/2015WI359S.
- Hamilton, D.P., Magee, M.R., Wu, C.H., Kratz, T.K. 2018. Ice cover and thermal regime in a dimictic seepage lake under climate change. Inland Waters 8:3, 381-398. DOI: <u>10.1080/20442041.2018.1505372</u>. WR11R003/2011WI268B.
- Holly, M.A., R.A. Larson, E. Cooley, and A. Wunderlin. 2018. Silage storage runoff characterization: Annual nutrient loading rate and first flush analysis of bunker silos. Agriculture, Ecosystems, and Environment 264:85-93. WR11R007/2011WI298O.
- Husain, M., M. Scanlan, and S. Martinez. 2022. Policy Brief Keeping the National Flood Insurance Program (NFIP) Afloat: Updating Maps, Premiums, and Minimum Standards. University of Milwaukee Center for Water Policy. <u>https://uwm.edu/centerforwaterpolicy/wp-content/uploads/sites/170/2022/02/NFIP-</u>

<u>https://uwm.edu/centerforwaterpolicy/wp-content/uploads/sites/170/2022/02/NFIP-</u> <u>Policy-Brief-Final-1.19.22.pdf</u>. WR19R007/2020WI294B. Janssen, S.E., R.F. Lepak, M.T. Tate, J.M. Ogorek, J.F. DeWild, C.L. Babiarz, J.P. Hurley, and D.P. Krabbenhoft. 2019. Rapid pre-concentration of mercury in solids and water for isotopic analysis. Analytica Chimica Acta 1054:95-103. <u>https://doi.org/10.1016/j.aca.2018.12.026</u>. WR18R005/USGS G19AP00003.

Jeon, B., A. Scircle, J.V Cizdziel, J. Chen, O. Black, D.J. Wallace, Y. Zhou, R.F. Lepak, and J.P. Hurley. 2020. Historical deposition of trace metals in a marine sapropel from Mangrove Lake, Bermuda with emphasis on mercury, lead, and their isotopic composition. Journal of Soils and Sediments: 1-11. WR18R005/USGS G19AP00003.

- Kniffin, M., K.R. Bradbury, M. Fienen, and K. Genskow. 2020. Groundwater model simulations of stakeholder-identified scenarios in a high-conflict irrigated area. Groundwater 58:973-86. <u>https://doi.org/10.1111/gwat.12989</u>.
- Lapides, D. A., Maitland, B. M., Zipper, S. C., Latzka, A. W., Pruitt, A., & Greve, R. 2022. Advancing environmental flows approaches to streamflow depletion management. Journal of Hydrology, 127447. <u>https://doi.org/10.1016/j.jhydrol.2022.127447</u>. WR19R007/2020WI294B.
- Lapides, Dana A.. 2022. Using sporadic streamflow measurements to improve and evaluate a streamflow model in ungauged basins in Wisconsin. Journal of Hydrologic Engineering 27.4: 04022004. <u>https://ascelibrary.org/doi/abs/10.1061/%28ASCE%29HE.1943-5584.0002163</u>. WR19R007/2020WI294B
- Lepak, R.F., J.C. Hoffman, S.E. Janssen, D.P. Krabbenhoft, J.M Ogorek, J.F. DeWild, M.T. Tate, C.L. Babiarz, R. Yin, E.W. Murphy, D.R. Engstrom and J.P. Hurley. 2019.
 Mercury Source Changes and Food Web Shifts Alter Contamination Signatures of Predatory Fish from Lake Michigan. Proceedings of the National Academy of Sciences of the United States of America 116:23600-23608. doi.org/10.1073/pnas.1907484116 WR18R005/USGS G19AP00003.
- Lepak, R.F., J.M. Ogorek, K.K. Bartz, S.E. Janssen, M.T. Tate, Y. Runsheng, J.P. Hurley, D.B. Young, C.A. Eagles-Smith, and D.P. Krabbenhoft. 2022. Using Carbon, Nitrogen, and Mercury Isotope Values to Distinguish Mercury Sources to Alaskan Lake Trout. Environ. Sci. Technol. Lett. 2022, 9, 312–319. <u>https://doi.org/10.1021/acs.estlett.2c00096</u>. USGS-NIWR fellowship (Award No. MSN197848).
- Lepak, R.F., M.T. Tate, J.M. Ogorek, J.F. DeWild, B.D. Peterson, J.P. Hurley, and D.P. Krabbenhoft. 2021. Aqueous elemental mercury production versus mercury inventories in the Lake Michigan airshed: deciphering the spatial and diel controls of mercury gradients in air and water. Environmental Science & Technology Water 1:719-727. <u>https://doi.org/10.1021/acsestwater.0c00187</u>. USGS award no. MSN197848.
- Lepak, R.F., S.E. Janssen, D.R. Engstrom, D.P. Krabbenhoft, M.T. Tate, R.Yin, W.F. Fitzgerald, S. A. Nagorski, and J.P. Hurley. 2020. Resolving atmospheric mercury loading and source trends from isotopic records of remote North American lake sediments. Environmental Science & Technology 54:9325-9333. https://doi.org/10.1021/acs.est.0c00579. USGS award no. MSN197848.
- Li, W., C. Wu, and W. Choi. 2018. Predicting future urban impervious surface distribution using cellular automata and regression analysis. Earth Science Informatics 11: 19-29. <u>https://doi.org/10.1007/s12145-017-0312-8</u>. WR13R004/2013WI314B.
- Luczaj, J., and H. Huang. 2018. Copper and sulfur isotope ratios in Paleozoic-hosted Mississippi Valley-type mineralization in Wisconsin, USA. Applied Geochemistry 89:173-179. <u>https://doi.org/10.1016/j.apgeochem.2017.12.013</u>. WR07R004.

- Lv, G., Li, Z., Elliott, L., Schmidt, M.J., MacWilliams, M.P., Zhang, B. 2018. Impact of tetracycline-clay interactions on bacterial growth. Journal of Hazardous Materials in press. <u>http://doi.org/10.1016/j.jhazmat.2017.09.029</u>. WR10R006/2010WI2850.
- Madenjian, C. P., Janssen, S. E., Lepak, R. F., Ogorek, J. M., Rosera, T. J., DeWild, J. F., Krabbenhoft, D.P., Cogswell, S.F. and Holey, M. E. (2018). Mercury Isotopes Reveal an Ontogenetic Shift in Habitat Use by Walleye in Lower Green Bay of Lake Michigan. Environmental Science & Technology Letters, 6(1), 8-13. WR18R005.
- Magee, M.R. 2019. Climate Wisconsin 2050. Scenarios of a State of Change: Lakes. Wisconsin Initiative on Climate Change Impacts (WICCI). <u>https://wicci.wisc.edu/wp-</u> <u>content/uploads/2019/12/climate-wisconsin-2050-lakes.pdf.</u> WR16R003/2016WI351B.
- Magee, M.R., C.L. Hein, J.R. Walsh, P.D. Shannon, M.J. Vander Zanden, T.B. Campbell, G. Hansen, J.A. Hauxwell, G.D. LaLiberte, T.P. Parks, G.G. Sass, C.W. Swanston, M.K. Janowiak. 2019. Scientific advances and adaptation strategies for Wisconsin lakes facing climate change. Lake and Reservoir Management 35. doi: 10.1080/10402381.2019.1622612. WR16R003/2016WI351B.
- Maitland, B.M., and A.W. Latzka. 2022. Shifting climate conditions affect recruitment in Midwestern stream trout, but depend on seasonal and spatial context. Ecosphere 13, e4308. <u>https://doi.org/10.1002/ecs2.4308</u>. WR21R005/G21AP10608.
- Martinez, S. and M.K. Scanlan. 2022. Great Lakes restoration and the Public Trust Doctrine: Milwaukee's restoration obstacles and opportunities (9/26/22). 12 Sea Grant Law & Policy Journal 1 (2022). Available at SSRN: <u>https://ssrn.com</u>. WR21R005/G21AP10608.
- Martinez, S., M. Scanlan, and M. Husain. 2022. Policy Brief Public Rights in Milwaukee's Fresh Coast: Is the Proposed Dredged Material Management Facility an Opportunity for the Community? University of Milwaukee Center for Water Policy. <u>https://uwm.edu/centerforwaterpolicy/wp-content/uploads/sites/170/2022/01/Public-Rights-in-MKE-Fresh-Coast-Policy-Brief-PDF-Final.pdf</u>. WR19R007/2020WI294B.
- Mathews, M. S.R. Scott, M.B. Gotkowitz, and M. Ginder-Vogel. 2021. Association of radionuclide isotopes with aquifer solids in the Midwestern Cambrian-Ordovician Aquifer System. ACS Earth and Space Chemistry 5:268-78. https://doi.org/10.1021/acsearthspacechem.0c00279
- Milstead, R.P., and C.K. Remucal. 2021. Molecular-level insights into the formation of traditional and novel halogenated disinfection byproducts. ACS EST Water 1:1966-74. <u>https://doi.org/10.1021/acsestwater.1c00161</u>. WR18R003.
- Ogorek, J.M., R.F. Lepak, J.C. Hoffman, J.F. DeWild, T.J. Rosera, M.T. Tate, J.P. Hurley, and D.P. Krabbenhoft. 2021. Enhances susceptibility of methylmercury bioaccumulation into seston of the Laurentian Great Lakes. Environmental Science & Technology 55:12714-12723. <u>https://doi.org/10.1021/acs.est.1c02319</u>. USGS award no. MSN197848.
- Pan, F. and W. Choi. 2018. Effects of urban imperviousness scenarios on simulated storm flow. Environmental Monitoring and Assessment 190: 499. https://doi.org/10.1007/s10661-018-6874-1. WR13R004/2013WI314B.
- Parish, A.L., A.D. Kendall, A.M. Thompson, R.S. Stenjem, and D.W. Hyndman. 2019.
 Cellulosic biofuel crops alter evapotranspiration and drainage fluxes: Direct quantification using automated equilibrium tension lysimeters. GCB Bioenergy 11:505-516. <u>https://doi.org/10.1111/gcbb.12585W</u>. R10R003/2010WI2820.
- Plechacek, A., S.R. Scott, M.B. Gotkowitz, M. Ginder-Vogel. 2022. Strontium and radium occurrence at the boundary of a confined aquifer system. Applied Geochemistry 142:105332. <u>https://doi.org/10.1016/j.apgeochem.2022.105332</u>.

- Rosera, T.J., S.E. Janssen, M.T Tate, R.F Lepak, J.M. Ogorek, J.F. DeWild, C.L. Babiarz, D.P. Krabbenhoft and J.P. Hurley. 2020. Isolation of Methylmercury Using Distillation and Anion-Exchange Chromatography for Isotopic Analyses in Natural Matrices. Analytical and Bioanalytical Chemistry 412:681–690. doi.org/10.1007/s00216-019-02277-0. <u>https://doi.org/10.1007/s00216-019-02277-0</u>. WR18R005/USGS G19AP00003.
- Rosera, T.J., S.E. Janssen, M.T. Tate, R.F. Lepak, J.M. Ogarek, J.F. DeWild, D.P. Krabbenhoft, and J.P. Hurley. 2022. Methylmercury stable isotopes: new insights on assessing aquatic food web bioaccumulation in legacy impacted regions. ACS EST Water 2,5:701-709. <u>https://doi.org/10.1021/acsestwater.1c00285</u>. USGS-G18AC00354.
- Scanlan, M,K. and M. Husain. 2022. Disadvantaged Communities, Water Justice & The Promise of The Infrastructure Investment and Jobs Act, 52 Seton Hall Law Review 1513. Available at SSRN: <u>https://ssrn.com/abstract=4128452</u>. WR21R005/G21AP10608.
- Stelzer, R.S., and J.T. Scott. 2018. Predicting nitrate retention at the groundwatersurface water interface in sandplain streams. Journal of Geophysical Research: Biogeosciences123:2824–2838. <u>https://doi.org/10.1029/2018JG004423</u>. WR15R003.
- Stelzer, R.S., T.B. Parr, and M.Coulibaly. 2020. A ten year record of nitrate retention and solute trends in a Wisconsin sand plains stream: temporal variation at multiple scales. Biogeochemistry 147:125-147. <u>https://doi.org/10.1007/s10533-019-00631-z</u>. WR15R003.
- Stenjem, R.S., A.M. Thompson, K.G. Karthikeyan, B.J. Lepore, A.D. Kendall, and D.W. Hyndman. 2019. Quantity and quality of water percolating below the root zone of three biofuel feedstock crop systems. Agricultural Water Management 221:109-119. <u>https://doi.org/10.1016/j.agwat.2019.04.008</u>. WR10R003/2010WI2820.
- Stewart, E.D., E.K. Stewart, K.R. Bradbury, and W. Fitzpatrick. 2021. Correlating bedrock folds to higher rates of arsenic detection in groundwater, southeast Wisconsin, USA. Groundwater. <u>https://doi.org/10.1111/gwat.13102</u>
- Sun, X., R. Yin, L. Hu, Z. Guo, J.P. Hurley, R.F. Lepak, and X. Li. 2020. Isotopic tracing of mercury sources in estuarine-inner shelf sediments of the East China Sea. Environmental Pollution, 114356. WR18R005/USGS G19AP00003.
- Trainer, E.L., Ginder-Vogel, M.A., and C.K. Remucal. 2020. Organic structure and solid characteristics determine reactivity of phenolic compounds with synthetic and reclaimed manganese oxides. Environmental Research: Water Research & Technology, (3), 2020. <u>https://doi-org.ezproxy.library.wisc.edu/10.1039/C9EW00859D</u>. WR18R003.
- Voter, C.B. and S.P. Loheide II. 2018. Urban residential surface and subsurface hydrology: Synergistic effects of low-impact features at the parcel scale. Water Resources Research *54*, 8216–8233. https://doi.org/10.1029/2018WR022534. WR12R002/2013WI3270.
- Voter, C.B., and S.P. Loheide II. 2020. Where and when soil amendment is most effective as a low impact development practice in residential areas. Journal of the American Water Resources Association 56:776-89. <u>https://doi.org/10.1111/1752-1688.12870</u>. WR12R002/2013WI3270.
- Voter, C.B., C. Hein, J. Chenevert, I. Anderson, R. Smail, M. Gibson, K. Doyle, S. Bunde. May 2021. Central Sands Lakes Study Technical Report to the Wisconsin Legislature: Lake Ecosystem Characterization and Response. Wisconsin Department of Natural Resources.

<u>https://widnr.widen.net/view/pdf/8u7p0l27xm/DG_CSLSAppendixB_2021.pdf?t.downlo</u> <u>ad=true</u>. WR19R007/2020WI294B

- Voter, C.B., F.J. Guerrero-Bolaño, A.W. Latzka, B.M. Maitland, and J.A. Hauxwell. 2021. Adaptable university-agency early-career fellowship program creates a win-win-win for Wisconsin's waters. Journal of Contemporary Water Research and Education 174, 139– 154. WR19R007/2020WI294B.
- Voter, C.B., S.P. Loheide II. 2021. Climatic controls on the hydrologic effects of urban low impact development practices. Environmental Research Letters 16 064021. WR12R002/2013WI3270.
- Wouters, J.J., M.I. Tejedor-Tejedor, M.A. Anderson, and D.R. Noguera. 2018.
 Performance of SiO₂, ZrO₂, TiO₂, Al₂O₃ or Fe₂O₃ coatings on Ti electrodes for arsenic (V) detection utilizing electrochemical impedance spectroscopy. Journal of The Electrochemical Society. 165 B34. <u>https://doi.org/10.1149/2.0611802jes</u>. WR15R001.
- Xie Y., H.K. Gibbs, T.J. Lark. 2021. Landsat-based Irrigation Dataset (LANID): 30-m resolution maps of irrigation distribution, frequency, and change for the US, 1997–2017. Earth System Science Data. https://doi.org/10.5194/essd-13-5689-2021. WR22R003.
- Yin, R, C. Deng, B. Lehmann, G. Sun, R.F. Lepak, J. P. Hurley, C. Zhao, G. Xu, Q. Tan, Z. Xie, and R. Hu. 2019. Magmatic-Hydrothermal Origin of Mercury in Carlin-style and Epithermal Gold Deposits in China: Evidence from Mercury Stable Isotopes. ACS Earth and Space Chemistry 3(8): 1631-1639. DOI: 10.1021/acsearthspacechem.9b00111 WR18R005/USGS G19AP00003.
- Yin, R., X. Pan, C. Deng, G. Sun, S.Y. Kwon, R.F. Lepak, and J.P. Hurley. 2020. Consistent trace element distribution and mercury isotopic signature between a shallow buried volcanic-hosted epithermal gold deposit and its weathered horizon. Environmental Pollution, 113954. WR18R005/USGS G19AP00003.
- Yin, R., Z. Guo, L. Hu, W. Liu, J.P. Hurley, R.F. Lepak, T. Lin, X. Feng and X. Li. 2018. Mercury Inputs to Chinese Marginal Seas – Impact of Industrialization and Development of China. Journal of Geophysical Research – Oceans 123:5599-5611. doi: 10.1029/2017JC013691 WR18R005.
- Zambito, J., L. Haas, M.J. Parsen. 2022. Identifying the source of groundwater contaminants in West-Central Wisconsin, U.S.A.: Geochemical and mineralogical characterization of the Cambrian sandstone aquifer. Journal of Contaminant Hydrology. WR15R004.

For more information on the WRI:

Visit the WRI website <u>wri.wisc.edu</u>

Contact Jennifer Hauxwell, associate director, University of Wisconsin Water Resources Institute

1975 Willow Drive

Madison, WI 53706

Phone (608) 262-0905, email jennifer.hauxwell@aqua.wisc.edu

Central Wisconsin Groundwater Center

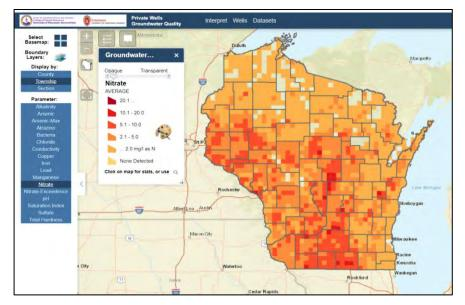
The <u>Central Wisconsin Groundwater Center</u> is an affiliate of the Center for Watershed Science and Education. It is a partnership between the College of Natural Resources at the University of Wisconsin–Stevens Point and the University of Wisconsin–Madison, Division of Extension. The Central Wisconsin Groundwater Center provides groundwater education, research, and technical assistance to the citizens and governments of Wisconsin. Assistance includes answering citizen questions, helping communities with groundwater protection, describing the extent and causes of groundwater pollution, assessing drinking water quality, and working on groundwater policy. More information can be found at <u>https://www.uwsp.edu/cnr-ap/watershed/</u>.

Well Water Testing and Outreach

In calendar year 2022, the center helped 6,669 households test their water in conjunction with the UW-Stevens Point Water and Environmental Analysis Laboratory (WEAL) along with partners in county Extension offices, county health departments, and county land conservation departments. Well water testing programs were conducted in the following counties: Adams, Ashland, Barron, Calumet, Chippewa, Crawford, Dodge, Douglas, Green, Kewaunee, Portage, Pepin, Pierce, Polk, Sauk, Sawyer, Sheboygan, St. Croix, Taylor, Vernon, and Waupaca. In-person educational programs have resumed for programs that have taken place in 2022.

Water Quality Database

The Groundwater Center maintains a database of private well testing data from the Water and Environmental Analysis Regional Laboratory at UW-Stevens Point and conducts drinking water education programs. There are currently 1,048,575 individual test results for approximately 130,208 samples throughout the state. Chemistry data include pH, conductivity, alkalinity, total hardness, nitrate-nitrogen, chloride, saturation index, coliform bacteria, an atrazine screen, various metals, and minerals, including arsenic, lead, and copper. The database primarily covers the period 1985 to the present. The database can be gueried, making it an easily



Screen capture of the Wisconsin Well Water Viewer showing average nitrate-nitrogen concentration by town-range. The viewer is accessible online and allows the public to better understand the variability of well water quality in Wisconsin. There is data on 14 different parameters.

accessible source of information for local communities and groundwater managers.

Interactive Wisconsin Well Water Quality Viewer

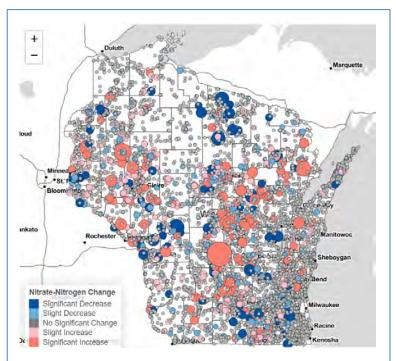
In July 2012, the Groundwater Center made publicly available an online mapping tool that allows people to search for groundwater quality information. The tool incorporates private well water data from the center's database, the Wisconsin Department of Natural Resources (DNR) Groundwater Retrieval Network and the Department of Agriculture, Trade and Consumer Protection. In 2014, data from the health departments of Eau Claire and La Crosse counties was also integrated. <u>Summary maps</u> are available for 14 different water quality parameters and can be viewed or summarized into a table at a county, town or section level detail. Updated in 2019 to include nitrate/arsenic data from DNR well testing requirements for new wells and/or well pump work, it now includes data for over 200,000 samples: with 119,458 samples from Extension efforts. It allows users to see water quality in their community and other parts of Wisconsin. In 2022, the Viewer was accessed by 7,516 people. The viewer was recently updated to include data through December 31, 2021.

Nitrate in Groundwater

In April 2023, the Center updated a dashboard that investigates nitrate trends in public water supply systems. Using data from public water systems (i.e. municipal, other-than-municipal, transient, noncommunity, and non-transient, noncommunity), the app summarizes publicly available data that can be viewed spatially or by Wisconsin Unique Well Number. The data reveal that 90.7% of wells have no trend, 5.4% have an increasing trend, and 3.8% have a decreasing trend. The app can be found online at:

https://www3.uwsp.edu/cnrap/watershed/Pages/nitrate_trends.aspx.

The Center is also investigating the impact of various cropping practices on groundwater quality in the Central Sands Region. Using a combination of lysimetry and wells, the study is collecting year-round data to better understand the timing of nitrate leaching losses from various crops. Because many leaching studies often focus only on the growing season, this data set will provide important insight into inter- and intra-annual



Nitrate trends in Wisconsin's public water supply systems are represented in this rendering. Red dots correspond to wells with increasing trends, while blue dots indicate decreasing trends. The size of the dots corresponds to the rate of change. Additional detail regarding individual wells can be found by visiting the online dashboard.

variability of leaching that is necessary to calibrate and validate nitrate leaching models. As a result of this work, an online app was developed to estimate nitrate leaching potential using a simple mass balance approach. With minimal inputs (i.e. N fertilizer, yield, soil characteristics, etc.) the user can estimate the potential leachable nitrogen. A beta version of the calculator can be found here: http://68.183.123.75/wisconsinwater/BETA_VERSION_1.2/ The Nitrate Leaching Calculator based on work by Meisinger and Randall (1991) is a simple mass balance approach to estimating nitrate leaching losses under different management scenarios.



An additional project funded by the WRI from 2020-22 looking at the use of inter-planting to reduce nitrate leaching losses below commercial potato production is currently being summarized. The work was a collaboration with Dr. Chris Kucharik and students of his lab at UW-Madison Department of Agronomy.

Central Wisconsin Baseflow Stream Monitoring

For the past decade, the Center has collected monthly baseflow measurements on Central Wisconsin streams. This is part of an effort to better understand water conditions in the Central Sands Region affected by increased pumping. Currently, staff measuring baseflow at 70 sites throughout the Central Sands Region. Measurements are supplemented by measurements collected by county land conservation department staff. These measurements have been invaluable for calibrating groundwater flow models in the region and better understanding the impact of pumping and weather variability on Central Wisconsin streams.



The Little Plover River, one of the many streams in the Central Sands region affected by increased pumping. *Photo:* by UW WRI

PFAS in Private Wells

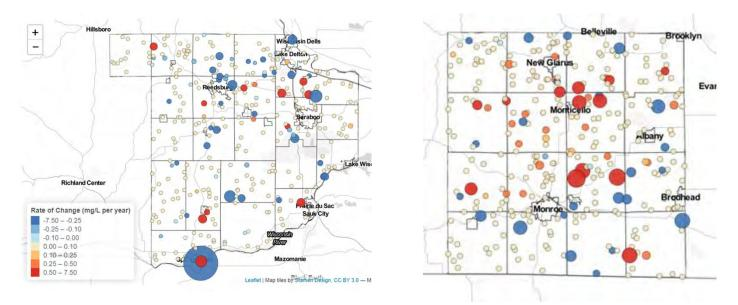
The Center partnered with the DNR and Wisconsin State Laboratory of Hygiene on a statewide testing project of private wells for Per- and polyfluoroalkyl substances. Center staff spent the summer/fall of 2022 collecting samples from 450 private wells selected by the DNR. WEAL performed analysis for inorganics as well as pesticides, artificial

sweeteners, and personal care products. The data was written up for publication by DNR staff and is currently in review. The data will be useful for providing insight into factors that can be useful for predicting PFAS occurrence.

Five-Year County Well Water Quality Inventories

Starting in 2019, the Center began multi-year projects with Chippewa, Green, and Sauk counties to organize <u>citizen-based groundwater monitoring networks</u> in each county. Dodge County was added in 2020. Wells are tested annually for the following parameters: nitrate, chloride, alkalinity, pH, hardness, and conductivity. The goal is to test the same wells for five years in a row for the purposes of understanding trends in rural groundwater quality over time. By testing the same wells annually, Center staff are better able to assess where/why groundwater quality changes and what characteristics and/factors can be used to predict changes in well water quality over time.

The following maps of Sauk County (left) and Green County (right) show wells with nitrate trends based on initial four years of data. Blue dots represent wells with decreasing trends, while red dots represent those with decreasing trends. The size of the dot corresponds to the rate of change. More detail can be found by visiting the dashboards that have been created for these projects.



<u>Policy</u>

The center continues to play pivotal roles in a number of state groundwater issues. Working with partners in the private and public sectors on groundwater quantity policy and law has been a continuing priority. Center staff routinely present information on the science of groundwater quality and groundwater pumping and associated impacts to local and state government officials. In the past few years, staff recently participated in the Wisconsin DNR Central Sands Lake Study and the NR151 Nitrate Technical Advisory Committee.

Recent Publications and Reports (Past Five Years)

- Masarik, K., McNelly, J., Johnson, A., & Lefebvre, L. (2023). Portage County Well Water Quality - 2012. Center for Watershed Science and Education, University of Wisconsin -Stevens Point & University of Wisconsin - Extension.
- Nitka, A.L., DeVita, W., McGinley, P.M. 2019. Evaluating a Chemical Source-Tracing Suite for Septic System Nitrate in Household Wells. Water Research 148(1):438-445 <u>http://dx.doi.org/10.1016/j.watres.2018.10.019</u>
- Nitka, A.L. and P.M. McGinley. 2017. Investigating the impact of nitrate contamination on uranium and other elements of emerging concern in Wisconsin groundwater. Report to the Water Resources Research Institute in partial fulfillment of UWS Project WR16R002.
- Luczaj, J., and K. Masarik. 2015. Groundwater quantity and quality issues in a water-rich region: Examples from Wisconsin, USA. *Resources* 2015 4:323-357. *doi*: <u>10.3390/resources4020323.</u>
- Masarik, K., M. Mechenich, A. Nitka and G. Kraft. 2018. Portage County Well Water Quality – 2017. Report in partial fulfillment of Portage County Project.
- Masarik, K.C. 2016. Design of a field-scale approach for evaluating nitrogen management practices impacts to groundwater. Report in partial fulfillment of DNR Project #15_BMP_01.

For more information on the Central Wisconsin Groundwater Center: Contact: Kevin Masarik and Abby Johnson College of Natural Resources, UW-Stevens Point Stevens Point, WI 54481 Phone (715) 346-4276, email <u>gndwater@uwsp.edu</u>

University of Wisconsin-Madison Division of Extension: Natural **Resources Institute's (NRI) Land** and Water Programs

The Division of Extension Natural Resources Institute's (NRI) Land and Water Programs include state and local specialists addressing water resources, land and water conservation, forestry, conservation professional training, citizen engagement, and volunteer monitoring. NRI also coordinates a number of regional and national programs addressing water resources and water-education initiatives related to groundwater.

NRI Regional Water Programs and Conservation Professional Development

NRI coordinates the <u>North Central Region Water Network (NCRWN)</u>, a 12-state collaboration among Land Grant universities, including partnerships with state and federal agencies across the Upper Midwest region. Through this network, Extension researchers and educators share programs and coordinate on an array of water resource issues, including groundwater quantity and quality. Currently, multi-state teams are active around soil health, watershed leadership, harmful algal blooms, drought, climate, and green infrastructure.

NRI also coordinates the <u>Conservation Professional Training Program</u>, which develops and hosts multi-state professional development for conservation professionals. Wisconsin programs have included issues of conservation lands management such as manure management and fractured bedrock geology, including:

- Classroom and field training for local elected officials (town, county) both on the basic geology of local resources and localized research on groundwater quality and land use impacts in both the northeast and southwest regions of the state.
- Training public- and private-sector professionals to help farmers more effectively manage manure and commercial nitrogen fertilizers that can negatively impact groundwater.
- Training for manure applicators on manure application in karst areas.
- Providing conservation planning training and farmer training that includes karst issues.
- Offering projects that help water resource managers understand farmer awareness
 of, and capacity to adopt, conservation practices that are most likely to fit into
 farm management systems.

NRI Water Outreach and Education

The <u>Water Action Volunteers</u> stream monitoring program educates both children and adults about stream ecology and stream health. Volunteers continue to monitor more than 500 stream sites statewide for a variety of parameters, including stream flow, which is directly affected by groundwater. Volunteer-collected data helps to characterize water quality and quantity across the state and to identify streams where impairments may exist. This program engages volunteer monitors in partnership with schools, nature centers, and many others to provide educational experiences and important data regarding streams and hydrological systems.

The Wisconsin Master Naturalist program, active since 2012, follows a train-the-trainer approach to engage Wisconsin citizens in resource management. The course curriculum covers a variety of natural resources issues specific to Wisconsin, including groundwater guality and use. Certified volunteers are expected to provide 40 hours of natural-resource-related service annually to Wisconsin host organizations, such as nature centers, state parks, or museums. Areas of service include education/interpretation, stewardship, and citizen science. The Wisconsin Master Naturalist Program has resulted in over 227,000 volunteer hours providing nearly \$6.8 million dollars in value to the state since the program began. Sixty host organizations have partnered with the program by having 187 individuals trained as instructors who have trained 1,395



Northland College Professor Tom Fitz teaching Master Naturalist volunteers about artesian wells found in northern Wisconsin.



Master Naturalist volunteer providing water quality monitoring on a stream in Rock County.

volunteers statewide. There is a presence of Master Naturalists in all of **Wisconsin's 72 counties. The course provides a broad overview of Wisconsin's natural resources and the** processes that affect them. This program continues to grow in cooperation with partners across Wisconsin.

Regional Natural Resource Education Program

Extension's Natural Resources Institute cooperates on community-focused educational programs with other state agencies involved with water resources and natural resource issues. The <u>Regional Natural Resources Education Program</u> uses locally based natural resource educators to develop and conduct programs that reach local and statewide audiences by accessing state-level support for educational material development and program evaluation. The educational programs address a broad range of groundwater-related topics, including drinking water, threats to groundwater quality, impacts of land-use changes, and land management decisions on groundwater quantity, information about localized groundwater problems such as karst geology, water conservation, and efficiency, along with a variety of other issues associated with nutrients in surface water and groundwater. Educators have actively engaged with and facilitated the development and growth of farmer-led groups that learn about and implement conservation practices designed to address a host of water quality issues.

For more information on NRI/Land & Water programs related to groundwater: Contact Chad Cook, NRI associate director of outreach 445 Henry Mall, Room 202 Madison, WI 53706 Phone (920) 232-1990, email <u>chad.cook@wisc.edu</u>

University of Wisconsin Nutrient and Pest Management (NPM) Program

Mission Statement

The University of Wisconsin's Nutrient and Pest Management (NPM) Program works with farmers, researchers, agricultural professionals, and citizens to provide research-based agricultural nutrient and pest management education on crop production practices that protect water quality, farm profitability, and resilient landscapes.

In 2022, the NPM Program completed its first strategic planning process. Briefly, the program worked with stakeholders to develop priority areas of work, conduct a SWOT (strengths, weaknesses, opportunities, threats) analysis, and map future direction. The areas of focus include nutrient management, pest management, and resilient agriculture. View the executive summary and/or the entire completed strategic plan here.

The NPM program staff collectively educated 17,000 people, at 225 events, giving 189 unique (original, first-time) presentations in 2022. In addition, they provided 16,000 individual consultations via email, phone, and in-person contacts. Nutrient management educational products developed in 2022 include 15 videos, seven print publications, and 122 (print) 38 (electronic) nutrient management training manuals and 49 additional flyers


and factsheets were developed. 67 short videos were made and used for an online nutrient management training program.

NPM Program outreach products are available for viewing and downloading at: https://ipcm.wisc.edu/

Nutrient Management

The NPM Program is part of a team that develops, distributes, evaluates, and implements nutrient management education programs. Partners include University of Wisconsin-Madison College of Agriculture and Life Sciences (UW-CALS) faculty/staff; county-based UW-Extension staff; land and water conservation departments; Wisconsin technical colleges; the Wisconsin Department of Agriculture, Trade and Consumer Protection (DATCP); and the U.S. Department of Agriculture-Natural Resources Conservation Service, along with private-sector agri-businesses and Wisconsin farm producers. Activities include:

Nutrient Management Farmer Education Curriculum (NMFEC) development and implementation. The NMFEC is an essential tool used throughout the state to teach farmers about crop nutrient management practices that improve profitability and reduce adverse impacts of nitrogen and phosphorus pollution. The NPM Program staff maintain, update, produce, distribute, and implement the NMFEC. The curriculum combines classroom instruction, individual consultation, and on-farm field trials to deliver education on the preparation and understanding of farmer-written nutrient management plans. The curriculum is delivered statewide through collaborations with partners identified in the previous paragraph. Participation in a NMFEC project is the only mechanism for Wisconsin farmers to become certified to prepare their own nutrient management plans.



- Release of a new platform and updated content for the NMFE Curriculum. An online, video-based instruction version was developed in 2021 and released in early 2022. The new NMFE allows for self-paced learning by users. The new curriculum is available at: https://nmfe.webhosting.cals.wisc.edu. (Please allow a few minutes for the initial download.) Content of the digital curriculum is displayed in a modular format. Each module deals with a specific component of a nutrient management plan and features multiple, short, instructive videos along with linked resources. This project was in response to challenges with the traditional delivery of the NMFE curriculum, including COVID-19 restrictions, as well as staff and budget reductions. So far, the website has been viewed 460+ times. This digital remote delivery method will: i) Eliminate or greatly reduce the need for physically close instructor-student contact, ii) Allow for self-paced, self-instruction, and iii) Increase the number of Wisconsin farms possessing and implementing NM plans. Support for this project is provided by DATCP and the UW-Madison Dairy Innovation Hub.
- SnapPlus nutrient management planning software assistance and refinement in conjunction with the SnapPlus team (UW-Madison Soil Science). NPM staff assist in developing educational online videos (15), updating the SnapPlus online help system, refining output reports to meet the needs of end users and the creation of a SnapPlus training manual with more than 150 copies requested and delivered in fall of 2022. In addition to creating SnapPlus educational products, NPM staff actively train farmers, agronomists, and others to use SnapPlus. In 2022, NPM staff members continue to assist the SnapPlus team in the development of a new SnapPlus user interface as well as quality control reviews of the software program.
- Educational support to Wisconsin watershed projects. Activities include coordination and delivery of individual nutrient management plans, on-farm demonstrations (nutrient crediting, nitrogen rates for corn, soil health, cover crops, soil erosion control, etc.). Support activities include planning, advice, coordination, grant preparation, and reporting. In addition, NPM staff serve on the selection committee for DATCP-sponsored farmer-led watershed projects. NPM Program staff serve as key members of watershed projects (producer-led, federal NRCS, and other) in 26 watershed projects and seven demonstration farm networks.
- On-farm demonstrations, field plot research and subsequent educational programs on various topics including, adaptive nitrogen management for corn, cover crops, conservation tillage, manure applications, etc.

<u>Pest Management</u>

NPM, in conjunction with numerous partners including UW -CALS faculty, county-based UW-Extension, the UW Integrated Pest Management (IPM) Program, and others, delivers timely educational programming on topics associated with pest management. Activities include:

Waterhemp weed control project involves statewide field trails evaluating control techniques for herbicide-resistant waterhemp. Waterhemp is a very aggressive weed

that is wreaking havoc across the nation's cropland fields. In 2022, NPM conducted onfarm research waterhemp trials in Dane, Grant, Chippewa, and Waupaca counties.

- Soil conservation and weed management. NPM working with the UW-Madison Department of Agronomy conducted on-farm research aimed at managing weeds while improving soil conservation. These trials look at using cover crops, no-till, residual herbicides, and system-based programs for the management of waterhemp and other troublesome weeds in Wisconsin.
- Strategies for avoiding herbicide resistance in weeds. The NPM program delivers educational outreach materials and trainings to Wisconsin producers and agribusinesses on strategies for avoiding the development of herbicide resistance in weeds. Strategies include awareness and diversification of herbicide modes of action used on a given farm/field, equipment sanitation to avoid transport of weed seeds, and identification of weed species likely to be resistant to popular herbicides.
- White mold and waterhemp management using winter rye. NPM conducted on-farm research aimed at managing white mold and waterhemp in soybean while improving soil conservation. These trials looked at using winter rye vs. conventional approaches to managing white mold on farms in Wisconsin.
- On-farm roller crimper studies. Three on-farm studies were conducted to investigate the on-farm utility of using the rye/roller-crimper system for white mold and waterhemp management while reducing pesticide inputs. Locations included Lafayette and Chippewa counties.

Cropping Systems

- Cover crops research, education, and outreach. NPM partnered with county Extension educators, USDA-NRCS, County Land Conservation Departments, non-governmental organizations, and UW-CALS specialists to deliver cover crop education programs in person and virtually across the state and Midwest. Activities included on-farm field days, on-farm research and demonstration, development of educational videos, fact sheets, publications, and training farmers and agronomists. NPM outreach specialists provided active leadership in the Wisconsin Cover Crops Conference and Cover Crops Research and Outreach Project (CCROP). Cover crop demonstration and research plots were continued at Peninsular, Lancaster, and Arlington agriculture research stations.
- Soil Health Programming: Nearly 100 soil health presentations were given in-person and virtually to approximately 5,800 farmers, lake and watershed groups, tribal communities, and youth throughout the state, region, and nation in 2022. NPM staff worked closely with community and farmer-led watershed groups to develop demonstration/research projects and field days to highlight the impact of agricultural practices on soil health and water quality. Additionally, NPM staff assisted the Wisconsin Natural Resources Conservation Service in delivering soil health education to new and existing agency staff, attendees at Farm Technology Days, and high school agriculture educators Six staff from NPM were involved. Badger Crop Connect. NPM

staff were part of a team of educators within the Crops and Soils Program of the Division of Extension that organized and delivered a new series of webinars containing timely Wisconsin crop management information from March through October 2022. These webinars were a successful alternative to in-person fields days. Three NPM staff delivered four unique presentations at four different sessions.

- Healthy Grown / Healthy Farms. NPM working cooperatively with the Wisconsin Potato and Vegetable Growers Association (WPVGA) has developed a national model of sustainable production systems, exemplifying integrated pest management. In addition, the program includes a nationally recognized ecosystem restoration effort. In 2022, 10growers were certified and over 12,800 acres of fresh market potatoes (about 40% of Wisconsin's fresh market acres) were verified as "Healthy Grown." NPM has worked with the WPVGA to expand "Healthy Grown" to carrots and onions.
- Water quality and conservation expansion programs. NPM staff have worked to expand water quality programs with state potato and vegetable growers. The inclusion of water modules into Healthy Grown was developed and the team is now looking at developing on-farm networks for water quality programs. NPM staff provide outreach coordination for the USDA-SCRI Potato Soil Health Project, work with the Central Wis. Farmer Cooperative Producer-Led Watershed, lead for the Central Wisconsin Water Quality Working Group, and continued work as a liaison with the Water Task Force.
- First Nation sustainable food production and food sovereignty initiatives. Through programming efforts of the College of Menominee Nation, Menominee Indian Tribe, the Stockbridge-Munsee Community, and Wisconsin Farm Bureau, NPM's Dr. Jamie Patton provided educational outreach on culturally relevant, sustainable food production practices to indigenous communities in the Great Lakes Region, as well as northeast Wisconsin non-native agricultural producers. Additionally, NPM supported youth STEM education by providing multiple presentations on environmental topics to the College of Menominee Nation-Sustainable Development Institute's Summer Sustainability Leadership Cohort, a program for Menominee High School youth.
- UWEX Agricultural Institute Climate Change Team. The NPM Program is part of a leadership group guiding the UWEX-Agriculture Institute Climate Change Education Team. The team's mission is to provide professional development and educational resources to enhance the ability of Extension agricultural educators to address current and expected challenges associated with climate change. In 2021, three professional development webinars were held, attended by 60 educators and specialists from three UWEX Institutes.

Outreach and Communication

Mobile applications. The NPM Program creates mobile applications (apps) for hand-held devices (Apple and Android). Maintenance and updating of the NPM Program's apps occurred in 2022. Currently available mobile apps include: Tarspotter, Sporebuster, Manure Tracker, Sporecaster, Nitrogen (N) Price Calculator, Corn N Rate Calculator, Potato Virus Predictor, Integrated Pest Management Toolkit, Corn Crop Calculator, Manure and Legume Nutrient Credit Calculator, and BeanCam (<u>https://ipcm.wisc.edu/apps</u>). Collectively, these apps have been downloaded by more than 180,000 users from across the world. All apps are created in collaboration with UW-Madison faculty and are promoting agricultural best management practices.

- YouTube videos. The NPM Program produced 35 new videos on a range of crop management topics in 2022. Over 370 YouTube educational videos featuring UWCALS specialists have been prepared and released by the NPM Program over the past 10 years. A complete listing can be found at https://www.youtube.com/user/uwipm. A conservative estimate of the number of views is greater than 1,200 worldwide per day with over 2.5 million total views as of November 2022.
- Wisconsin Crop Manager newsletter and IPCM website. The NPM and IPM Program website delivers the popular Wisconsin Crop Manager newsletter featuring contributions from faculty and staff across UW-CALS departments. Wisconsin Crop Manager is produced weekly during the growing season with semi-monthly and monthly releases during the winter months. The weekly e-mail distribution list contains 1,250 recipients in 2022. Available online at: <u>https://ipcm.wisc.edu/wcm.</u>
- NPM publications. The NPM Program has a long history of collaborating with UW-CALS faculty specialists to create timely, pertinent, high-quality publications promoting the adoption of agricultural management practices to improve water quality and farm profitability. In 2022, 50 new publications were produced. Formats range from simple pocket-sized cards to extensive manuals and workbooks. NPM staff roles include author, editor, and designer. A listing of NPM's print publications can be found at https://ipcm.wisc.edu/downloads.
- NPM Resource Highlights. An online, digital newsletter is sent monthly to the UWEX Agricultural Institute (AI) listserv. Its purpose is to inform AI affiliates of new and existing NPM Program resources that are seasonally pertinent. Publications, videos, mobile applications, etc. are featured. The original intent was to inform new county educators of NPM Program educational products; however, feedback from UW/UWEX faculty and staff indicate that they, also, find the information useful in their local programming efforts.
- The NPM Program won a Certificate of Excellence Award in 2022 from the American Society of Agronomy (ASA) Extension Education Materials Competition. The NPM Program has won a total of 25 awards from ASA in 10 years! The year 2022 award was for the Nutrient Management Farmer Education Online Modules (digital decision aids).

For more information on the NPM program: Visit the website <u>https://ipcm.wisc.edu/</u> Contact Damon Smith, Wisconsin NPM Program 445 Henry Mall, Room 318 Madison, WI 53706 Email: <u>damon.smith@wisc.edu</u>

Wisconsin State Laboratory of Hygiene (WSLH)

At the Wisconsin State Laboratory of Hygiene (WSLH), a great deal of effort is focused on identifying and monitoring chemical and microbial contaminants in groundwater through testing, emergency response, education and outreach, and specialized research. The activities related to groundwater span several departments at WSLH. The mission of the WSLH is to protect the health of drinking-water consumers by providing analytical expertise, research, and educational services to the scientific and regulatory communities and the public.

The chemical and microbial groundwater contaminants routinely tested include all contaminants regulated by the federal Safe Drinking Water Act, as well as many emerging contaminants that appear on the U.S. Environmental Protection Agency (EPA) Contaminant Candidate List. Examples include: fecal indicators (total coliform, *E. coli*, coliphage, *Bacteroides* spp., *Rhodococcus coprophilus*, sorbitol-fermenting Bifidobacteria), *E. coli* O157:H7, toxigenic *E. coli*, Salmonella, waterborne viruses (norovirus), human adenovirus, parasites (Cryptosporidium, Giardia, and microsporidia), radioactivity, inorganic compounds (mercury, nitrate, arsenic), and organic compounds (atrazine, PCBs, PBDEs). PFAS contamination has garnered significant attention and significant resources are being directed toward testing and outreach to support the many PFAS related efforts. The water microbiology section of the WSLH currently has molecular capabilities to analyze for human adenovirus and distinguish between bovine and human *Bacteroides* **spp. as part of the laboratory's toolbox approach to microbial sou**rce tracking in groundwater.

In addition to routine testing of fecal indicators and emerging contaminants, the WSLH now **employs a "toolbox" of microbial and chemical source**-tracking assays. Microbial and chemical source tracking is used to determine sources of fecal contamination in water, whether from human or animal sources, using multiple microbial and chemical agents. The data are then used for making management decisions regarding control of fecal pollution of groundwater.

Another important focus of the WSLH is emergency response to incidents involving groundwater. For example, WSLH works with the Department of Health Services (DHS) and the Department of Natural Resources (DNR) to investigate outbreaks of illnesses of unknown (possibly food or water) origin. Staff provides background information on the outbreaks for local public health officials and the general public. WSLH also responds to spills and incidents and supports state agencies in remediation and emergency cleanup activities.

WSLH also provides educational and outreach activities related to groundwater and drinking water including (1) instructional consultations for well owners and well drillers, (2) assistance and consultation for municipal water supply operators, and (3) tours for a variety of international, educational, regulatory, and governmental groups. Staff members present papers at a variety of conferences and symposia and publish research findings in professional journals.

Summary of Groundwater-Related Work at WSLH

Organic Chemistry Section

- The WSLH has developed and validated methods for measurement of PFAS chemicals in various matrices, including groundwater and drinking water. Significant coordination with state and federal partners occurs to ensure appropriate certifications are in place, which PFAS compounds to focus on, and matrix specific challenges such as limits of detection. As with many labs, capacity challenges exist so better and quicker ways to measure PFAS are continually being pursued. The WSLH is happy to partner with others and share information as appropriate to collectively advance understanding about these issues. State and federal efforts are ongoing to support drinking water and groundwater testing for PFAS compounds.
- Interpretation of data analyzed for petroleum compounds is performed to aid in fingerprinting possible sources of contamination.
- Analysis of pharmaceuticals, personal care products, and antibiotics as tools to indicate pollution from humans and animals. This analysis in conjunction with the Microbial Source Tracking **"Toolbox" is used to support various activities toward** groundwater protection and management.

Chemical Emergency Response Section

• The WSLH serves as the only public health emergency preparedness-supported chemical response laboratory in Wisconsin. The lab has extensive capabilities for testing human exposures to priority chemical agents, provides sampling materials, and guidance for first responders, including hazardous material, drinking water, and natural resource entities, and performs any needed testing of environmental samples related to chemical incidents. One facet of this support has been the development of an emergency response drinking water collection kit, tailored to allow appropriate collection for assessing a wide range of chemical and microbiological contaminants in drinking water. These kits have been provided to all drinking water utilities serving more than 3,000 people, as well as to public health and other appropriate agencies. The emergency kit continues to be deployed to assist in characterizing a possible contamination and the system worked as designed.

Water Microbiology Section

- 2021 and 2022 continues to see the WSLH performing significant work with SARS-CoV2 (Covid) in wastewater. Covid in wastewater has garnered significant attention and continues to be relevant and add value. This work was and continues to be a joint effort between the water microbiology and environmental toxicology sections. Covid in wastewater has been a useful tool to understand levels of the virus on a community level, thus indicating overall levels or trends of the virus on a broader scale.
- Source assessment requirement under the Revised Total Coliform Rule WSLH continues to implement a scientifically based well assessment for wells testing positive for coliforms. This project is to develop and test a suite of microbial organisms that can determine the source of contamination by collecting a large volume sample using a hollow fiber ultra-filtration system.
- WSLH is researching changes to the fecal source tracking toolbox by implementing species-specific PCR assays for human, bovine, swine, and poultry Bifidobacteria;

improving the PCR primer sets for human and bovine Bacteroides spp.; and determining the feasibility of using pepper mild mottle virus to determine human contamination in groundwater. The research includes collecting fecal samples from animals throughout the state to determine sensitivity and cross reactivity for microbial sources of contamination.

- As a part of a larger laboratory-wide preparedness program, WSLH is prepared to offer appropriate microbial water quality testing when needed. WSLH is a member of the Environmental Response Laboratory Network and the Water Laboratory Alliance for both chemical and biological response. This involves participation in nationwide preparedness drills coordinated by the Centers for Disease Control and Prevention in conjunction with the U.S. EPA.
- The WSLH Flow Cytometry Unit coordinates and distributes samples for the only Cryptosporidium Proficiency Testing Program available in the United States. This WSLH program supports environmental laboratories testing water samples for the presence of this parasitic protozoan under the Long Term 2 Enhanced Surface Water Treatment Rule. The program is designed to provide water-testing laboratories and accreditation agencies with a means of assessing a laboratory's performance of U.S. EPA Method 1622/1623. The program is accredited under ISO 17043 "general requirements for proficiency testing" and distributes samples twice annually. The program operates with support from the WSLH Water Microbiology Department, which evaluates the robustness of the parasites' suspensions prior to and following distribution to participant laboratories.
- The Water Microbiology Section of the WSLH Environmental Health Division has developed a suite of testing and sampling methods called Large Volume Sampling that is designed to detect organisms that can be present in low concentrations.

Inorganic Chemistry Section

- Instrumentation is in place to measure isotopic ratios of certain metals (i.e. lead) to identify the source of the particular metal, be it the soil, paint, piping, etc. Each case is different, but it is possible to employ this technology to better elucidate the source of a metal in drinking water or other matrices. Lead and mercury are good candidates for testing in these regards.
- A variety of nutrients are routinely measured in drinking water, surface water, and groundwater. People with health concerns regarding their drinking water, such as nitrates, can submit samples for evaluation. Results are sent to the clients and the DNR for their database. The DHS has worked with WSLH at the county level to provide drinking water kits to families with newborns to monitor for nitrates in well water.
- Most types of metals are also measured. Those of health concern and public interest, such as arsenic and hexavalent chromium, are important in monitoring because they have been associated with specific geological formations and conditions in northeastern Wisconsin.
- Ancillary inorganic tests are routinely performed to measure chloride, sulfate, pH, alkalinity, and conductivity—properties that are important in controlling the chemical conditions for groundwater systems.
- As with other sections of the WSLH, the Inorganic Section responds to both spills that would affect surface water and groundwater. The lab has worked extensively with both DNR and DHS to identify contaminants in well water that may have had surficial origins. The WSLH has multi-collector ICPMS instrumentation that can be used to measure isotopic fingerprints of metals to source-track their origin.

- The inorganic section has a dedicated trace-level clean lab that routinely measures metals or elements in water at the parts per trillion (ppt) ranges for unique applied low-level research questions and monitoring.
- The WSLH works with and receives samples from the U.S. Geological Survey, researchers at UW campuses, and the Wisconsin Geological and Natural History Survey on specialized groundwater projects. The lab also routinely measures samples from drinking water utilities that rely on groundwater.

For more information on the WSLH: Visit the website <u>http://www.slh.wisc.edu/</u> Contact: Steve Strebel, interim associate director for non-clinical testing, Wisconsin State Laboratory of Hygiene 2601 Agriculture Drive Madison, WI 53718 Phone (608) 224-6216, email <u>steve.strebel@slh.wisc.edu</u>