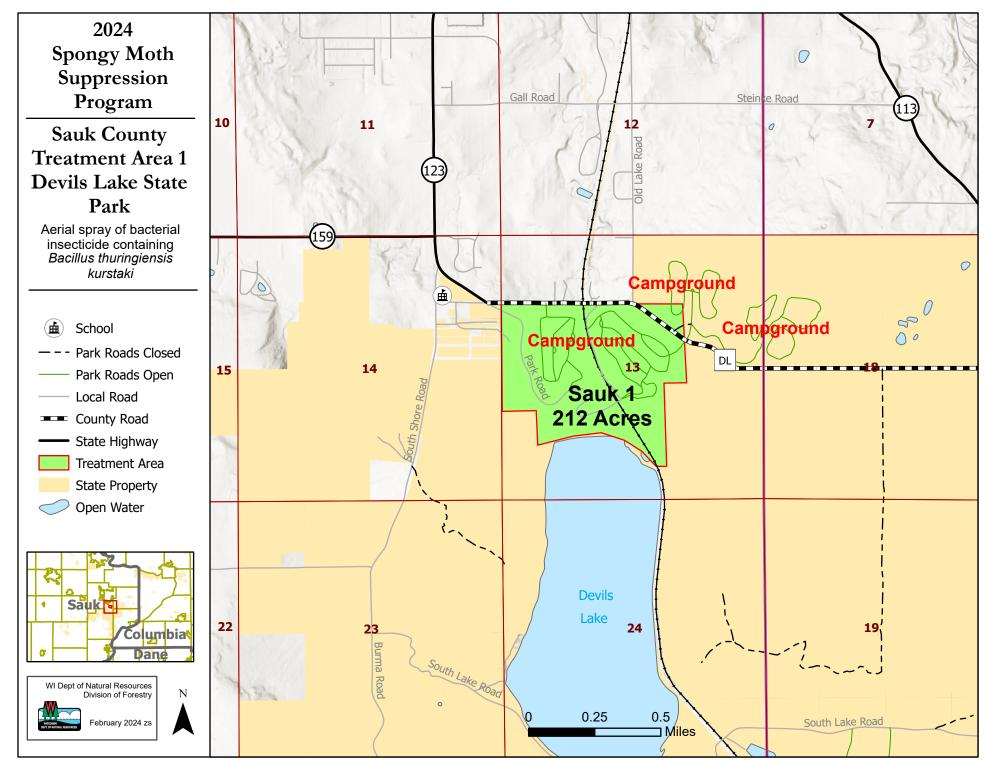
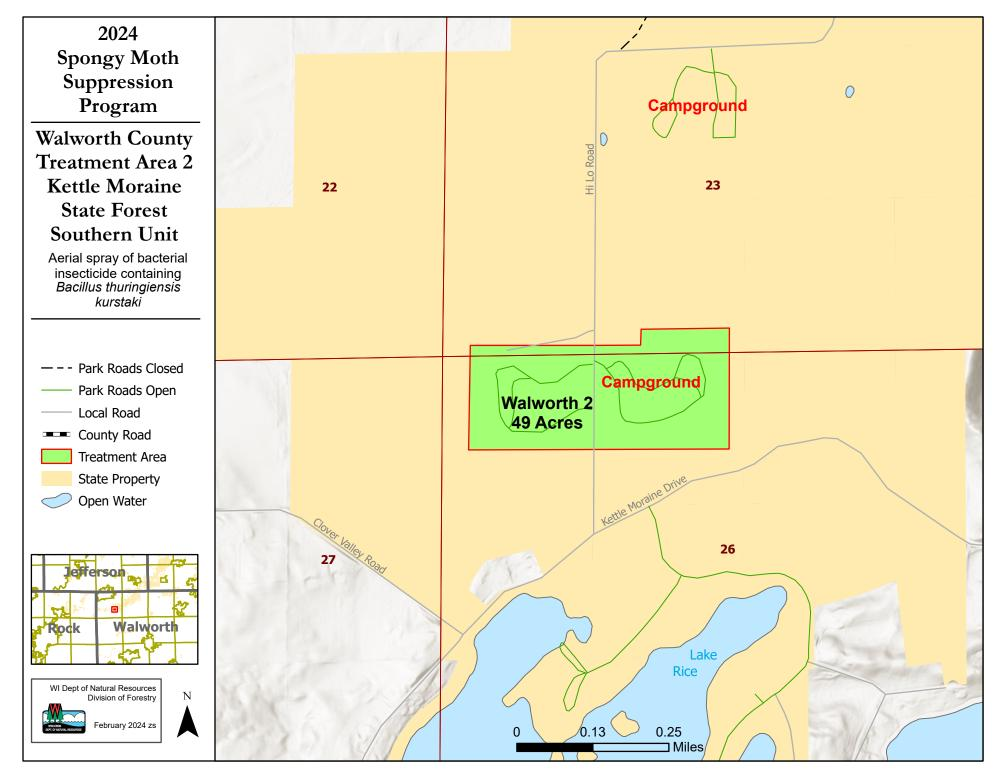


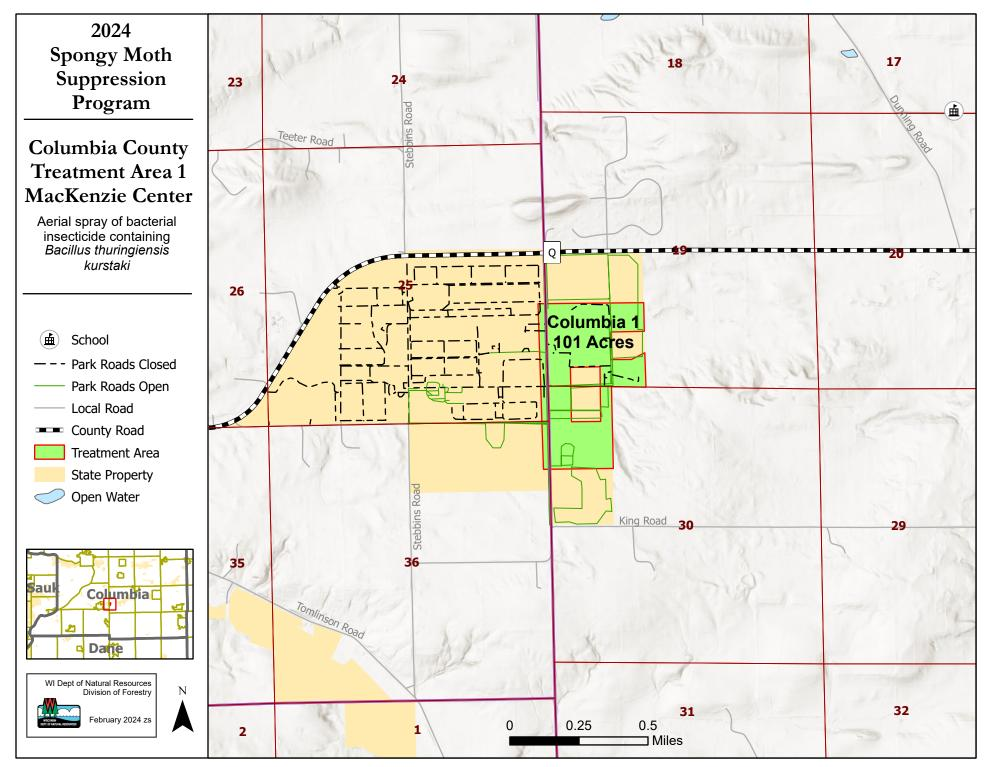
DISCLAIMER: The data shown on this map have been obtained from various sources, and are of varying age, reliability, and resolution. This map is not an authoritative source of information about legal land ownership or public access. More detailed delineations will be produced at the department's discretion as improved information becomes available. Source of Imagery: Wisconsin Regional Orthophoto Consortium (WROC) 2010, 18" resolution.



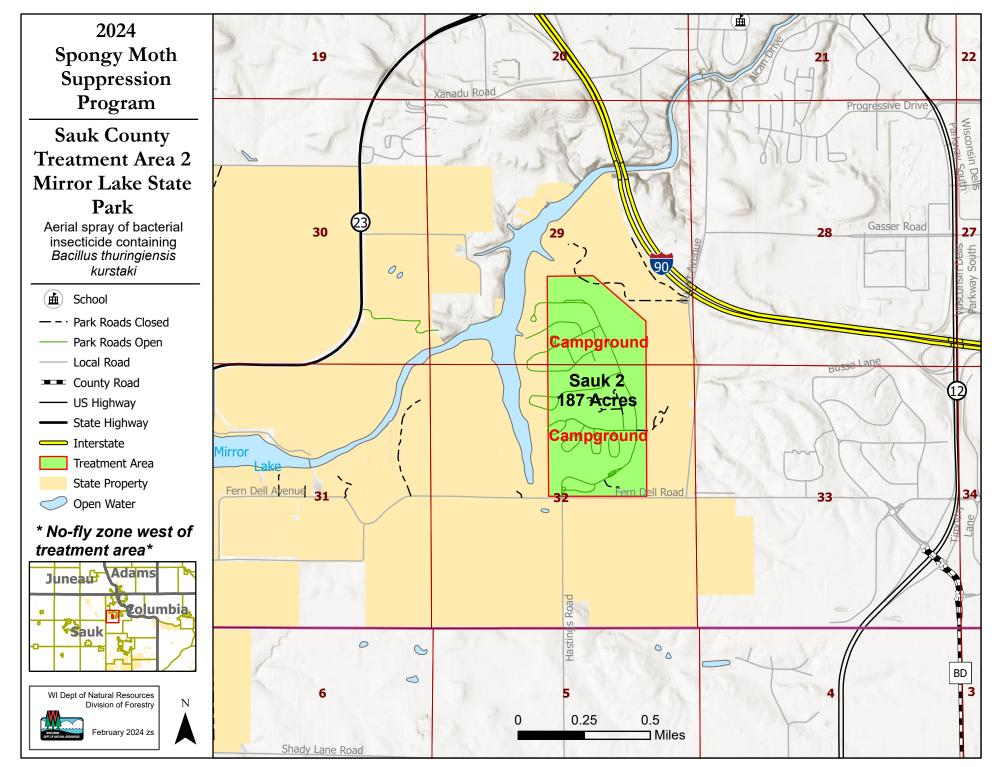
DISCLAIMER: The data shown on this map have been obtained from various sources, and are of varying age, reliability, and resolution. This map is not an authoritative source of information about legal land ownership or public access. More detailed delineations will be produced at the department's discretion as improved information becomes available. Source of Imagery: Wisconsin Regional Orthophoto Consortium (WROC) 2010, 18" resolution.



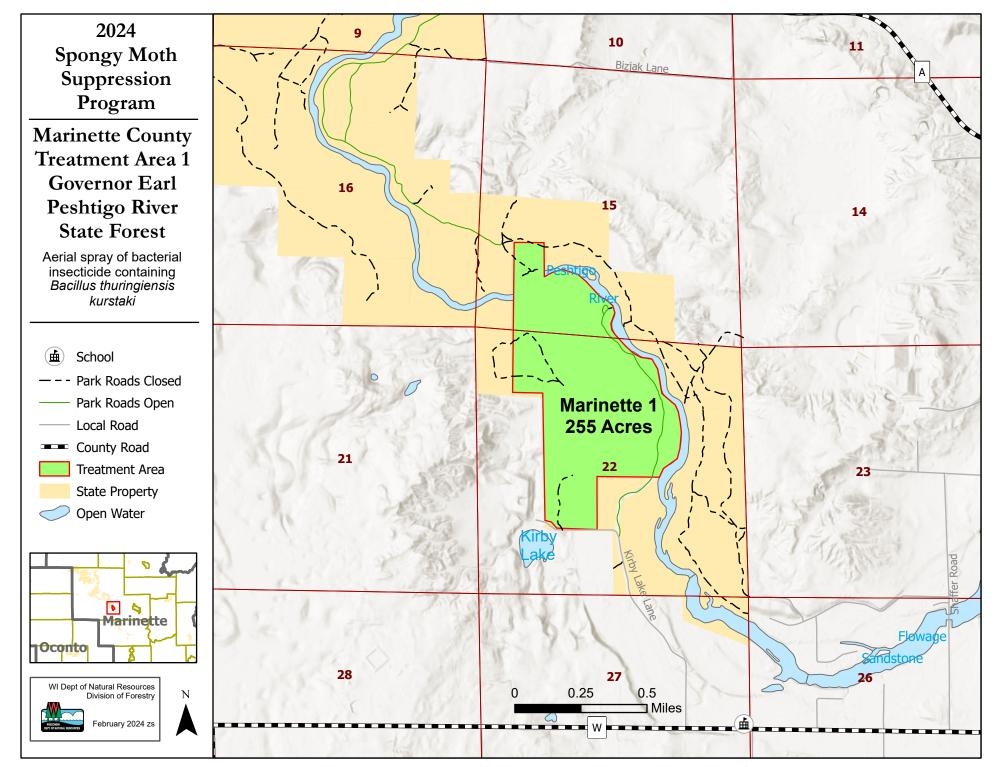
DISCLAIMER: The data shown on this map have been obtained from various sources, and are of varying age, reliability, and resolution. This map is not an authoritative source of information about legal land ownership or public access. More detailed delineations will be produced at the department's discretion as improved information becomes available. Source of Imagery: Wisconsin Regional Orthophoto Consortium (WROC) 2010, 18" resolution.



DISCLAIMER: The data shown on this map have been obtained from various sources, and are of varying age, reliability, and resolution. This map is not an authoritative source of information about legal land ownership or public access. More detailed delineations will be produced at the department's discretion as improved information becomes available. Source of Imagery: Wisconsin Regional Orthophoto Consortium (WROC) 2010, 18" resolution.



DISCLAIMER: The data shown on this map have been obtained from various sources, and are of varying age, reliability, and resolution. This map is not an authoritative source of information about legal land ownership or public access. More detailed delineations will be produced at the department's discretion as improved information becomes available. Source of Imagery: Wisconsin Regional Orthophoto Consortium (WROC) 2010, 18" resolution.



DISCLAIMER: The data shown on this map have been obtained from various sources, and are of varying age, reliability, and resolution. This map is not an authoritative source of information about legal land ownership or public access. More detailed delineations will be produced at the department's discretion as improved information becomes available. Source of Imagery: Wisconsin Regional Orthophoto Consortium (WROC) 2010, 18" resolution.