#2 Tigerton - 8.5 new OHM-only miles Embarass River Park

State of Wisconsin Department of Natural Resources <u>dnr.wi.gov</u>

Motorized Recreation Off-Highway Motorcycle Grant Application

DNR Use Only

Form 8700-159M (R 3/20)

Category

Page 1 of 3

Number

Due Date: July 1

Notice: Completion of this form is required under Wisconsin Statute 23.335. Failure to complete this form will result in denial of financial assistance. Personally identifiable information found on this form is not intended to be used for any other purpose. The Department of Natural Resources (DNR) may provide this information to requesters as required by Wisconsin's Open Records iaw {ss. 19.31 – 19.39, Wis. Stats.}.

Instructions:	Submit one copy of all forms and attachments. See Page 2 for	
necessary atta	chments. Send applications to your <u>Community Services Specialis</u>	

26 N

Section 1: Applicant Info	rmation									
				Check Recipient: Individual other than authorized individual to act						
Embarrass River OHV Park			c	on behalf of the applicant. Select if the same as applicant.						
Individual Authorized to Act on Behalf of Applicant per Resolution Elizabeth Reilly				Check Recipient Name (Name to Appear on Check)						
				Village of Tigerton						
			η	Title						
Park Manager										
Address			A	Address						
221 Birch St.			2	21 Birch	h St					
City	State	e ZIP Coo	le C	City			State	ZIP Code		
Tigerton	W	544	186	Figerton			WI	54486		
Telephone Number	Ema	il Address								
(715) 881-1135	tige	rtonatypa	rk@front	ontiernet.net						
Section 2: Project Inform Project Title	and the second	the second se								
OHM Development Part	II									
County	Township Ra	nge () E	Section	1/4 1/4	1/4	GPS Coordinates: Lat. 44,74				

Shawano

Project Description Summary

Signature of Authorized Official

The Embarrass River Campground and OHV Park would like to expand the number of miles of trails available to Off-Highway Motorcycles (OHM's).

10

SW

SW

Date Prepared

Long. -89.04

OW

12

Development	Trail Rehab.	Total Estimated Cost
\$11,679.45		\$11,679.45
Applicant Certification		
Printed Name of Authorized Official		Official's Title
Elizabeth Reilly		Park Manager
As the applicant's authorized official,	I certify that, to the best of	f my knowledge, the information in this application is true and correct.
Walts C. R.	il	6/24/2020

Motorized Recreation Off-Highway Motorcycle

Grant Application Form 8700-159M (R 3/20)

Page 3 of 3

Appendix B – Required for	r Trail Re	habilitat	ion ol	: De	velopn	ient				
🗌 Trail Rehab 🛛 🔀 New Ti	rail									
County	Township	Range)E Se	ction	1/4 1/4	1/4	GPS Coordinates: Lat. 44.74			
Shawano	26 N	-		10	SW	SW	Lat. 44.74 Long89.04			
Funded Trail Name or Number						ever rece	eived development or rehabilitation funds in the			
N/A				pas	t?	⊖ Yes	s No Year:\$			
Trail is located on:	lic property	Len	gth of E	asem		andowner N/A	Use Agreement Expiration Date			
Landowner Where Trail is Located							years Telephone Number			
Village of Tigerton							(715) 881-1135			
What other recreational trail uses a	are planned	for this tra	il?							
The 8.5 miles of new trails will If there are other Recreational use How many miles would be affected	s planned, l	now much	of the ti	ail de			cost will be paid for by other users?			
8.						' s (•) No				
Is this a critical section to the overa		em? Is	there a	rease	onable a	Iternative	?			
	/ill this bridg ie next few		ehabilit	ation	in Lo	oad capad	city of the bridge.			
Yes O No		•	Yes	• N	o		Estimated Ibs. O Unknown			
● Yes 🔵 No Have you conta	cted your lo	cal <u>DNR V</u>	Vater M	anag	ement S	pecialist (WMS) regarding a permit?			
○ Yes ○ No Is a permit need	ded? (Pleas	se provide	any wri	tten c	orrespor	ndence fro	om WMS.)			
•) Yes 🔿 No Will this project be located near or cross any intermittent or perennial waterway? Surface Water Data Viewer										
● Yes ○ No Will this project	Yes O No Will this project be located near or cross any wetland?									
Yes No Will this project involve land disturbance – including clearing and grubbing – of 1 acre or more of land? <u>DNR Storm Water Contact List.</u> Note: Reasonable calculations of the treadway and actual soil disturbance determines this number.										
Trail Project Detailed Description	n	0.7		0		0111				

The Embarrass River OHV Park proposes 8.5 miles of new trail for OHM's. This trail would be on the same ~500 acres as the current ATV trails but would provide pinch points to allow OHM's only on the new miles. The trail will use all current ATV trail structures (bridges/ culverts) for crossing waterways to avoid disruption of wetlands and minimize cost. This trail will incorporate some flatland woods riding as well as rock outcroppings to appeal to some of the riders who enjoy trial areas. The majority of work is cutting logging slash and installing signs. The major expenses are trail and route marking materials. Minimal power equipment may be needed. Volunteers will complete most of the work. OHM's would also be able to ride the approximate 20 miles of current Atv Trails on the property, which will allow families to all ride together if they have different types Off-highway vehicles.

With approval from the Village of Tigerton and Shawano County Highway Department, we need to create an OHM Route to allow limited use motorcycles access to both sections of OHM trail since they are separated by a water body and only accessible by road, the proposed longest route would extend from the intersection of Hwy 45 and CTH M east on CTH M to the south access gate of the ATV trails (1.7 miles) and the entirety of Quad Park Lane. We have proposed three different route options if the overseeing departments don't agree with the fullest extent of the route. Both of these roads listed above are already designated as ATV route. Village employees will install route signs to DOT specifications. Labor and cost of signs will be in the only expenses for the route. Treil will be closed to Ottor's in winter.

State of Wisconsin Department of Natural Resources PO Box 7921, Madison WI 53707-7921 dnr.wi.gov

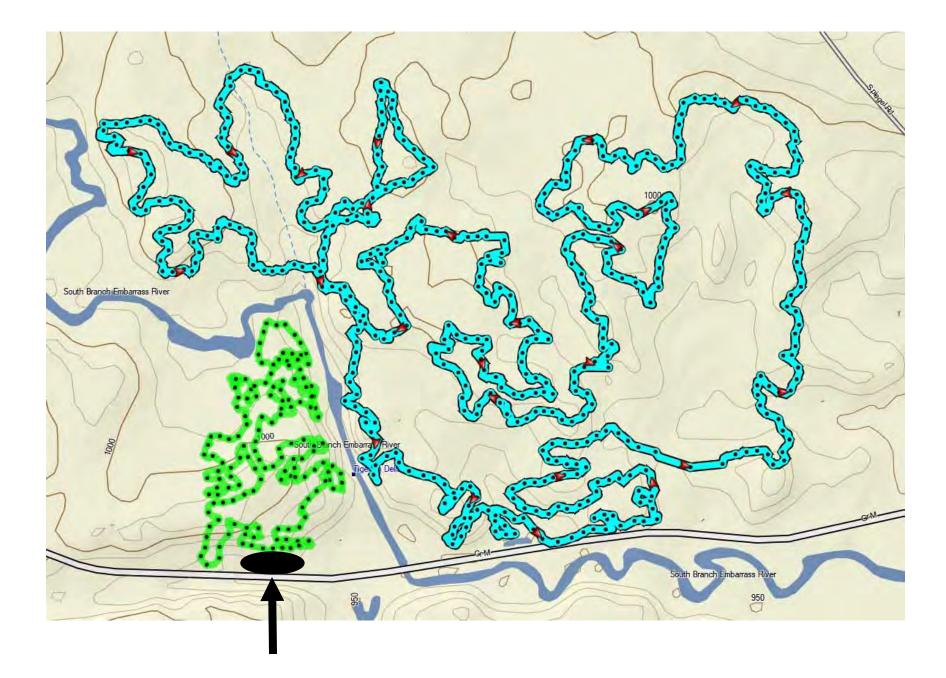
Page 1 of 2

For use with Recreation Grant Application Forms

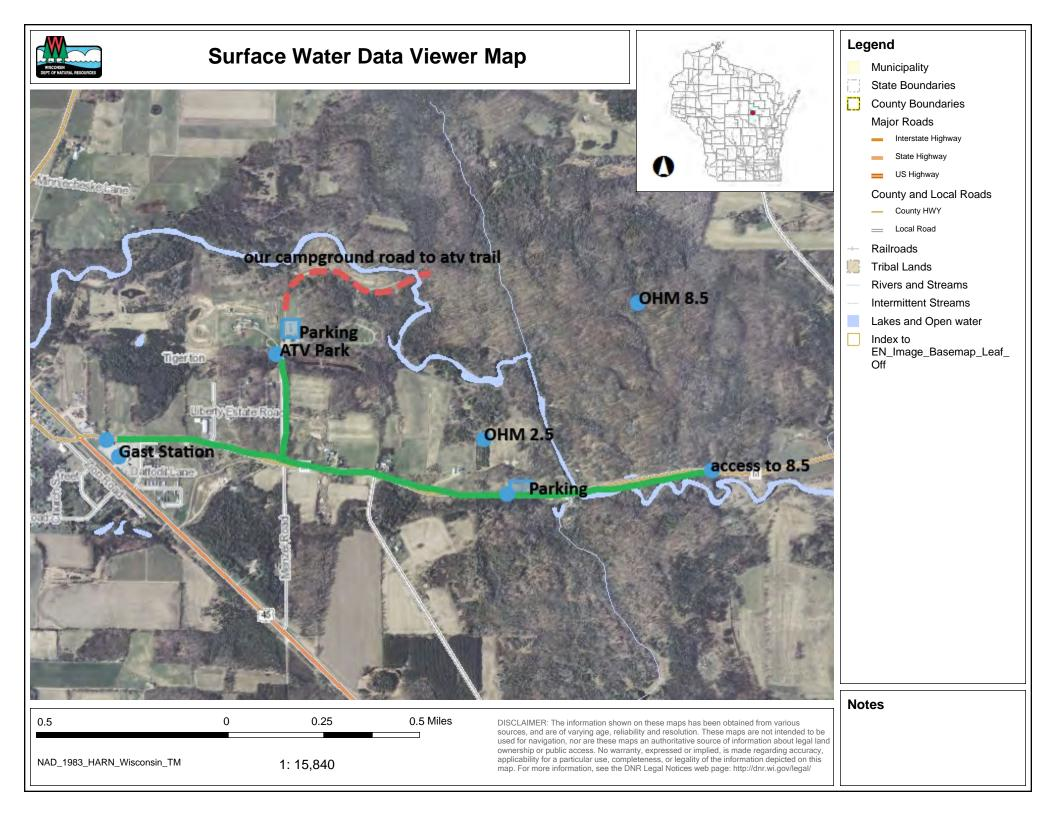
Project Name:		Prepared By:	Date
OHM Developmen	it Part II	Elizabeth Reilly	06/23/2020
County	Project Applicant:	Landowner Name	Public
Shawano	Embarrass River OHV Park	Village of Tigerton	O Private

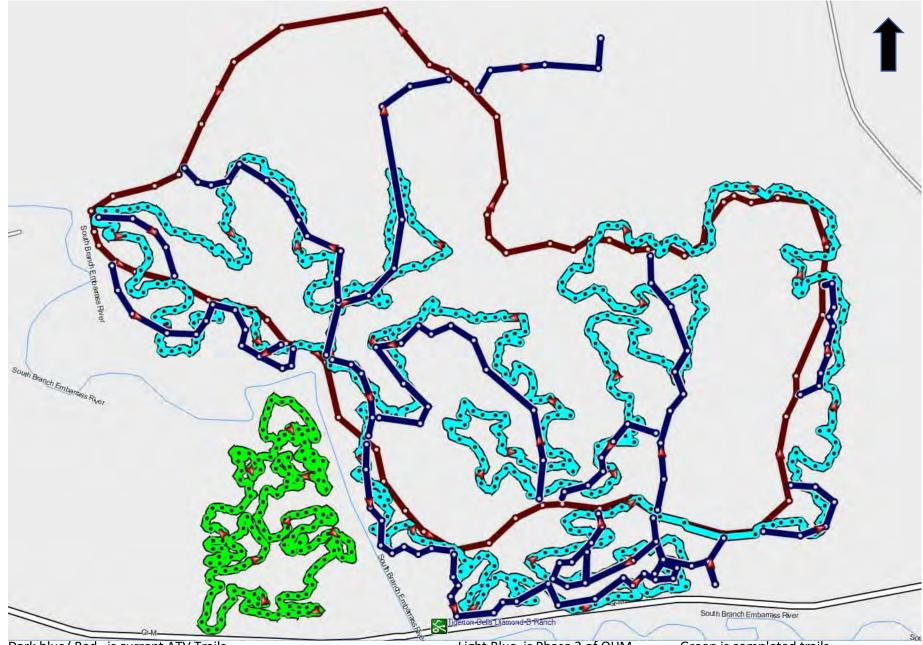
\downarrow	DEVELOPMENT PROJECT ITEMS List by individual item or break down by Use Areas (See Item List On Back Of This Form)	Quantity	Unit of Measure	Component Costs	Estimated Total Item Cost
D	Trails				
D	Clear brush	300	hrs	\$0.00	
D	Trail Sign installation	40	hrs	\$0.00	
F	Village Labor	65	hrs	\$25.00	\$1,625.00
F					
F					
F	Trail Signs				
F	Carsonite posts	400	Ea.	\$16.00	\$6,400.00
F	OHM 3x3" decals 6 per sheet	67	Ea.	\$13.00	\$871.00
F	Arrow 3x3" decal 6 per sheet	67	Ea.	\$13.00	\$871.00
F	Yield decals 3x3"	60	Ea	\$2.00	\$120.00
F	Trail Cross Warning 3x3"	80	Ea	\$1.00	\$80.00
F	Caution decal	15	Ea	\$3.00	\$45.00
F	Other Miscellaneous signs	1	LS	\$300.00	\$300.00
F	Pink flagging 12/case	1	case	\$25.00	\$25.00
F	Tree paint 6/case	12	cases	\$25.00	\$300.00
F	Trail sign installation tool	1	ea	\$215.00	\$215.00
	Route Signs				
F	Off Highway Motorcycle Route 24x18"	12	ea	\$33.00	\$396.00
F	Begin or End Signs 12 x 9"	7	ea	\$13.00	\$91.00
F	Sign Posts	12	ea	\$30.00	\$360.00
F	Two Direction Arrow 12 x 9"	1	ea 🕂	\$13.00	\$13.00
F	Turn & Straight arrow12 x 9"	2	ea	\$13.00	\$26.00
F	Hardware for installation	1	LS	\$75.00	\$75.00

NOTE: For acquisition projects, complete the Acquisition Project Cost Estimate Section



Parking

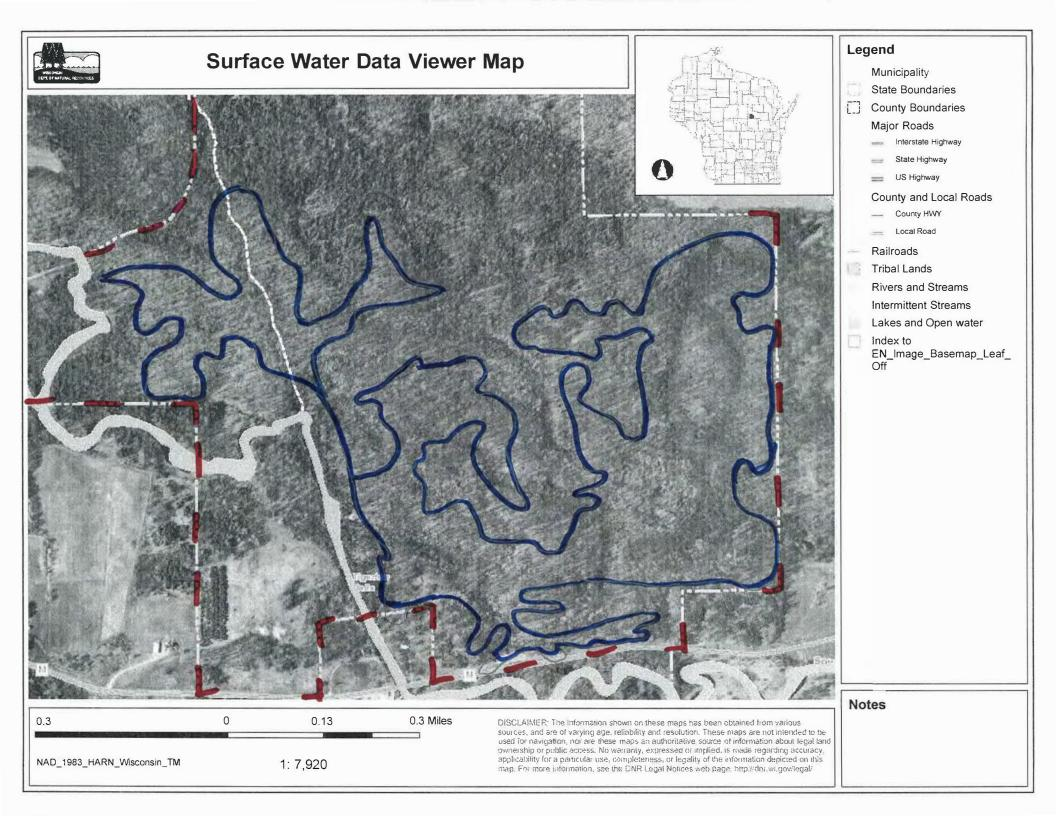


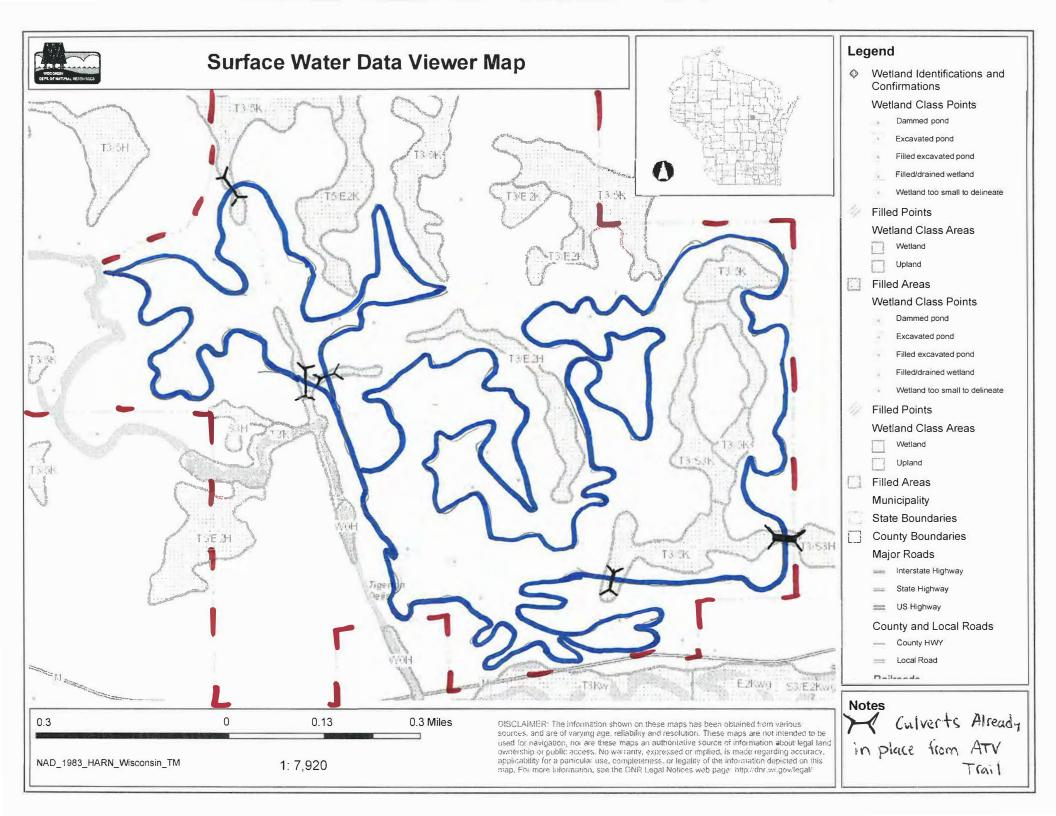


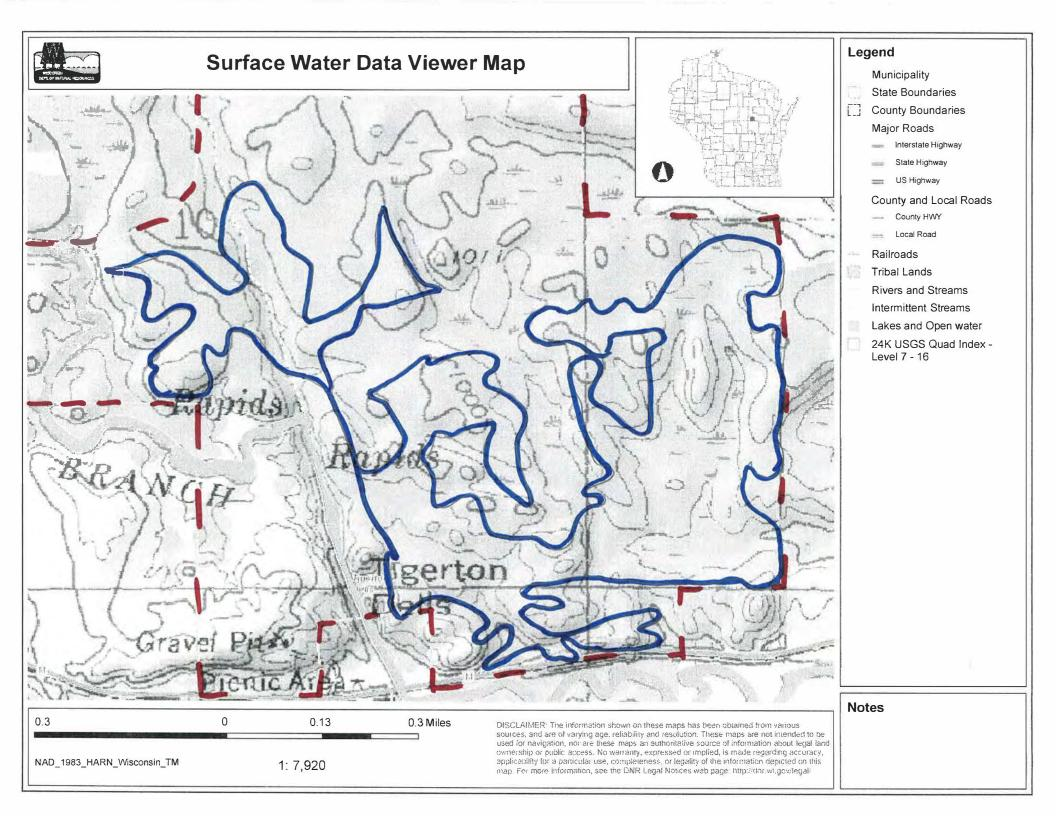
Dark blue/ Red is current ATV Trails

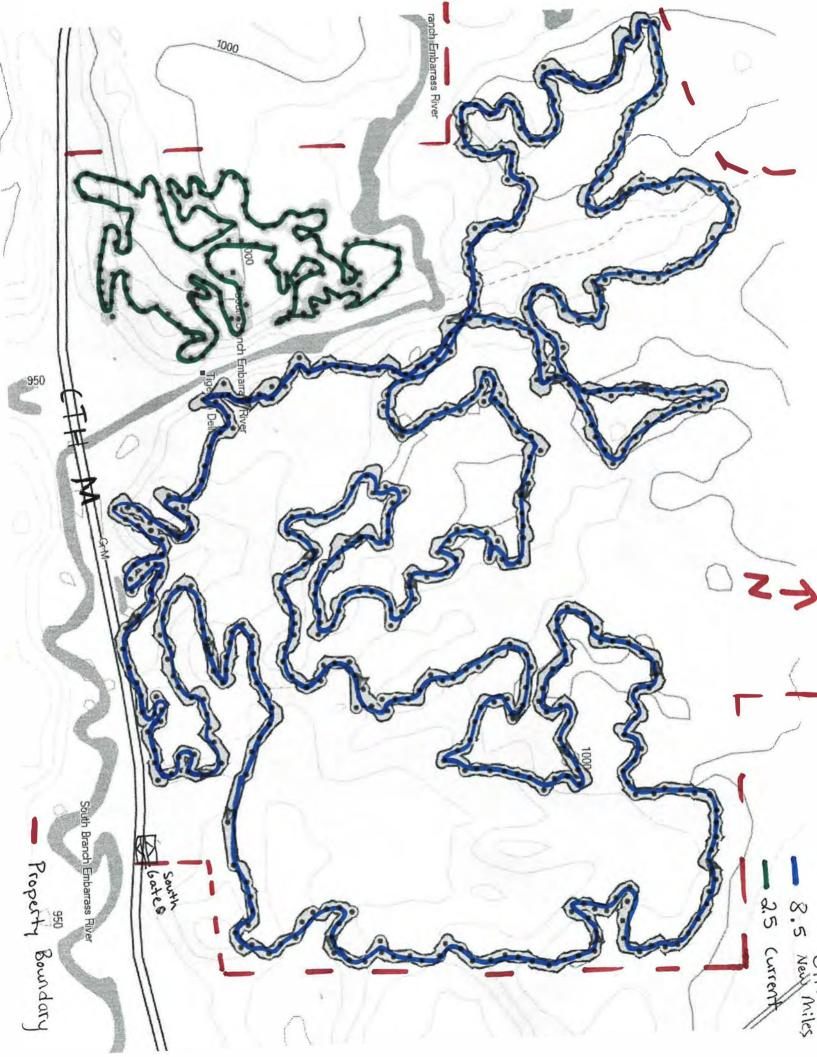
Green is completed trails.

Light Blue is Phase 2 of OHM











ATV/UTV TRAIL MAP

SEE BACK FOR PARK RULES

