NM-099 Waupaca AC

State of Wisconsin Department of Natural Resources

For: (choose all that apply)

Form 8700-159 (R 03/22)

dnr.wi.gov

☐ ATV/UTV Trail Aid

Page 1 of 5

Due Date:	April 15
-----------	----------

Snowmobile Trail Aid

Motorized Recreation Grant Application

Notice: Completion of this form is required under Wisconsin Statutes 23.09(26) and 23.33. Failure to complete this form will result in denial of financial assistance. Personally identifiable information found on this form is not intended to be used for any other purpose. The Department of Natural Resources (DNR) may provide this information to requesters as required by Wisconsin's Public Records law (ss. 19.31 – 19.39, Wis. Stats.). **DNR Use Only** Instructions: Applications may combine more than one source of funds. They may be submitted for consideration of traditional ATV, UTV, Snowmobile and Motorized Category Number Stewardship funding, Submit one copy of all forms and attachments, See Page 2 for necessary attachments. Send applications to your Community Services Specialist. Section 1: Applicant Information Applicant / Organization Name Check Recipient: Individual other than authorized individual to act on behalf of the applicant. Waupaca County Parks Select if the same as applicant. Individual Authorized to Act on Behalf of Applicant per Resolution Check Recipient Name (Name to Appear on Check) John D Francis Title Title Parks and Solid Waste Director Address Address 811 Harding Street ZIP Code City State ZIP Code City State 54981 Waupaca WI Telephone Number Email Address 715-258-6243 john.francis@co.waupaca.wi.us Section 2: Project Information Required for all Projects **Project Title Current Funded Miles** New Miles (if applicable) New Miles Request - Trail AC 6.7 **GPS Coordinates:** County Township Range Section 1/4 1/4 1/4 ()E Lat. Waupaca $\bigcirc W$ N Long

Project Description Summary

Signature of Authorized Official

Trail AC - Intersection 10 to parking area at Bun's Fireside (Clintonville Club) and where trail branches off near Hwy 45 to intersection 4a (Marion Club) - (6.7 miles)

Waupaca County is requesting maintenance funding on an additional 6.7 miles of snowmobile trail that connects the Clintonville area to the Marion area. This section of trail is groomed with a Class A-2 groomer. This trail has been in use for over 5 years so there is no need for development dollars. This trail connects two currently funded trails.

I certify that all maintenance land use agreements are on file.

Estimated Cost						
Maintenance	Acquisition	Insurance	Development	Bridge Rehab.	Trail Rehab.	Total Estimated Cost
2,010.00						
		Lea	ve Blank - DNR	Use Only		
					According to the second	
Applicant Certif	ication	And the state of t		Selection of the select		
Printed Name of	Authorized Official		Offi	cial's Title		
John D Francis	. 10		Par	ks and Solid Was	ste Director - Wau	ipaca County
As the applicant's	authorized official,	I certify that, to the	best of my knowl	edge, the information	on in this application March 3.2	is true and correct.

Date Prepared

New Trail Ranking and Certification Worksheet

County: Waupaca Segment Name/Trail #: Trail AC

Date of Application: 22 March 2022 Miles Requested: 6.7 miles

Qualifications – All items in this worksheet must be completed for new miles request, and submitted with a copy of the Motorized Recreation Grant Application 8700-159 for each new trail. Each trail <u>must</u> be submitted separately. All items in this section must be <u>completed</u> for valid new trail maintenance funding request – incomplete applications will be denied.

Any rehabilitation funding requests should be included at this time on form 8700-159. Trails must be in the funded system for at least 10 years before they are eligible to receive rehab grants, so it is important to include rehabilitation needs now. (NR 50.09 (4) (g)

1. Trail p 2. Trail p 3. Trail s	ons: Provide justification for selection below. rovides primary access route through a county and connects with another county's trails. rovides access from population centers to main access trail(s). upports a high volume of use. separate from the road surface, marked and groomed as a snowmobile trail. Plowed roads do not
	as a funded off-road trail. (s. 350.01 (16) and (17) Wis. Stats.)
Maps attached (All are required)	Provide GIS file (shapefile, etc) of county trail system with the requested trail segments included. Provide countywide trail system map (printed/PDF) with the requested trail segments identified. (Map should show how the requested new mile segment fits into the trail system, and what it connects to.)
	Provide aerial/topographical map (printed/PDF) for each segment. (Map should show a more detailed view of the trail, but still clear on trail location and connections).
ı —	this trail meets or will meet all trail requirements in chs. 23 & 350, Wis. Stats. and ch. NR 50, Wis.
Admin. Code	graded width for one-way trails is 6 feet and maximum 8 feet.
	graded width for two-way trails is 10 feet and maximum 12 feet.
	turning radius is 25 feet.
4. Minimum	cleared height above trail is 10 feet.
5. Sustained	grades and slopes will be a maximum of 25%.
	, fully reflectorized snowmobile signs must be used.
bridges shou	oile trails shall not be routed over bodies of water. If stream crossings make bridging necessary, ald be at least 8 feet wide. If the bridge is located on an abandoned railroad grade, the bridge shall be of 10 feet wide free from obstruction.
	<i>quired)</i> – Provide narrative description of the new trail with explanation for gateway qualification
area to the Marion	r 3 above). s requesting maintenance funding on an additional 6.7 miles of snowmobile trail that connects the Clintonville area. This section of trail is groomed with a Class A-2 groomer. This trail has been in use for over 5 years so redevelopment dollars. This trail connects two currently funded trails.

Water Crossings (*Required*) - Does the requested trail segment include any bridges, culverts or water crossings? If so, Describe. If not, indicate none. *Bridge structures should be added to the county's snowmobile bridge inventory if not already included*.

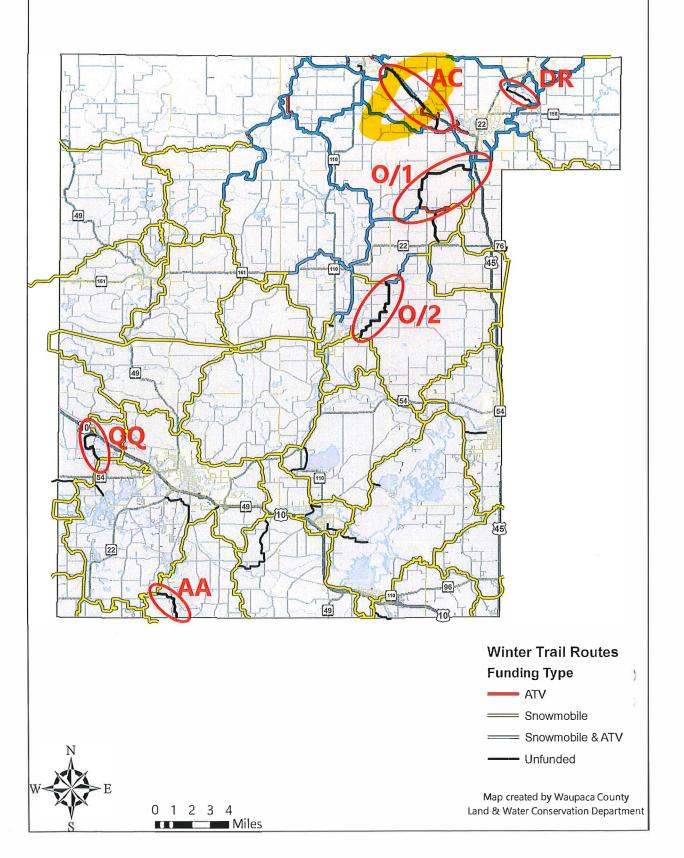
This trail crosses the South Branch of the Pigeon River on the Buckbee Road Bridge. There are no culverts or water crossings on this trail section.

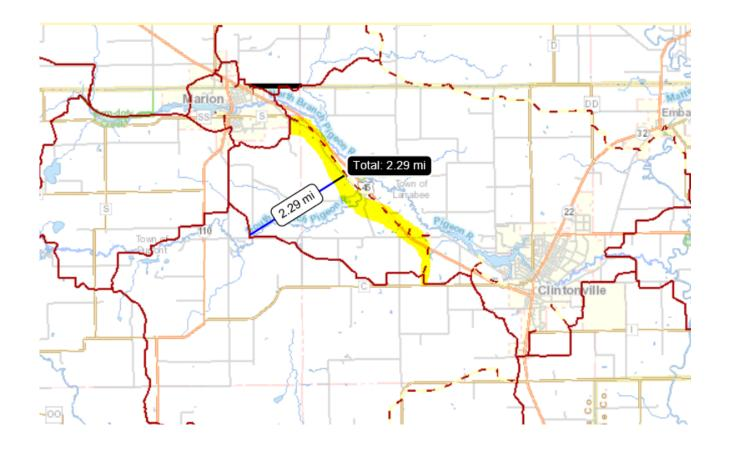
Ranking

	Category	Possible Points	Actual Points	
1.	Trail Longevity (If multiple scenarios along the trail, lowest point situation applies. County must provide copy of easements/LUAs with application if >0 pnts, if not on public land.)		ints: 3	
	Trail segment is located on public land or private land with permanent deeded easement.	3		
	Trail segment on private lands with land-use agreement (LUA) of 10 years or more.	2		
	Trail segment is on private lands with LUA of 5 to 9 years.	1		
	LUA of less than 5 years.	0	0	
2.	Trail System (choose one)	Max points:		
	Trail segment connects directly to one or more neighboring county or state trails.	3		
	Trail closes a gap between two existing funded trail segments, <i>or</i> extends existing funded trail 10 or more miles – excludes routes.	2	XX	
	Trail segment is a part of the basic county trail system.	1	1	
	Trail is isolated and does not connect to the county trail system.	0		
3.	The trail segment is in the following area of mean annual snowfall Mean Snowfall Map per County (Source: Midwestern Climate Center)	Max points: 3		
	Greater than 60 inches	3		
	48 – 60 inches	2		
	Less than 48 inches	1	1	
4.	The ratio of miles of trail to total square miles of land within the county: Snowmobile Trail Area Ratio per County	Max points: 3		
	The ratio is within the grouping 01% - 30%	3	Perkerantisk Perkesion	
	The ratio is within the grouping 31% - 40%	2		
	The ratio is within the grouping 41% - 50%	1		
	The ratio is in a grouping of over 50%	0	0	
5.	Trail segment will be groomed with the following equipment. (choose one)	Max points: 2		
	Class A-1, A-2 includes AAA and AA	2	2	
	Class A-3, A-4 includes AAA and AA	1		
	Class B or C	0		
6.	County snowmobile trail coordinator priority points. Note: County is allowed 2 points maximum for ALL trail segments submitted.		Max points: 2	
	High priority.	2		
	Medium priority.	1		
	No priority.	0	0	
7.	Deductions if trail segment contains any of the following: (check all that apply)		iction: -8	
	New bridge, major bridge rehab or major trail rehab			
	Trail segment is parallel (within 5 miles) to another funded segment	-3	-3	
	Trail runs to a body of water. (no deduction for use of a bridge to cross)	-2		
	(Maximum Points: 1	6) TOTAL	X£X	

Please verify that all sections of this form have been completed,
and all required attachments included prior to submittal. Incomplete applications will be denied.

Snowmobile New Miles Request Waupaca County





Powered By-GIS Trail AC Waupaca County Land Information Trail M Trail SE C. Marion TENIC . STONY HILL RD CAUDEIND CHITT-RD T. Larrabee Buckbee TraffAC STEENBOCK-RD-Trail G METTANE HE

3/21/2022, 9:54:25 AM

To Order Maps Or To Report A Problem Visit... www.co.waupaca.wi.us/departments/land_information/index.php

Map Key Winter Trail

Unfunded

- ATV

Snowmobile & ATV

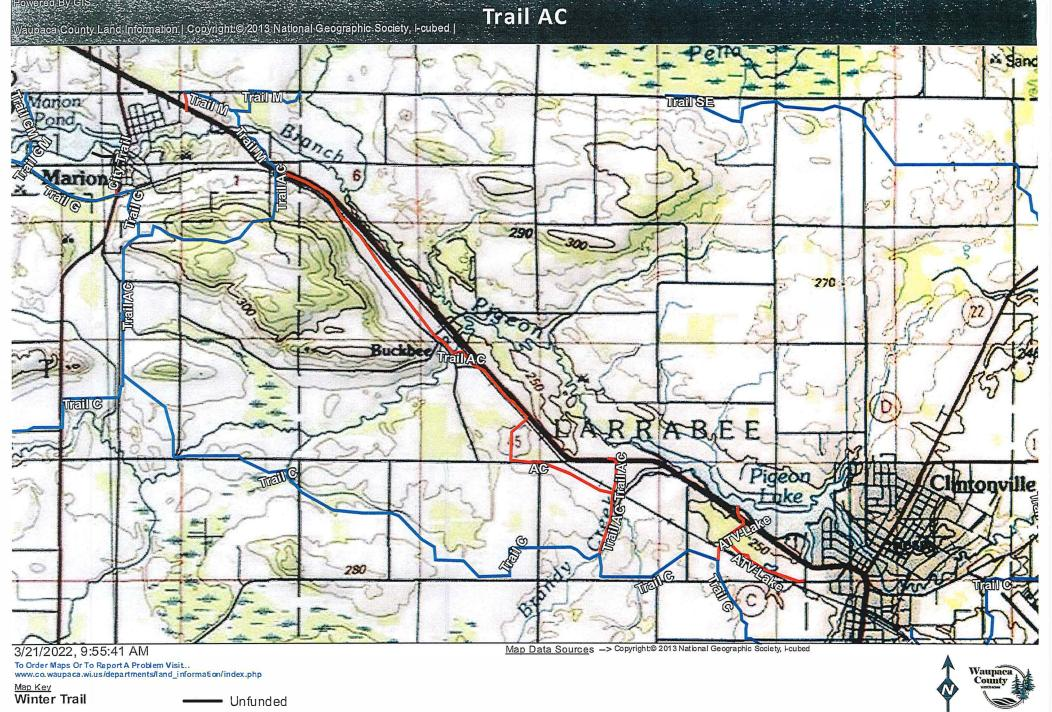
Map Data Sources -> Waupaca County Land Information

Trefic



ATTENTION!

GIS TAX PARCEL MAPS ARE FOR INFORMATIONAL PURPOSES ONLY AND ARE NOT NTENDED TO REPRESENT EVIDENCE IN TITLE. THE REPRESENTATIONS ON THESE MAPS COULD IN FACT BEIN ERROR AND SHOULD NOT BE REULED UPON AS THE SOLE DETERM INING FACTOR IN THE LOCATION OF ANY GIVEN PARCEL. WAUPACA COUNTY IS NOT RESPONSIBLE FOR ANY INACCUPACIES CONTAINED HER REIN. INDIVIDUALS SHOULD CONSULT LEGAL REPRESENTATION OF PROFESSIONAL SURVEY ADVICE TO CONFIRM



ATV

Snowmobile & ATV

ATTENTION

GIS TAX PARCEL MAPS ARE FOR INFORMATIONAL PURPOSES ONLY AND ARE NOT INTENDED TO REPRESENT EVIDENCE IN TITLE. THE REPRESENTATIONS ON THESE MAPS COULD IN FACT BE IN ERROR AND SHOULD NOT DE REULED UPON AS THE SOLE DETERMINING FACTOR IN THE LOCATION OF ANY GIVEN PARCEL. WAUP ACA COUNTY IS NOT RESPONSIBLE FOR ANY INACCURACIES CONTAINED HEREIN. INDIVIDUALS SHOULD CONSULT LEGAL REPRESENTATION OR PROFESSIONAL SURVEY ADVICE TO CONFIRM