Hor	yla	D	#1								
NM-75 Fond du Lac	,										
State of Wisconsin Department of Natural Resources dnr.wi.gov	i				For: (c	ized Re hoose al	ll that a	pply)		-	00-159 (R 12/18)
Due Date: April 15						ATV/UT Snowm Motoriz	obile 1	rail Aid		County	Page 0 of 5 / match required
Notice: Completion of this form is re financial assistance. Personally iden Natural Resources (DNR) may provid	tifiable info	rmation	found on	this form	.09(26) and h is not inte	1 23.33. F	ailure to e used f	complete	this form er purpos	will resu e. The i	ilt in denia l of Department of
Instructions: Applications may on be submitted for consideration of Stewardship funding. Submit one necessary attachments. Send app	traditional copy of al	ATV, L I forms	JTV, Sno and atta	wmobil chment	e and Mot s. See Pa	orized ge 2 for	Catego	ry	DNR Us	se Only	Number
Section 1: Applicant Informati				·							
Applicant / Organization Name						ecipient: I f of the ap					dividual to act
Holyland Snowflyers	h = 15 = 5 h =	-1	Deee	lution		ecipient	-				e as applicant.
Individual Authorized to Act on Be Dean Thelen	enair or Ap	plicant	per resc	Julion		ecibient.					
Title President					Title						
Address					Address						
PO Box 1			1							10/-1-	710 0 - 1-
City My Calvary		State WI	ZIP Cod 530		City					State	ZIP Code
Telephone Number (920) 948-1555			Address en@jfah	em.co	m						
()20))40-1555											
Section 2: Project Information	Required	l for al	l Project	ts							
× *			l Project			Curren	t Funde	d Miles	New M 2.78	liles (if	applicable)
Section 2: Project Information Project Title		n			1 1/4 1/4	Current 1/4	GPS (ed Miles Coordinat	2.78	liles (if	applicable)
Section 2: Project Information Project Tille Kiekhaefer Park to Peebles Ci	tgo Static	p Rang	ge OE		ז 🚧 🖌			Coordinat	2.78	liles (if	applicable)
Section 2: Project Information Project Title Kiekhaefer Park to Peebles Ci County Fond Du Lac Project Description Summary	tgo Static Townshi 15 P	p Rang	ge Oe 3 Ow	Sectio		1/4	GPS (Lat. Long	Coordinat g.	2.78 es:		
Section 2: Project Information Project Title Kiekhaefer Park to Peebles Ci County Fond Du Lac	tgo Static Townshi 15 p esting and land fund s station/ sured at 2	nual fu Eden (.78 mi	ge B B B B B B C C C C C C C C C C C C C	Section or a 2.7 khaefer king lo we are	8 mile so Park in t in Peeb not requi	¹ / ₄ ection of St Peter les WI. esting an	GPS (Lat. Long trail th and a I	Coordinat g. at is cur Fond du developp	2.78 es: rently a Lac Sno	club tr	ail. This trail funded trail.
Section 2: Project Information Project Title Kiekhaefer Park to Peebles Ci County Fond Du Lac Project Description Summary Holyland Snowflyers are requ is a connector between a Holy The trails meet at the Citgo ga The trails meet at the Citgo ga The trail segment is GPS meas bridges as we already have all This is a very busy trail that co dealership for snowmobiles trained	tgo Static Townshi 15 p esting and land fund s station/ sured at 2 the signs onnects 2 aveling or	nual fu led trai Eden (.78 mi and a funden the e	ge B B B B B B B C C C C C C C C C C C C	Section or a 2.7 khaefer king lo we are existin ystems of Lak	8 mile so Park in t in Peeb not requi- g farm fi and prov	ection of St Peter les WI. esting an ield culvo ides safe	GPS (Lat. Long trail th and a H y trail erts at y	at is cur fond du developi waterwa	2.78 es: rently a Lac Sno ment mo ys.	club tr owflyer	ail. This trail funded trail. or signs or
Section 2: Project Information Project Title Kiekhaefer Park to Peebles Ci County Fond Du Lac Project Description Summary Holyland Snowflyers are requ is a connector between a Holy The trails meet at the Citgo ga The trail segment is GPS meas bridges as we already have all This is a very busy trail that co	tgo Static Townshi 15 p esting and land fund s station/ sured at 2 the signs onnects 2 aveling or	nual fu led trai Eden (.78 mi and a funden the e	ge B B B B B B B C C C C C C C C C C C C	Section or a 2.7 khaefer king lo we are existin ystems of Lak	8 mile so Park in t in Peeb not requi- g farm fi and prov	ection of St Peter les WI. esting an ield culvo ides safe	GPS (Lat. Long trail th and a H y trail erts at y	at is cur fond du developi waterwa	2.78 es: rently a Lac Sno ment mo ys.	club tr owflyer	ail. This trail funded trail. or signs or
Section 2: Project Information Project Title Kiekhaefer Park to Peebles Ci County Fond Du Lac Project Description Summary Holyland Snowflyers are requise a connector between a Holy The trails meet at the Citgo ga The trails meet at the Citgo ga The trail segment is GPS meas bridges as we already have all This is a very busy trail that co dealership for snowmobiles trails 1 certify that all maintenance lan Estimated Cost	tgo Static Townshi 15 p esting and land fund s station/ sured at 2 the signs onnects 2 aveling of nd use agr	nual ful e Rang I 18 nual ful ed trai Eden (.78 mi and a funden the e	ge E 3 Ow unding fo il at Kiel Grill par iles and re using d trail sy ast side ast side	Section or a 2.7 khaefer king lo we are existin vstems of Lak	8 mile se Park in t in Peeb not requi g farm fi and prov e Winnel	24 ection of St Peter les WI. esting an ield culve ides safe bago.	GPS (Lat. Long trail th and a I y trail erts at access	at is cur fond du developi waterwa to gas,	2.78 es: rently a Lac Sno ment mo ys. food an	club tr owflyer oney fo d a sno	ail. This trail funded trail. or signs or owmobile
Section 2: Project Information Project Title Kiekhaefer Park to Peebles Ci County Fond Du Lac Project Description Summary Holyland Snowflyers are requise a connector between a Holy The trails meet at the Citgo ga The trails meet at the Citgo ga The trail segment is GPS meas bridges as we already have all This is a very busy trail that co dealership for snowmobiles trained	tgo Static Townshi 15 p esting and land fund s station/ sured at 2 the signs onnects 2 aveling or	nual ful e Rang I 18 nual ful ed trai Eden (.78 mi and a funden the e	ge E 3 Ow unding fo il at Kiel Grill par iles and re using d trail sy ast side ast side	Section or a 2.7 khaefer king lo we are existin ystems of Lak	8 mile se Park in t in Peeb not requi g farm fi and prov e Winnel	ection of St Peter les WI. esting an ield culvo ides safe	GPS (Lat. Long trail th and a I y trail erts at access	at is cur fond du developi waterwa	2.78 es: rently a Lac Sno ment mo ys. food an	club tr owflyer oney fo d a sno	ail. This trail funded trail. or signs or
Section 2: Project Information Project Title Kiekhaefer Park to Peebles Ci County Fond Du Lac Project Description Summary Holyland Snowflyers are requise a connector between a Holy The trails meet at the Citgo ga The trails meet at the Citgo ga The trail segment is GPS meas bridges as we already have all This is a very busy trail that co dealership for snowmobiles trails 1 certify that all maintenance lan Estimated Cost	tgo Static Townshi 15 p esting and land fund s station/ sured at 2 the signs onnects 2 aveling of nd use agr	nual ful e Rang I 18 nual ful ed trai Eden (.78 mi and a funden the e	De De De De De Dev Dev	Section or a 2.7 khaefer king lo we are existin ystems of Lak	8 mile se Park in t in Peeb not reque g farm fr and prov e Winnet	1/4 ection of St Peter les WI. esting an ield culve ides safe bago.	GPS (Lat. Long trail th and a I y trail erts at access	at is cur fond du developi waterwa to gas,	2.78 es: rently a Lac Sno ment mo ys. food an	club tr owflyer oney fo d a sno	ail. This trail funded trail. or signs or owmobile
Section 2: Project Information Project Title Kiekhaefer Park to Peebles Ci County Fond Du Lac Project Description Summary Holyland Snowflyers are requise a connector between a Holy The trails meet at the Citgo ga The trails meet at the Citgo ga The trail segment is GPS meas bridges as we already have all This is a very busy trail that co dealership for snowmobiles trails 1 certify that all maintenance lan Estimated Cost	tgo Static Townshi 15 p esting and land fund s station/ sured at 2 the signs onnects 2 aveling of nd use agr	nual ful e Rang I 18 nual ful ed trai Eden (.78 mi and a funden the e	De De De De De Dev Dev	Section or a 2.7 khaefer king lo we are existin ystems of Lak	8 mile se Park in t in Peeb not requi g farm fi and prov e Winnel	1/4 ection of St Peter les WI. esting an ield culve ides safe bago.	GPS (Lat. Long trail th and a I y trail erts at access	at is cur fond du developi waterwa to gas,	2.78 es: rently a Lac Sno ment mo ys. food an	club tr owflyer oney fo d a sno	ail. This trail funded trail. or signs or owmobile
Section 2: Project Information Project Title Kiekhaefer Park to Peebles Ci County Fond Du Lac Project Description Summary Holyland Snowflyers are requ is a connector between a Holy The trails meet at the Citgo ga The trail segment is GPS meas bridges as we already have all This is a very busy trail that co dealership for snowmobiles tra 1 certify that all maintenance lat Estimated Cost Maintenance Acquisition	tgo Static Townshi 15 p esting and land fund s station/ sured at 2 the signs onnects 2 aveling of nd use agr	nual ful e Rang I 18 nual ful ed trai Eden (.78 mi and a funden the e	De De De De De Dev Dev	Section or a 2.7 khaefer king lo we are existin ystems of Lak	8 mile se Park in t in Peeb not reque g farm fr and prov e Winnet	1/4 ection of St Peter les WI. esting an ield culve ides safe bago.	GPS (Lat. Long trail th and a I y trail erts at access	at is cur fond du developi waterwa to gas,	2.78 es: rently a Lac Sno ment mo ys. food an	club tr owflyer oney fo d a sno	ail. This trail funded trail. or signs or owmobile
Section 2: Project Information Project Title Kiekhaefer Park to Peebles Ci County Fond Du Lac Project Description Summary Holyland Snowflyers are requise a connector between a Holy The trails meet at the Citgo ga The trails meet at the Citgo ga The trails segment is GPS meas bridges as we already have all This is a very busy trail that co dealership for snowmobiles trail I certify that all maintenance lan Estimated Cost Maintenance Acquisition Printed Name of Authorized Official Degin The Information States of	tgo Static Townshi 15 p esting am land fund s station/ sured at 2 the signs onnects 2 aveling of nd use agr Insurar	nual fu led trai Eden (.78 mi and a funden the e	ge B W Inding fo il at Kiel Grill par iles and re using d trail sy ast side tts are on Dev Leave E	Section or a 2.7 khaefer king lo we are existin ystems of Lak of I.ak of I.ak	8 mile se Park in t in Peeb not requi g farm fi and prov e Winnet nt Br DNR Use	idge Reha	GPS (Lat. Long trail th and a I by trail erts at access ab.	Coordinat at is curr Fond du developn waterwa to gas,	2.78 es: rently a Lac Sno ment mo ys. food and ab.	club tr owflyer oney fo d a sno	ail. This trail funded trail. or signs or owmobile Estimated Cost
Section 2: Project Information Project Title Kiekhaefer Park to Peebles Ci County Fond Du Lac Project Description Summary Holyland Snowflyers are requ is a connector between a Holy The trails meet at the Citgo ga The trail segment is GPS meas bridges as we already have all This is a very busy trail that co dealership for snowmobiles tra 1 certify that all maintenance lat Estimated Cost Maintenance Acquisition	tgo Static Townshi 15 p esting am land fund s station/ sured at 2 the signs onnects 2 aveling of nd use agr Insurar	nual fu led trai Eden (.78 mi and a funden the e	ge B W Inding fo il at Kiel Grill par iles and re using d trail sy ast side tts are on Dev Leave E	Section or a 2.7 khaefer king lo we are existin ystems of Lak of I.ak of I.ak	8 mile se Park in t in Peeb not requi g farm fi and prov e Winnet nt Br DNR Use	idge Reha	GPS (Lat. Long trail th and a I by trail erts at access ab.	Coordinat at is curr Fond du developn waterwa to gas,	2.78 es: rently a Lac Sno ment mo ys. food and ab.	club tr owflyer oney fo d a sno	ail. This trail funded trail. or signs or owmobile Estimated Cost
Section 2: Project Information Project Title Kiekhaefer Park to Peebles Ci County Fond Du Lac Project Description Summary Holyland Snowflyers are requise a connector between a Holy The trails meet at the Citgo ga The trails meet at the Citgo ga The trails segment is GPS meas bridges as we already have all This is a very busy trail that co dealership for snowmobiles trail I certify that all maintenance lan Estimated Cost Maintenance Acquisition Printed Name of Authorized Official	tgo Static Townshi 15 p esting and land fund s station/ sured at 2 the signs onnects 2 aveling of nd use age Insurar	nual fu led trai Eden (.78 mi and a funden the e	ge B W Inding fo il at Kiel Grill par iles and re using d trail sy ast side tts are on Dev Leave E	Section or a 2.7 khaefer king lo we are existin ystems of Lak of I.ak of I.ak	8 mile so Park in t in Peeb not reque g farm fi and prove Winnet Minnet DNR Use C(U Knowledge 3	1/4 ection of St Peter les WI. esting an idel culvo ides safe bago. idge Reha Only	GPS (Lat. Long trail th and a I y trail erts at access ab.	Coordinat at is curr Fond du developn waterwa to gas,	2.78 es: rently a Lac Sno ment mo ys. food and ab.	club tr owflyer oney fo d a sno	ail. This trail funded trail. or signs or owmobile Estimated Cost

Application also signed and submitted by County

Motorized Recreation Grant Application

	Form 8700-159 (R 12/18) Page 0 of 5
Appendix B – Required for Trail/Qualified Troute Rehab, Re	eroute, or Development
Trail Rehab Qualified Troute New Trail	Trail Reroute (Mandatory or Discretionary)
County Township Range Section 1/4 1/4 Follo du Loc 15 N 18 OW 20,30	1/4 GPS Coordinates: Lat. Long.
Funded Trail Name or Number (SNARS if applicable) Has this trail past?	I ever received development or rehabilitation funds in the Ves No Year:\$
Trail is located on: Length of Easement or La	andowner Use Agreement Expiration Date years
Landowner Where Trail is Located	Telephone Number
What other recreational trail uses are planned for this trail?	
If there are other Recreational uses planned, how much of the trail developme	ent/rehab. cost will be paid for by other users?
How many miles would be affected if this project is not funded? Will this re	esult in closure of a trail?
Is this a critical section to the overall trail system? Is there a reasonable al Ves O No NO	Iternative?
Does any section of this trail contain a bridge? Yes No Vill this bridge require rehabilitation or in the next few years?	Yes What is the weight of your puller & drag grading equipment?
Yes No Have you contacted your local DNR Water Management Sp	pecialist (WMS) regarding a permit?
Yes Ves No Is a permit needed? (Please provide any written correspon	ndence from WMS.)
Yes No Will this project be located near or cross any intermittent or	r perennial waterway? Surface Water Data Vlewer
Yes Will this project be located near or cross any wetland?	
Yes W No Will this project involve land disturbance – including clearin (Less than 4/10th mile for a typical trail) <u>DNR Storm Water</u>	ng and grubbing – of 1 acre or more of land? r Contact List

Trail Project Detailed Description

Holyland Snowflyers are requesting annual funding for a 2.78 mile section of trail that is currently a club trail. This trail is a connector between a Holyland funded trail at Kiekhaefer Park in St Peter and a Fond du Lac Snowflyer funded trail. The trails meet at the Citgo gas station/Eden Grill parking lot in Peebles WI.

The trail segment is GPS measured at 2.78 miles and we are not requesting any trail development money for signs or bridges as we already have all the signs and are using existing farm field culverts at waterways.

This is a very busy trail that connects 2 funded trail systems and provides safe access to gas, food and a snowmobile dealership for snowmobiles traveling on the east side of Lake Winnebago.

New Trail Ranking and Certification Worksheet County: Found du Lac______Segment Name/Trail #: Kiek hoefer Park to Citgo Date of Application: 3-13-22 Miles Requested: 2.78______

Qualifications – All items in this worksheet must be completed for new miles request, and submitted with a copy of the Motorized Recreation Grant Application 8700-159 for each new trail. Each trail <u>must</u> be submitted separately. All items in this section must be <u>completed</u> for valid new trail maintenance funding request – incomplete applications will be denied.

Any rehabilitation funding requests should be included at this time on form 8700-159. Trails must be in the funded system for at least 10 years before they are eligible to receive rehab grants, so it is important to include rehabilitation needs now. (NR 50.09 (4) (g)

Gateways guestions: Provide justification for selection below. **1**. Trail provides primary access route through a county and connects with another county's trails. 7. Trail provides access from population centers to main access trail(s). 3. Trail supports a high volume of use. 4. Trail is separate from the road surface, marked and groomed as a snowmobile trail. Plowed roads do not qualify as a funded off-road trail. (s. 350.01 (16) and (17) Wis. Stats.) Provide GIS file (shapefile, etc) of county trail system with the requested trail segments included. Maps attached (All are Provide countywide trail system map (printed/PDF) with the requested trail segments identified. required) (Map should show how the requested new mile segment fits into the trail system, and what it connects to.) Provide aerial/topographical map (printed/PDF) for each segment. (Map should show a more detailed view of the trail, but still clear on trail location and connections). I certify that this trail meets or will meet all trail requirements in chs. 23 & 350, Wis. Stats. and ch. NR 50, Wis. Admin. Code 1. Minimum graded width for one-way trails is 6 feet and maximum 8 feet. 2. Minimum graded width for two-way trails is 10 feet and maximum 12 feet. 3. Minimum turning radius is 25 feet. 4. Minimum cleared height above trail is 10 feet. 5. Sustained grades and slopes will be a maximum of 25%. 6. Approved, fully reflectorized snowmobile signs must be used. 7. Snowmobile trails shall not be routed over bodies of water. If stream crossings make bridging necessary, bridges should be at least 8 feet wide. If the bridge is located on an abandoned railroad grade, the bridge shall be a minimum of 10 feet wide free from obstruction. Justification (Required) - Provide narrative description of the new trail with explanation for gateway qualification checked (#1, 2 or 3 above). #2, 3, 4 - This trail provides a safer alternative to traveling on Lake Winnebago for riders traveling on the east side of the lake. It provides access to gas, food, a local snowmobile dealer and a park and ride which is a popular trailhead for people to unload their sleds and begin their ride. It is also a connector between 2 funded trail systems. This is a wide farmland trail that is groomed with AAA-2 grooming units and is separate from any road surfaces other than road crossings.

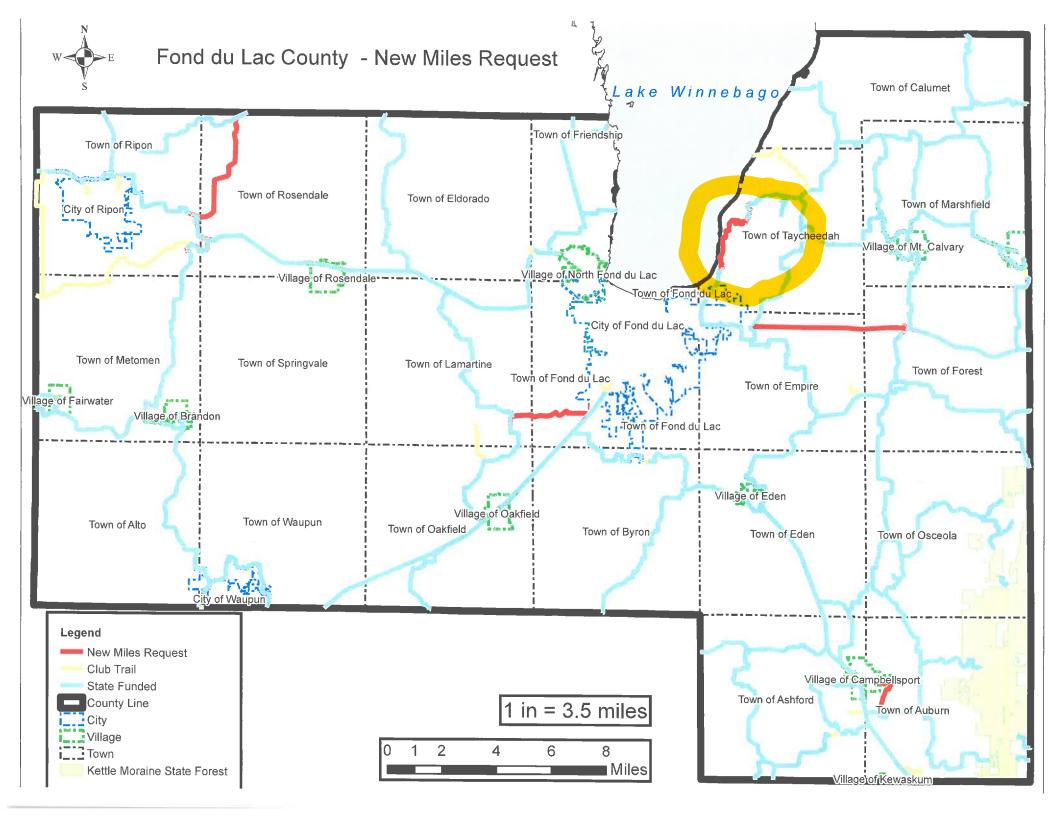
Water Crossings (Required) - Does the requested trail segment include any bridges, culverts or water crossings? If so, Describe. If not, indicate none. Bridge structures should be added to the county's snowmobile bridge inventory if not already included. This troil is had out to use Form culverts at waterway crossings that are existing. No bridges,

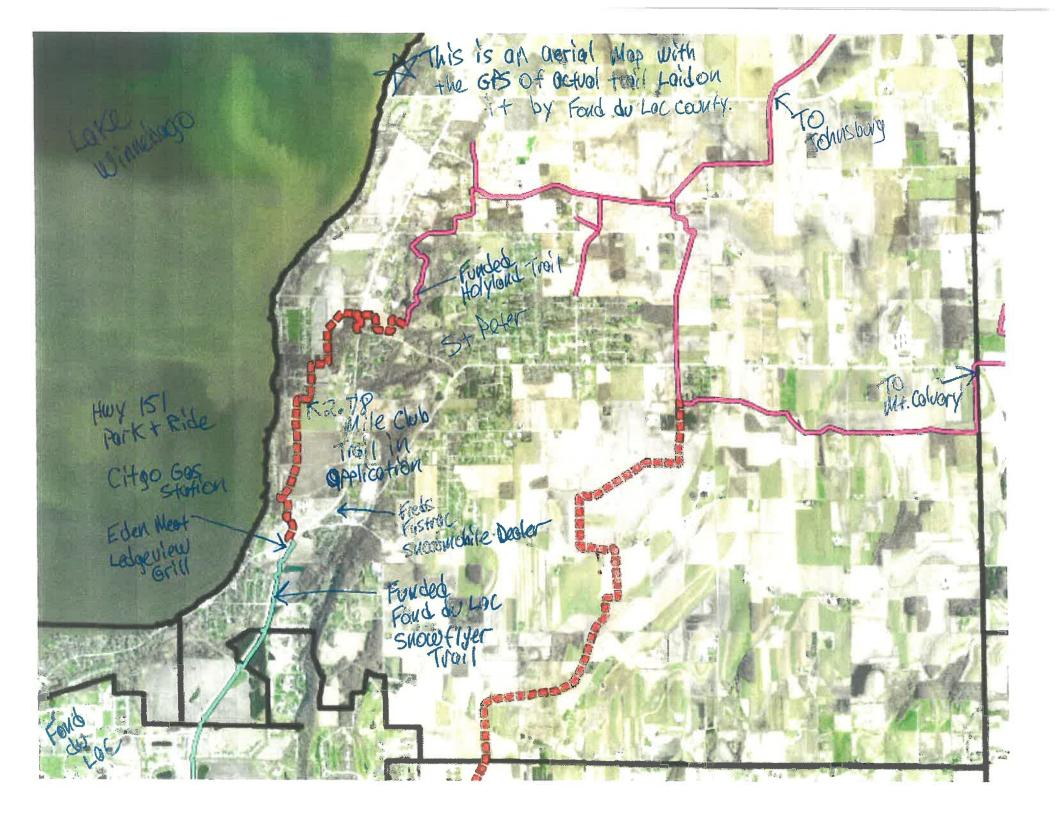
Ranking

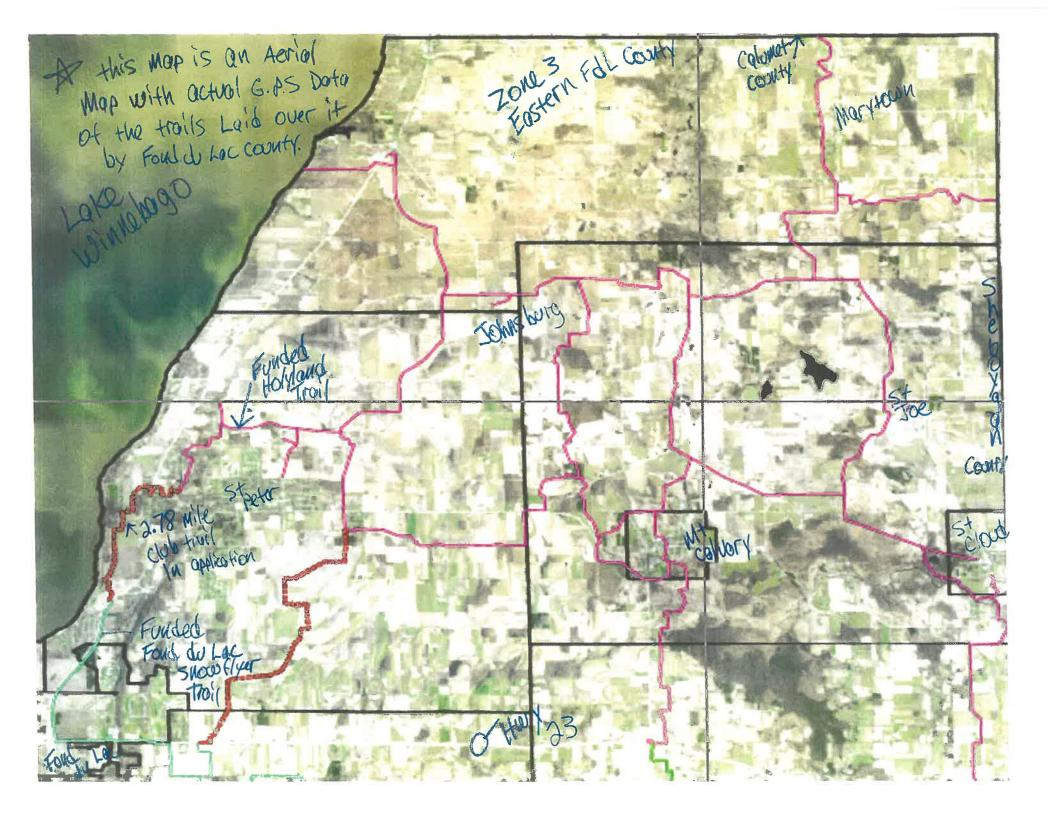
	Category	Possible Points	Actual Points
1.	Trail Longevity (If multiple scenarios along the trail, lowest point situation applies. County must provide copy of easements/LUAs with application if >0 pnts, if not on public land.)	Max po	oints: 3
	Trail segment is located on public land or private land with permanent deeded easement.	3	
	Trail segment on private lands with land-use agreement (LUA) of 10 years or more.	2	
i	Trail segment is on private lands with LUA of 5 to 9 years.	1	
	LUA of less than 5 years.	0	0
2.	Trail System (choose one)	Max po	oints: 3
	Trail segment connects directly to one or more neighboring county or state trails.	3	
	Trail closes a gap between two existing funded trail segments, or extends existing funded	2	2
ļ	trail 10 or more miles – excludes routes.		Ce_
	Trail segment is a part of the basic county trail system.	1	
	Trail is isolated and does not connect to the county trail system.	0	
3. Th	The trail segment is in the following area of mean annual snowfall Mean Snowfall Map per County (Source: Midwestern Climate Center)	Max po	oints: 3
	Greater than 60 inches	3	
	48 – 60 inches	2	
-	Less than 48 inches	1	
4.	The ratio of miles of trail to total square miles of land within the county:	Max po	ints: 3
	Snowmobile Trail Area Ratio per County		
	The ratio is within the grouping 01% - 30%	3	
	The ratio is within the grouping 31% - 40%	2	
	The ratio is within the grouping 41% - 50%	1	
	The ratio is in a grouping of over 50%	0	
5.	Trail segment will be groomed with the following equipment. (choose one)	Max po	
	Class A-1, A-2 includes AAA and AA	2	2
	Class A-3, A-4 includes AAA and AA	1	
	Class B or C	0	
6.	County snowmobile trail coordinator priority points. Note: County is allowed 2 points maximum for <u>ALL</u> trail segments submitted.	Мах ро	ints: 2
	High priority.	2	
	Medium priority.	1	
	No priority.	0	0
7.	Deductions if trail segment contains any of the following: (check all that apply)	Max dedu	
/.	New bridge, major bridge rehab or major trail rehab	-3	
	Trail segment is parallel (within 5 miles) to another funded segment	-3	-3
	Trail runs to a body of water. (no deduction for use of a bridge to cross)	-2	
I	(Maximum Points: 1		-1-

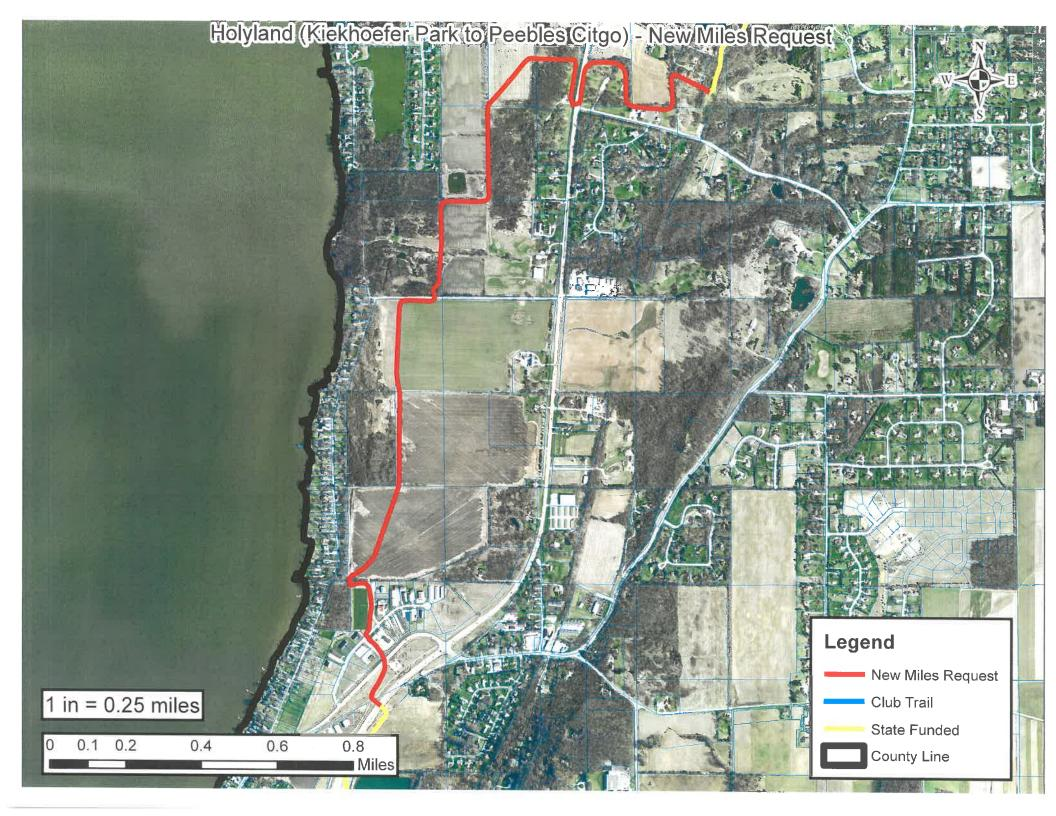
and all required attachments included prior to submittal. Incomplete applications will be denied. Holyland Snowflyers Kiekhoefer Park to Peebles Citgo and and Grill Ledgeview Grill

Last Updated March 2022









The trail in question closes a gap, but is also parallel to a RECENTLY funded trail to the east (not yet corrected in the GIS). The proposed segment also connects to services on the north and south, although they are also accessible through the currently funded trails.

