## NM-070 Dodge Astico

## **New Trail Ranking and Certification Worksheet**

County: Dodge
Date of Application: 04-11-22

Segment Name/Trail #: <u>Segment 6</u> Miles Requested: <u>.</u>5

Qualifications – All items in this worksheet must be completed for new miles request, and submitted with a copy of the Motorized Recreation Grant Application 8700-159 for each new trail. Each trail <u>must</u> be submitted separately. All items in this section must be <u>completed</u> for valid new trail maintenance funding request – incomplete applications will be denied.

Any rehabilitation funding requests should be included at this time on form 8700-159. Trails must be in the funded system for at least 10 years before they are eligible to receive rehab grants, so it is important to include rehabilitation needs now. (NR 50.09 (4) (g)

Gateways questions: Provide justification for selection below.									
<ol> <li>Trail provides primary access route through a county and connects with another county's trails.</li> </ol>									
<ol> <li>Trail provides access from population centers to main access trail(s).</li> </ol>									
3. Trail supports a high volume of use.									
4. Trail is separate from the road surface, marked and groomed as a snowmobile trail. Plowed roads do not									
qualify as a funded off-road trail. (s. 350.01 (16) and (17) Wis. Stats.)									
Maps attached <b>Provide GIS file (shapefile, etc) of county trail system with the requested trail segments included</b> .									
(All are									
required) Provide countywide trail system map (printed/PDF) with the requested trail segments identified.									
(Map should show how the requested new mile segment fits into the trail system, and what it									
connects to.)									
Provide aerial/topographical map (printed/PDF) for each segment. (Map should show a more									
detailed view of the trail, but still clear on trail location and connections).									
I certify that this trail meets or will meet all trail requirements in chs. 23 & 350, Wis. Stats. and ch. NR 50, Wis.									
Admin. Code									
1. Minimum graded width for one-way trails is 6 feet and maximum 8 feet.									
2. Minimum graded width for two-way trails is 10 feet and maximum 12 feet.									
3. Minimum turning radius is 25 feet.									
4. Minimum cleared height above trail is 10 feet.									
5. Sustained grades and slopes will be a maximum of 25%.									
6. Approved, fully reflectorized snowmobile signs must be used.									
7. Snowmobile trails shall not be routed over bodies of water. If stream crossings make bridging necessary,									
bridges should be at least 8 feet wide. If the bridge is located on an abandoned railroad grade, the bridge shall be									
a minimum of 10 feet wide free from obstruction.									
Justification ( <i>Required</i> ) – Provide narrative description of the new trail with explanation for gateway qualification									
checked (#1, 2 or 3 above).									
Please see attached.									

Water Crossings (*Required*) - Does the requested trail segment include any bridges, culverts or water crossings? If so, Describe. If not, indicate none. *Bridge structures should be added to the county's snowmobile bridge inventory if not already included.* 

None

## Ranking

	Category	Possible Points	Actual Points	
1.	Trail Longevity (If multiple scenarios along the trail, lowest point situation applies. County must provide copy of easements/LUAs with application if >0 pnts, if not on public land.)	Max points: 3		
	Trail segment is located on public land or private land with permanent deeded easement.	3		
	Trail segment on private lands with land-use agreement (LUA) of 10 years or more.	2	2 *	
	Trail segment is on private lands with LUA of 5 to 9 years.	1		
	LUA of less than 5 years.	0		
2.	Trail System (choose one)	Max points: 3		
	Trail segment connects directly to one or more neighboring county or state trails.	3		
	Trail closes a gap between two existing funded trail segments, <i>or</i> extends existing funded trail 10 or more miles – excludes routes.	2		
	Trail segment is a part of the basic county trail system.	1	1	
	Trail is isolated and does not connect to the county trail system.	0		
3.	The trail segment is in the following area of mean annual snowfall <u>Mean Snowfall Map per County</u> (Source: Midwestern Climate Center)	Max points: 3		
	Greater than 60 inches	3		
	48 – 60 inches	2		
	Less than 48 inches	1	1	
4.	The ratio of miles of trail to total square miles of land within the county: Snowmobile Trail Area Ratio per County	Max points: 3		
	The ratio is within the grouping 01% - 30%	3		
	The ratio is within the grouping 31% - 40%	2		
	The ratio is within the grouping 41% - 50%	1	1	
	The ratio is in a grouping of over 50%	0		
5.	Trail segment will be groomed with the following equipment. (choose one)	Max po	ints: 2	
	Class A-1, A-2 includes AAA and AA	2		
	Class A-3, A-4 includes AAA and AA	1	1	
	Class B or C	0		
6.	County snowmobile trail coordinator priority points. Note: County is allowed 2 points maximum for <u>ALL</u> trail segments submitted.	Max points: 2		
	High priority.	2		
	Medium priority.	1		
	No priority.	0	0	
7.	Deductions if trail segment contains any of the following: (check all that apply)	Max deduction: -8		
1	New bridge, major bridge rehab or major trail rehab	-3		
-	Trail segment is parallel (within 5 miles) to another funded segment	-3		
	Trail runs to a body of water. (no deduction for use of a bridge to cross)	-2		

Please verify that all sections of this form have been completed,

and all required attachments included prior to submittal. Incomplete applications will be denied.

Last Updated March 2022

## **Astico Spur Trail**

This trail is currently a club trail for the Lowell Trackmasters Snowmobile Club, a member of the Dodge County Association of Snowmobile Clubs. This trail is a spur trail off the Astico Trail, a funded trail in Dodge County Trail System, and directly connects to a funded trail in Columbia County. This trail receives a high volume of use and provides access to food, beverage and restroom facilities. This trail will be groomed with a Class AAA3 groomer and equipment. There are no water or bridge crossing for this trail. There is also no ditch/road running.

## State of Wisconsin Department of Natural Resources

## Certification of Snowmobile Trail Verbal Easements, Leases or Permits

Form 8700-094

(R 1/14)

Name of County			Name of Trail						
Dodge			Astico Spur Trail						
Permit No.	Owner/Person Authorized to Grant Permit	Address of Owner	Legal Description	Rods Per Lease	Amount to be Paid	Duration of Permit (Minimum of Dec. 31-Mar 31)	Date Owner Contacted	County Rep. Authorized to Obtain Easements or Permits	
	Daniel Quamme	N3804 County Road T	10N-13E (15) #014-1013-1543-006	100	N/A	10 year easement	03-08-22	Jason Roy	
L			Signature of County Representative				Date		
Carto -						04-11-22			
State of Wisconsin									
County of:Dodge )									
the State of stated and f	Wisconsin, knowr or the purposed th	· · ·	son described in the foregoing	e Unders instrumer	igned officer, p at, and acknowl	ersonally appeared _ ledged that he execute	d the same i	<u>E. Roy</u> of in the capacity therein	



(SEAL)

Notary Public Dage County

My Commission (18) (Expires) 10-3-2025

## State of Wisconsin Department of Natural Resources

## Certification of Snowmobile Trail Verbal Easements, Leases or Permits

Form 8700-094

(R 1/14)

Name of County			Name of Trail					
Dodge			Astico Spur Trail					
Permit No.	Owner/Person Authorized to Grant Permit	Address of Owner	Legal Description	Rods Per Lease	Amount to be Paid	Duration of Permit (Minimum of Dec. 31-Mar 31)	Date Owner Contacted	County Rep. Authorized to Obtain Easements or Permits
	Haseprop, LLC. Larry Haseman	N3816 County Hwy T Columbus, WI 53925 N4242 Oak Grove Dr Columbus, WI 53925	10N-13E (15) #014-1013-1542-001	30	N/A	10 year easement	03-08-22	Jason Roy
			Signature of County Representative				Date 04-11-22	
State of Wisconsin ) ) ) ss.								
County of:Dodge)								
On this the day of day of day of 20, 22, the Undersigned officer, personally appeared <u>Jason E</u> , Roy of the State of Wisconsin, known to me to be the person described in the foregoing instrument, and acknowledged that he executed the same in the capacity therein stated and for the purposed therein contained.								

In witness whereof I hereunto set my hand and official seal.

þ

**JENNIFER** 

A. SCHMID

11118181818

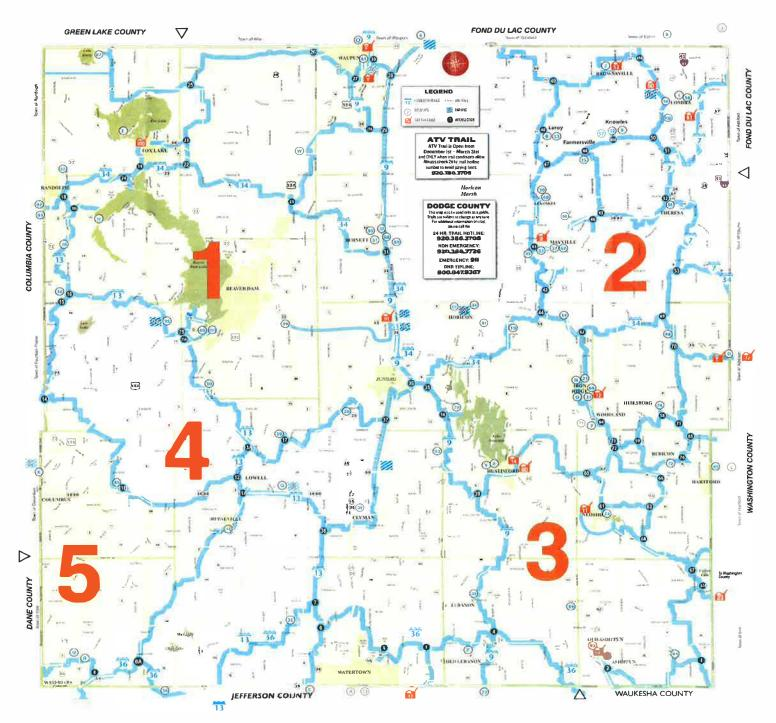
hmidt Notary Public

County My Commission (19) (Expires) \_10 - 3-3025

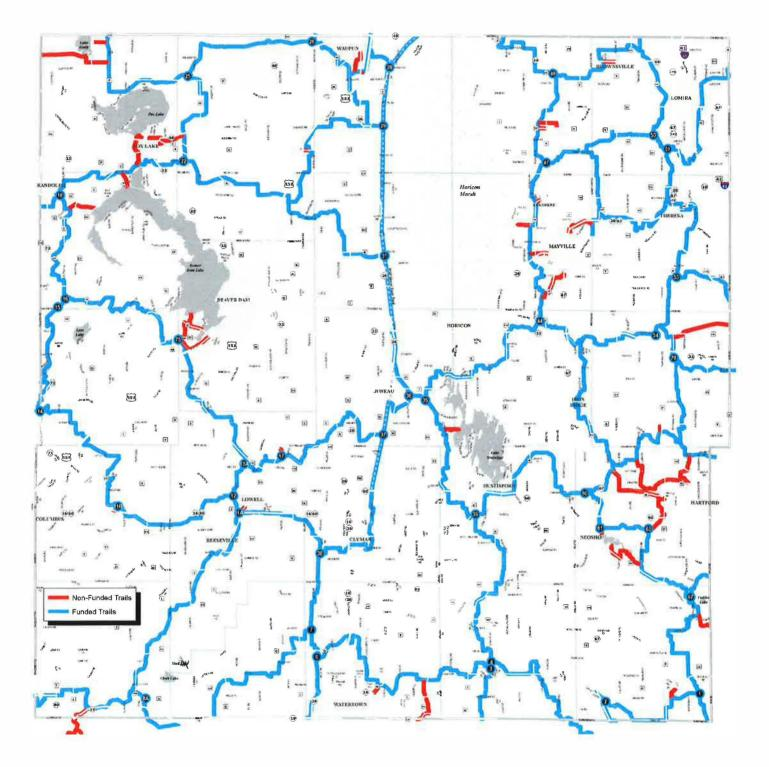
(SEAL)

ASTER COLORA

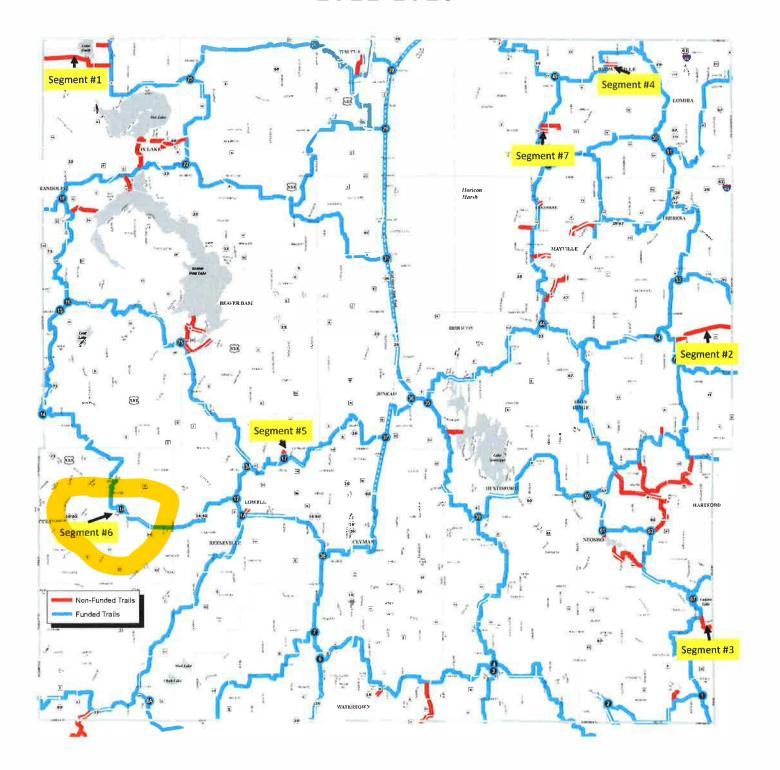
# Dodge County Snowmobile Map 2021-2024



## Dodge County Snowmobile Map Funded/Non-Funded 2022-2023



## Dodge County Snowmobile Map Funded/Non-Funded 2022-2023



## **ELBA**

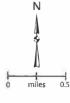


## T.10N. - R.13E.

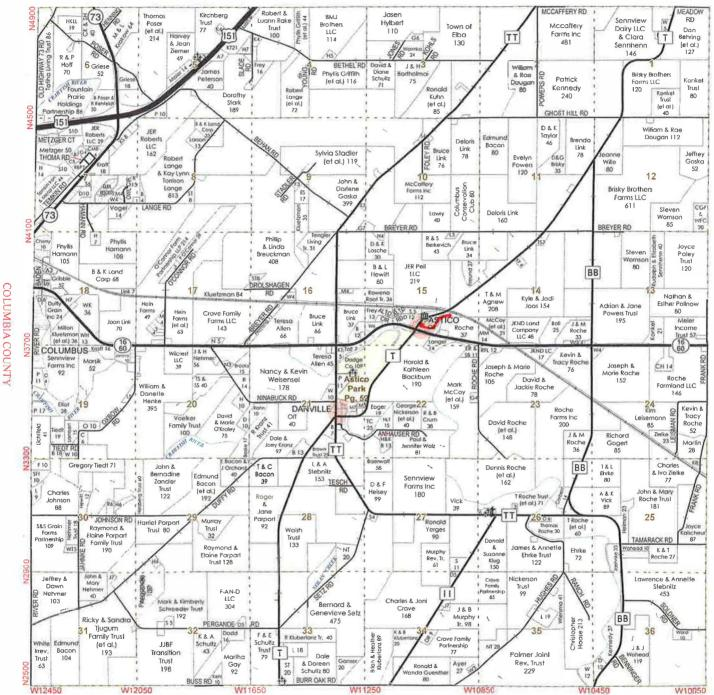
Ľ

(N) Page 28

See LOWELL



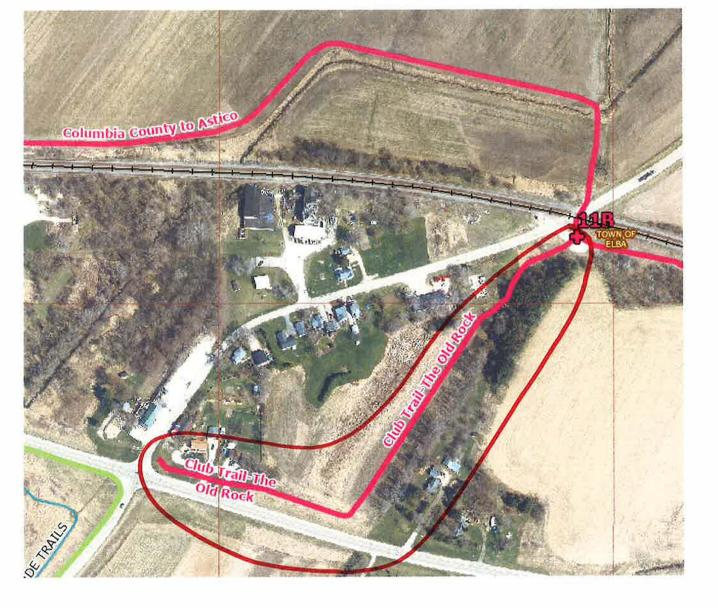




### See PORTLAND Page 31



The maps and acreages presented are representation intended to be a general reference to the public. They are not intended for tegal, survey, or other related uses, and are advisory only Dodge County assumes no liability for any use or misuse of this information. For the full disclaimer please see page 1.





## General Urbanized Roads

- Soils Airport Ordinance 3-Mile Buffer
  - Sewer Service Areas Highly Developed Shoreline Elevation Contours
- WI Historical Society Historic Structures Archaeological Sites
- Survey Areas
  - Non-Metallic Mining
  - Active Mining Area Approved Mining Area
    - Mine Property Boundaries

## Floodplain / Wetland

FE MA Flood plain/Storage/Dam Shadow DNR Wetland Areas/Points

## Shoreland Zoning

Shoreland Zoning Buffer Lakes/Ponds/Sloughs Rivers/Streams/Creeks

County Zoning Planned Unit Development Hartford Extraterritorial General Agricultural Prime Agricultural One Family Residential Two Family Residentia Multi-Family Residential

### General Commercial Extensive Commercial Light In dustrial Industrial Waterbody ROW/City/Village

Date: 2/24/2022



- Urbanized Roads Soils
- Airport Ordinance 3-Mile Buffer .... Sewer Service Areas
  - Highly Developed Shoreline Elevation Contours
- Historic Structures • Archaeological Sites Survey Areas
  - Non-Metallic Mining Active Mining Area Approved Mining Area
    - Mine Property Boundaries
- FEMA Floodplain/Storage/Dam Shadow ٢ DNR Wetland Areas/Points
- Shoreland Zoning Shoreland Zoning Buffer Lakes/Ponds/Sloughs Rivers/Streams/Creeks
- Planned Unit Development Hartford Extraterritorial General Agricultural Prime Agricultural One Family Residential Two Family Residential Multi-Family Residentia
- General Commercial Extensive Commercial Light In dustrial Industrial Waterbody ROW/City/Village
  - Date: 2/24/2022



## General Urbanized Roads Soils Airport Ordinance 3-Mile Buffer

- Sewer Service Areas Highly Developed Shoreline Elevation Contours
- WI Historical Society
   Historic Structures Archaeological Sites
- Survey Areas
- Non-Metallic Mining Active Mining Area Approved Mining Area
- Mine Property Boundaries

## Floodplain / Wetland

FEMA Floodplain/Storage/Dam Shadow ۲ DNR Wetland Areas/Points

## Shoreland Zoning

Shoreland Zoning Buffer Lakes/Ponds/Sloughs Rivers/Streams/Creeks

County Zoning Planned Unit Development Hartford Extraterritorial General Agricultural Prime A gricultural One Family Residential Two Family Residential Multi-Family Residential

## General Commercial Extensive Commercial Light Industrial Industrial Wate rbody ROW/City/Village

Date: 2/24/2022