NM-060 Winnebago C11

New Trail Ranking and Certification Worksheet

County:Winnebago	Segn	nent Name/Trail #: _	_C11	
Date of Application:	3/24/2022	Miles Requested:	6.9	

Qualifications – All items in this worksheet must be completed for new miles request, and submitted with a copy of the Motorized Recreation Grant Application 8700-159 for each new trail. Each trail <u>must</u> be submitted separately. All items in this section must be <u>completed</u> for valid new trail maintenance funding request – incomplete applications will be denied.

Any rehabilitation funding requests should be included at this time on form 8700-159. Trails must be in the funded system for at least 10 years before they are eligible to receive rehab grants, so it is important to include rehabilitation needs now. (NR 50.09 (4) (g)

Gateways quest	ions: Provide justification for selection below.
☐ 1. Trail p	rovides primary access route through a county and connects with another county's trails.
2. Trail p	rovides access from population centers to main access trail(s).
3. Trail s	upports a high volume of use.
4. Trail is	separate from the road surface, marked and groomed as a snowmobile trail. Plowed roads do not
qualif	as a funded off-road trail. (s. 350.01 (16) and (17) Wis. Stats.)
Maps attached	Provide GIS file (shapefile, etc) of county trail system with the requested trail segments included.
(All are	
required)	Provide countywide trail system map (printed/PDF) with the requested trail segments identified.
	(Map should show how the requested new mile segment fits into the trail system, and what it connects to.)
	Provide aerial/topographical map (printed/PDF) for each segment. (Map should show a more detailed view of the trail, but still clear on trail location and connections).

- I certify that this trail meets or will meet all trail requirements in chs. 23 & 350, Wis. Stats. and ch. NR 50, Wis. Admin. Code
 - 1. Minimum graded width for one-way trails is 6 feet and maximum 8 feet.
 - 2. Minimum graded width for two-way trails is 10 feet and maximum 12 feet.
 - 3. Minimum turning radius is 25 feet.
 - 4. Minimum cleared height above trail is 10 feet.
 - 5. Sustained grades and slopes will be a maximum of 25%.
 - 6. Approved, fully reflectorized snowmobile signs must be used.
 - 7. Snowmobile trails shall not be routed over bodies of water. If stream crossings make bridging necessary, bridges should be at least 8 feet wide. If the bridge is located on an abandoned railroad grade, the bridge shall be a minimum of 10 feet wide free from obstruction.

Justification (*Required*) – Provide narrative description of the new trail with explanation for gateway qualification checked (#1, 2 or 3 above).

Winnebago County requests maintenance funds for an additional 6.9 miles of snowmobile trail between intersections 12, 13, and 18, represented as C11 on the official Winnebago county snowmobile trail map. This trail has been maintained by the Springbrook Pit Stoppers and Waukau Driftskippers snowmobile clubs since 1976. This trail provides an additional loop north of corridor 7. This loop routes on the southeast edge of Omro WI to provide access to the county trail system for both the Omro area and the west side of Oshkosh. This trail closes a gap in the funded trail system for these residents and provides greater access for this population to access the county trail system.

New housing continues to develop in the area north of Highway 21 between Oshkosh and Omro. The city of Omro continues to expand to the east. A new Kwik Trip has been built on the east side of Omro. The housing development between Oshkosh and Omro includes larger homes on larger lots. Many of these homeowners have more disposable income to spend on recreation, including snowmobiles.

The Springbrook Pit Stoppers Snowmobile club currently has no state funded trail it maintains. All trail maintenance is funded by fundraising efforts. If this section of trail were funded this would free up additional funds to expand the trail system between Oshkosh and Omro

Development funds are not required. This trail already meets the requirements of the snowmobile grant program.

*NOTE – A 1.5 mile stretch of trail is traced-out in green just to the north of the proposed trail on the attached Locator Map. Be aware that that particular section of trail is a club trail and not a state funded route as the key would suggest.

Water Crossings (*Required*) - Does the requested trail segment include any bridges, culverts or water crossings? If so, Describe. If not, indicate none. *Bridge structures should be added to the county's snowmobile bridge inventory if not already included*.

Yes, Spring Brook runs through a culvert that the trail crosses over.

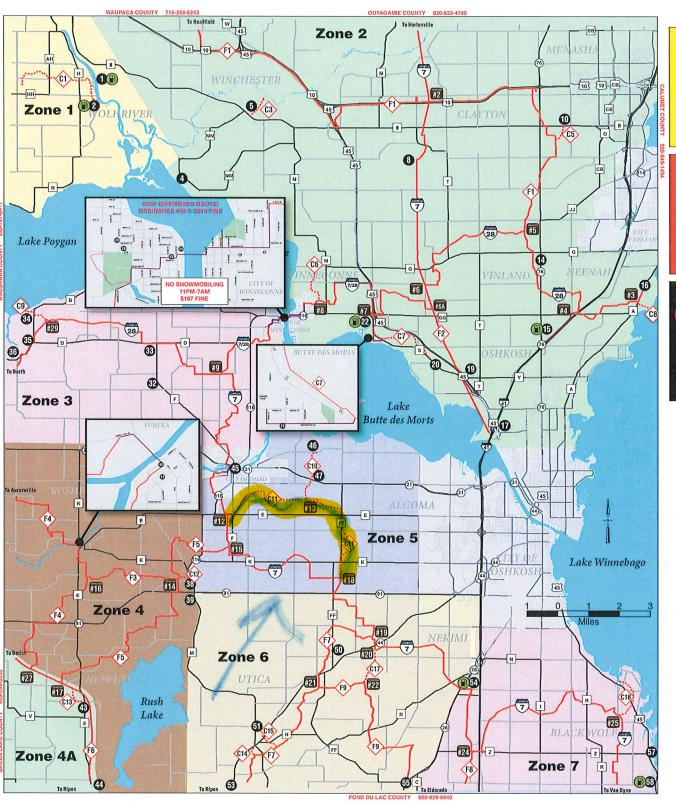
Ranking

	Category	Possible Points	Actual Points	
1.	Trail Longevity (If multiple scenarios along the trail, lowest point situation applies. County must provide copy of easements/LUAs with application if >0 pnts, if not on public land.)		Max points: 3	
	Trail segment is located on public land or private land with permanent deeded easement.	3		
	Trail segment on private lands with land-use agreement (LUA) of 10 years or more.	2		
	Trail segment is on private lands with LUA of 5 to 9 years.	1		
	LUA of less than 5 years.	0	0	
2.	Trail System (choose one)	Max points: 3		
	Trail segment connects <u>directly</u> to one or more neighboring county or state trails.	3		
	Trail closes a gap between two existing funded trail segments, or extends existing funded	2	XX	
	trail 10 or more miles – excludes routes.			
	Trail segment is a part of the basic county trail system.	1	1	
	Trail is isolated and does not connect to the county trail system.	0		
3.	The trail segment is in the following area of mean annual snowfall Mean Snowfall Map per County (Source: Midwestern Climate Center)	Max po	oints: 3	
	Greater than 60 inches	3		
	48 – 60 inches	2		
	Less than 48 inches	1	1	
4.	The ratio of miles of trail to total square miles of land within the county: Snowmobile Trail Area Ratio per County		Max points: 3	
	The ratio is within the grouping 01% - 30%	3		
	The ratio is within the grouping 31% - 40%	2	2	
	The ratio is within the grouping 41% - 50%	1		
	The ratio is in a grouping of over 50%	0		

5.	Trail segment will be groomed with the following equipment. (choose one) Max po		ints: 2
	Class A-1, A-2 includes AAA and AA	2	2
	Class A-3, A-4 includes AAA and AA	1	
	Class B or C	0	
6.	County snowmobile trail coordinator priority points.	Max points: 2	ints: 2
	Note: County is allowed 2 points maximum for <u>ALL</u> trail segments submitted.		/IIIC3. Z
	High priority.	2	2
	Medium priority.	1	
	No priority.	0	
7.	Deductions if trail segment contains any of the following: (check all that apply)	Max deduction: -8	
	New bridge, major bridge rehab or major trail rehab	-3	
	Trail segment is parallel (within 5 miles) to another funded segment	-3	-3
	Trail runs to a body of water. (no deduction for use of a bridge to cross)	-2	
	(Maximum Points: 16) TOTAL		
Please verify that all sections of this form have been completed,			5

Please verify that all sections of this form have been completed,

and all required attachments included prior to submittal. Incomplete applications will be denied.



WINNEBAGO **COUNTY DOES NOT ALLOW ATV/ UTV USAGE ON** SNOWMOBILE TRAILS. PLEASE STAY ON MARKED ROAD ROUTES.

USE EXTREME CAUTION ON ALL LAKES, STREAMS AND RIVERS. **SELF-FUNDED AND CORRIDOR TRAILS DO NOT CROSS** WATERWAYS.

LEGEND

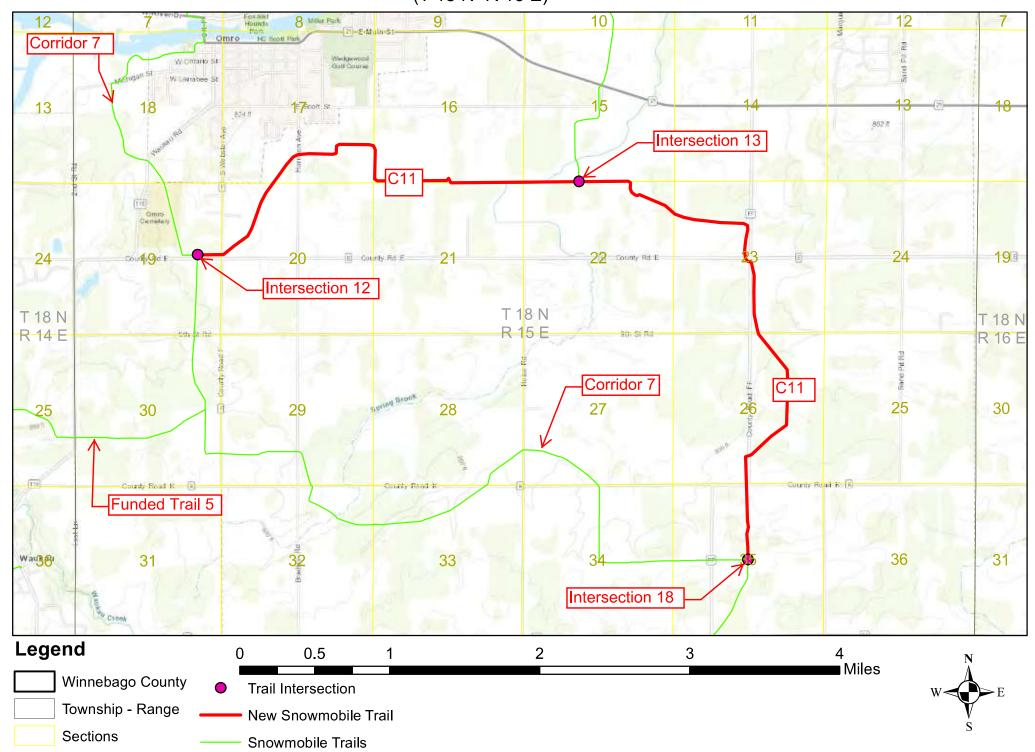
Snowmobile Trails

- ... CLUB TRAIL
- ROAD ROUTES
- STATE FUNDED TRAILS
- INTERSECTION ON SNOWMOBILE TRAIL
- NORTH-SOUTH CORRIDOR TRAIL

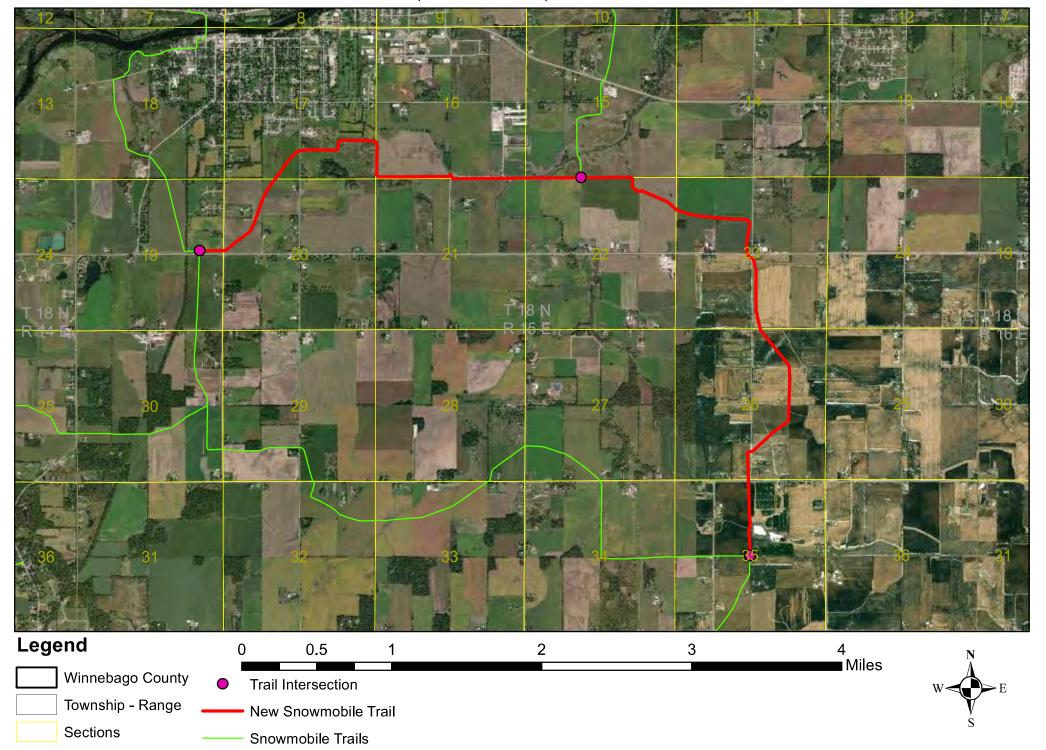


Every effort was made to make this map complete and accurate, but we advise you to acquaint yourself with the area before you go snowmobiling.

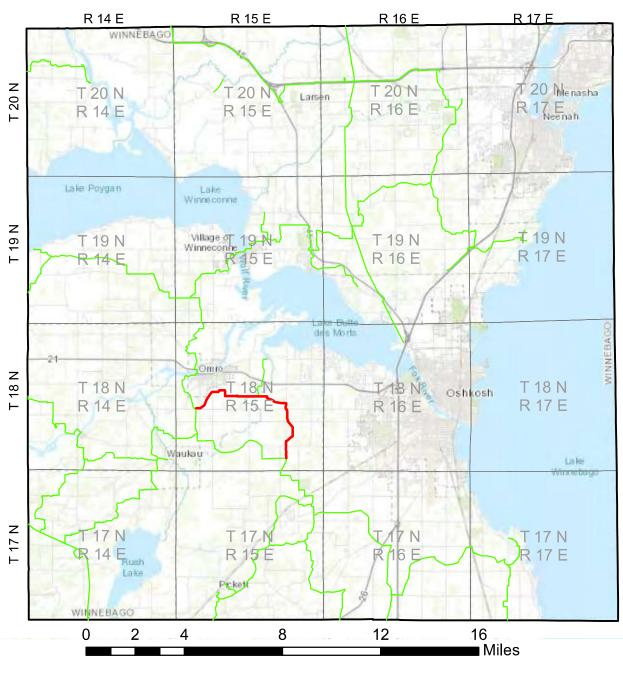
Winnebago County: New Trail Detail Map (T 18 N R 15 E)



Winnebago County: New Trail Detail Map



Winnebago County: New Trail Locator Map



Legend

Winnebago County —— New Snowmobile Trail

Township - Range ——— Snowmobile Trails



Winnebago County: New Trail Detail Map

