#### NM-040 Monroe Trail 28

### **New Trail Ranking and Certification Worksheet**

County: Monroe Segment Name/Trail #: Trail 28
Date of Application: 3/17/2022 Miles Requested: 9.1

Qualifications – All items in this worksheet must be completed for new miles request, and submitted with a copy of the Motorized Recreation Grant Application 8700-159 for each new trail. Each trail <u>must</u> be submitted separately. All items in this section must be <u>completed</u> for valid new trail maintenance funding request – incomplete applications will be denied.

Any rehabilitation funding requests should be included at this time on form 8700-159. Trails must be in the funded system for at least 10 years before they are eligible to receive rehab grants, so it is important to include rehabilitation needs now. (NR 50.09 (4) (g)

Gateways quest	ions: Provide justification for selection below.				
1. Trail p	provides primary access route through a county and connects with another county's trails.				
2. Trail p	provides access from population centers to main access trail(s).				
3. Trail supports a high volume of use.					
4. Traili	s separate from the road surface, marked and groomed as a snowmobile trail. Plowed roads do not				
qualify as a funded off-road trail. (s. 350.01 (16) and (17) Wis. Stats.)					
Maps attached	Provide GIS file (shapefile, etc) of county trail system with the requested trail segments included.				
(All are					
required)	Provide countywide trail system map (printed/PDF) with the requested trail segments identified.				
	(Map should show how the requested new mile segment fits into the trail system, and what it				
	connects to.)				
	Provide aerial/topographical map (printed/PDF) for each segment. (Map should show a more				
	detailed view of the trail, but still clear on trail location and connections).				
	this trail meets or will meet all trail requirements in chs. 23 & 350, Wis. Stats. and ch. NR 50, Wis.				
Admin. Code					
1. Minimum graded width for one-way trails is 6 feet and maximum 8 feet.					
2. Minimum graded width for two-way trails is 10 feet and maximum 12 feet.					
3. Minimum turning radius is 25 feet.					
4. Minimum cleared height above trail is 10 feet.					
5. Sustained grades and slopes will be a maximum of 25%.					
6. Approved, fully reflectorized snowmobile signs must be used.					
7. Snowmobile trails shall not be routed over bodies of water. If stream crossings make bridging necessary,					
bridges should be at least 8 feet wide. If the bridge is located on an abandoned railroad grade, the bridge shall be					
a minimum	a minimum of 10 feet wide free from obstruction.				
Justification (Re	quired) – Provide narrative description of the new trail with explanation for gateway qualification				
checked (#1, 2 c					
Trail 28 is beautiful ride through the valleys and ridges of unglaciated Wisconsin. This trail connects Leon (Trail 32) to					
	4) which connects southern Monroe County to La Crosse County (Middle Ridge, Newberg Corners, St.				
	Trail 34 connects La Crosse County to Cashton and to one of our main North/South trails (Corridor				
27). Trail 32 is also an interconnecting trail to Corridor 27 and to Sparta. Trail 60 is a secluded trail that travels					
through forests and fields with minimal interactions with roads. There are 6 road crossings total; located and the					
ends of the trail.					

<u>Section 1 Explanation:</u> This trail has been in existence for over 15 years; in my opinion that deserves 2 points. Private landowners are reluctant so sign any long term agreements.

<u>Section 7 Explanation:</u> I did not deduct 3 points in this section due to the fact that this trail is less than 5 miles from trail 35. My justification for not deducting points is because the nearest north/south trail in La Crosse County is 13 miles west of this trail. A large void of trails (92 square miles) exists in eastern La Crosse County and western Monroe County. As the Snowmobile Council is reviewing this application I urge them to review the attached map of La Crosse County Snowmobile Trails.

Water Crossings (*Required*) - Does the requested trail segment include any bridges, culverts or water crossings? If so, Describe. If not, indicate none. *Bridge structures should be added to the county's snowmobile bridge inventory if not already included*.

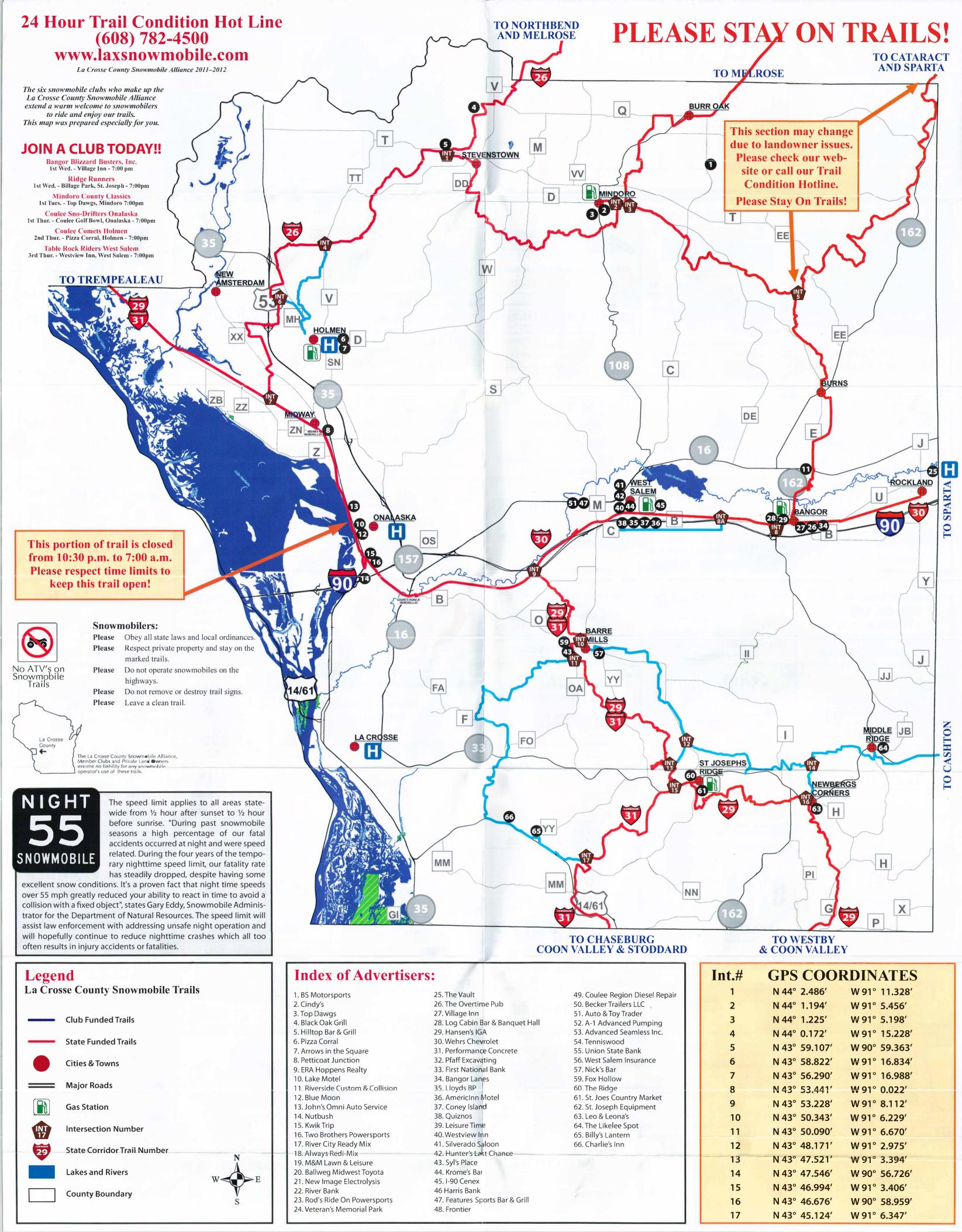
One Culvert: Crosses a drainage ditch in a farm field. The ditch is dry most of the year. One bridge: The trail uses the County Hwy XX bridge to cross the Little La Crosse River.

#### Ranking

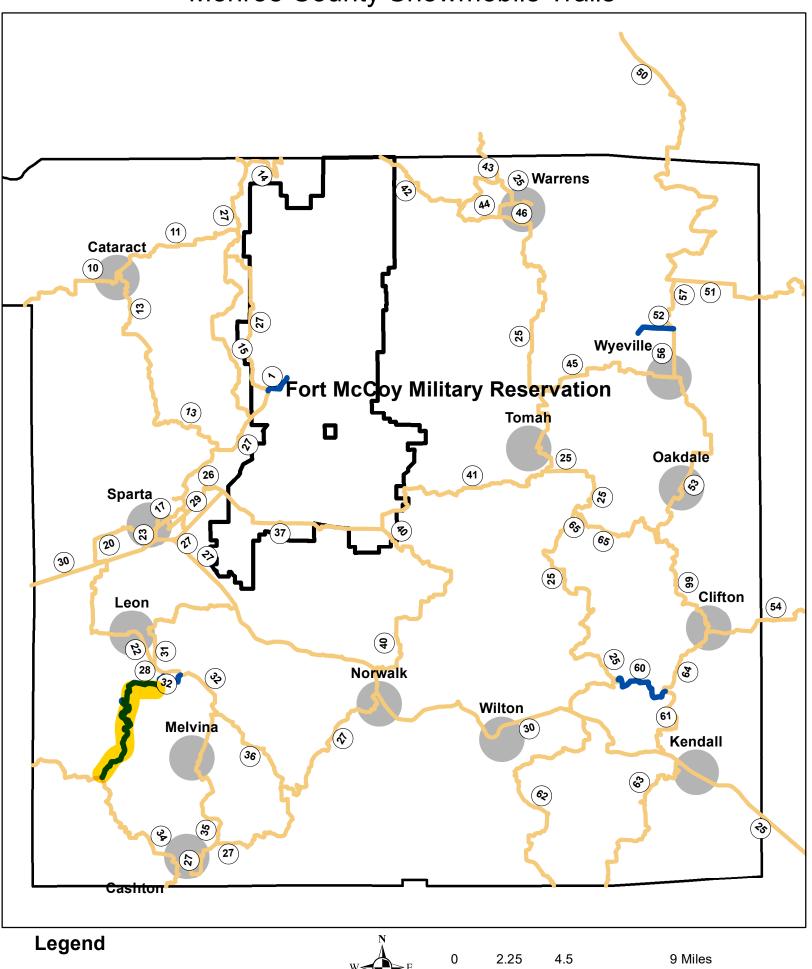
	Category	Possible Points	Actual Points	
1.	Trail Longevity (If multiple scenarios along the trail, lowest point situation applies. County must provide copy of easements/LUAs with application if >0 pnts, if not on public land.)		Max points: 3	
	Trail segment is located on public land or private land with permanent deeded easement.	3		
	Trail segment on private lands with land-use agreement (LUA) of 10 years or more.	2	2	
	Trail segment is on private lands with LUA of 5 to 9 years.	1		
	LUA of less than 5 years.	0		
2.	Trail System (choose one)	Max points: 3		
	Trail segment connects directly to one or more neighboring county or state trails.	3		
	Trail closes a gap between two existing funded trail segments, <i>or</i> extends existing funded trail 10 or more miles – excludes routes.	2	XXX	
	Trail segment is a part of the basic county trail system.	1	1	
	Trail is isolated and does not connect to the county trail system.	0		
3.	The trail segment is in the following area of mean annual snowfall  Mean Snowfall Map per County (Source: Midwestern Climate Center)	Max points: 3		
	Greater than 60 inches	3		
	48 – 60 inches	2		
	Less than 48 inches	1	1	
4.	The ratio of miles of trail to total square miles of land within the county:  Snowmobile Trail Area Ratio per County	Max points: 3		
	The ratio is within the grouping 01% - 30%	3		
	The ratio is within the grouping 31% - 40%	2	2	
	The ratio is within the grouping 41% - 50%	1		
	The ratio is in a grouping of over 50%	0		
5.	rail segment will be groomed with the following equipment. (choose one)		Max points: 2	
	Class A-1, A-2 includes AAA and AA	2		
	Class A-3, A-4 includes AAA and AA	1	1	
	Class B or C	0		
6.	County snowmobile trail coordinator priority points.  Note: County is allowed 2 points maximum for ALL trail segments submitted.	Max points: 2		
	High priority.	2	2	

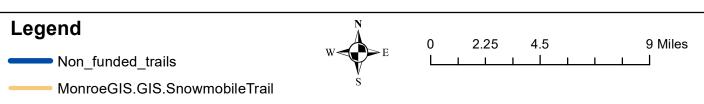
	Medium priority.	1		
	No priority.	0		
7.	Deductions if trail segment contains any of the following: (check all that apply)	Max dedu	duction: -8	
	New bridge, major bridge rehab or major trail rehab	-3		
	Trail segment is parallel (within 5 miles) to another funded segment	-3		
	Trail runs to a body of water. (no deduction for use of a bridge to cross)	-2		
	(Maximum Poin	(Maximum Points: 16) TOTAL		

Please verify that all sections of this form have been completed, and all required attachments included prior to submittal. Incomplete applications will be denied.

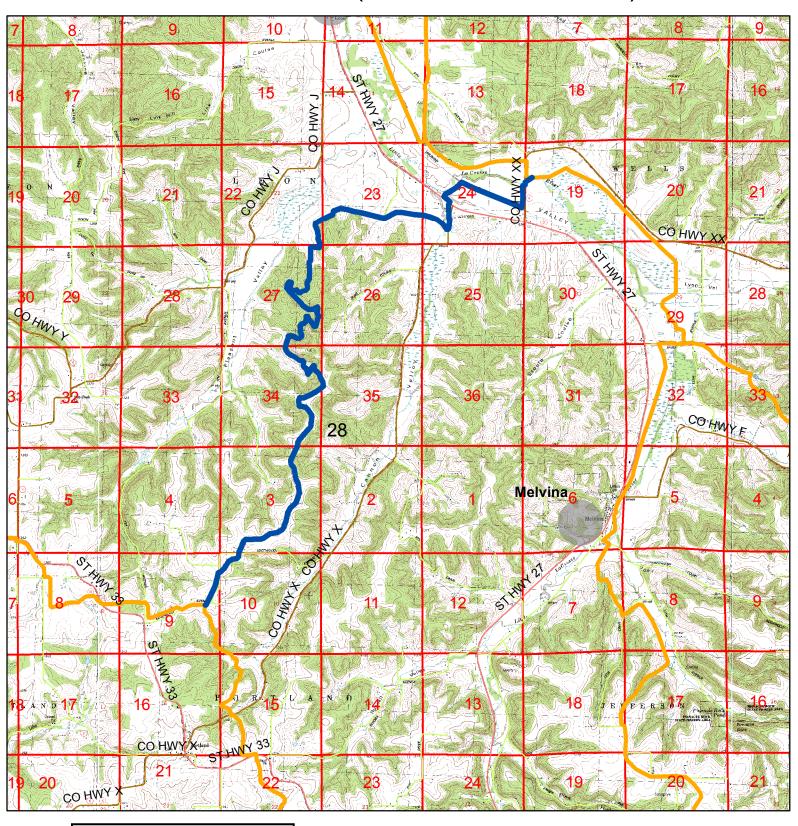


## Monroe County Snowmobile Trails






## Trail 28 - Leon to Portland Twn of Leon (T16N R4W, S23, 24, 27, 34, 35) Twn of Portland (T15N R4W, S3, 9, 10)







# Trail 28 - Leon to Portland Twn of Leon (T16N R4W, S23, 24, 27, 34, 35) Twn of Portland (T15N R4W, S3, 9, 10)

