## NM-031 Racine

## **New Trail Ranking and Certification Worksheet**

County: Racine County Segment Name: Burlington Sno-Snoopers Browns Lake S / White River Trail

Date of Application: 4/15/2022 Miles Requested: .73

Qualifications – All items in this worksheet must be completed for new miles request, and submitted with a copy of the Motorized Recreation Grant Application 8700-159 for each new trail. Each trail <u>must</u> be submitted separately. All items in this section must be <u>completed</u> for valid new trail maintenance funding request – incomplete applications will be denied.

Any rehabilitation funding requests should be included at this time on form 8700-159. Trails must be in the funded system for at least 10 years before they are eligible to receive rehab grants, so it is important to include rehabilitation needs now. (NR 50.09 (4) (g)

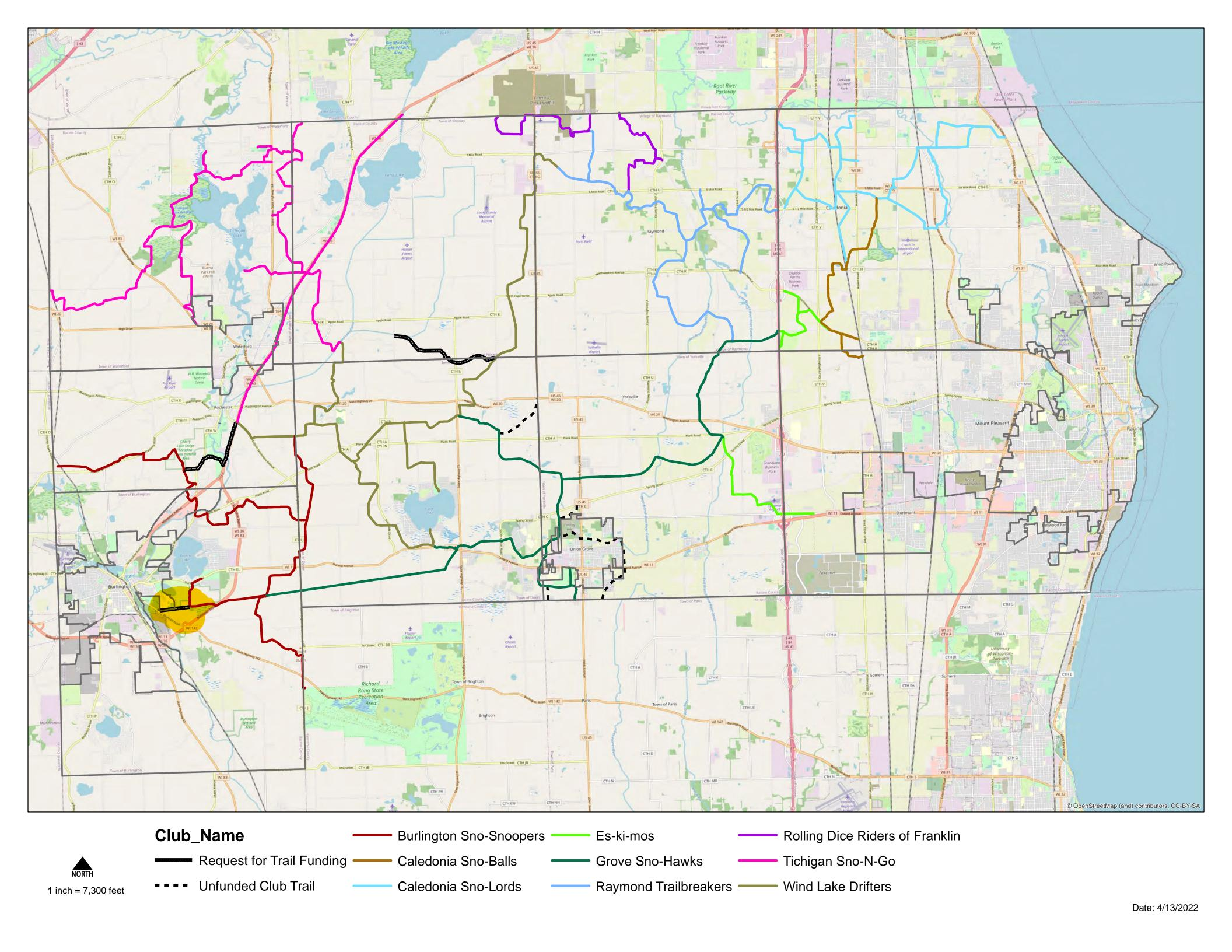
Gateways questions: Provide justification for selection below.					
□ 1. Trail provides primary access route through a county and connects with another county's trails.					
	2. Trail provides access from population centers to main access trail(s).				
3. Trail supp	ports a high volume of use.				
4. Trail is se	eparate from the road surface, marked and groomed as a snowmobile trail. Plowed roads do not				
qualify as	s a funded off-road trail. (s. 350.01 (16) and (17) Wis. Stats.)				
Maps attached	Provide GIS file (shapefile, etc) of county trail system with the requested trail segments included.				
(All are					
required)	Provide countywide trail system map (printed/PDF) with the requested trail segments identified.				
	(Map should show how the requested new mile segment fits into the trail system, and what it				
	connects to.)				
_					
	Provide aerial/topographical map (printed/PDF) for each segment. (Map should show a more				
	detailed view of the trail, but still clear on trail location and connections).				
I certify that this trail meets or will meet all trail requirements in chs. 23 & 350, Wis. Stats. and ch. NR 50, Wis.					
Admin. Code					
_	raded width for one-way trails is 6 feet and maximum 8 feet.				
2. Minimum graded width for two-way trails is 10 feet and maximum 12 feet.					
3. Minimum turning radius is 25 feet.					
4. Minimum cleared height above trail is 10 feet.					
5. Sustained grades and slopes will be a maximum of 25%.					
6. Approved, fully reflectorized snowmobile signs must be used.					
7. Snowmobile trails shall not be routed over bodies of water. If stream crossings make bridging necessary,					
bridges should be at least 8 feet wide. If the bridge is located on an abandoned railroad grade, the bridge shall be					
a minimum of	10 feet wide free from obstruction.				
Justification (Requi	ired) – Provide narrative description of the new trail with explanation for gateway qualification				
checked (#1, 2 or 3					
, .					
This section of trail is part of the White River Trail. It connects the Town of Burlington to the Racine County Trail system.					

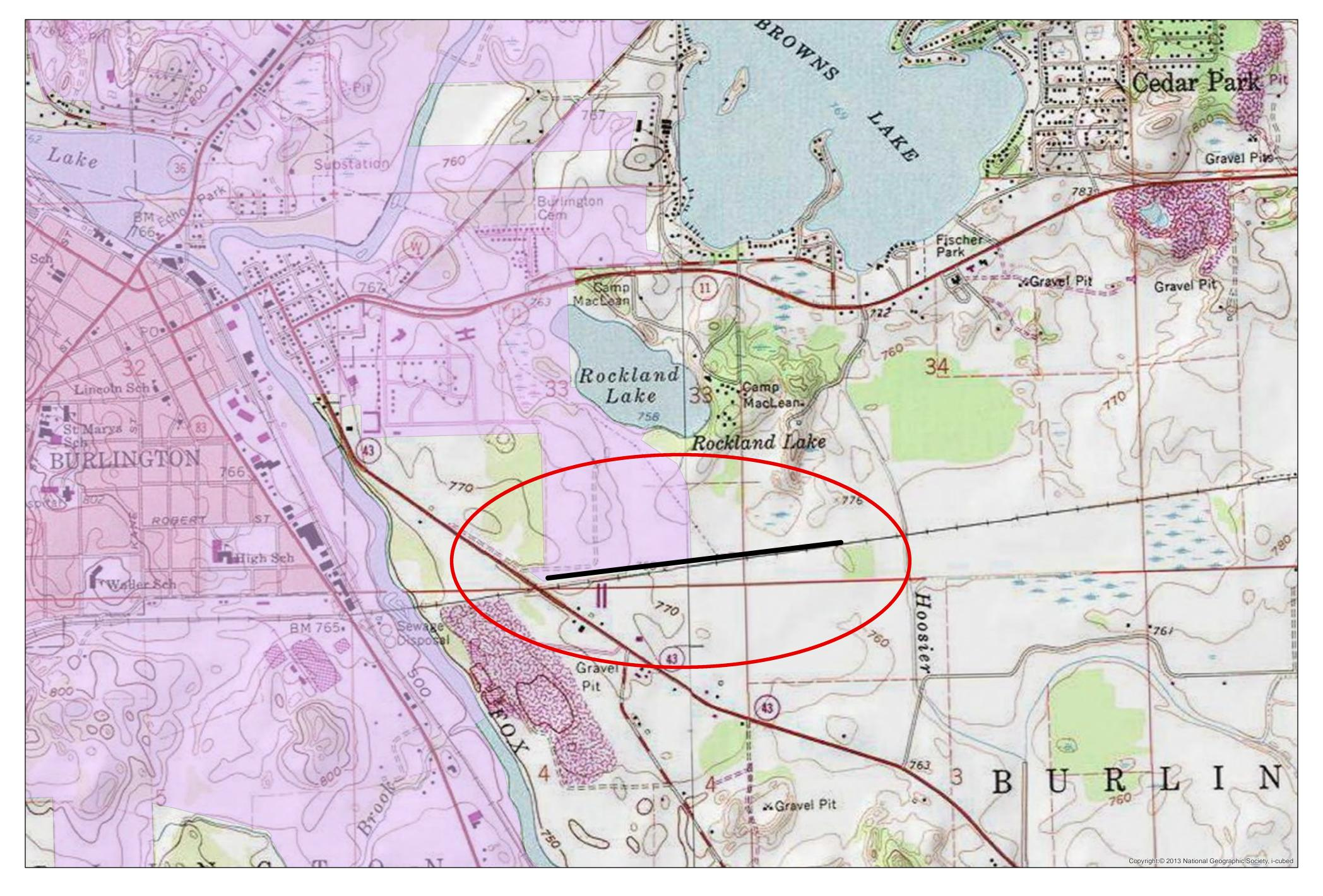
Water Crossings (*Required*) - Does the requested trail segment include any bridges, culverts or water crossings? If so, Describe. If not, indicate none. *Bridge structures should be added to the county's snowmobile bridge inventory if not already included.* 

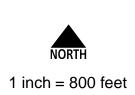
## Ranking

	Category	Possible Points	Actual Points	
1.	ail Longevity (If multiple scenarios along the trail, lowest point situation applies. County ust provide copy of easements/LUAs with application if >0 pnts, if not on public land.)		Max points: 3	
	Trail segment is located on public land or private land with permanent deeded easement.	3	3	
	Trail segment on private lands with land-use agreement (LUA) of 10 years or more.	2		
	Trail segment is on private lands with LUA of 5 to 9 years.	1		
	LUA of less than 5 years.	0		
2.	Trail System (choose one)	Max points: 3		
	Trail segment connects directly to one or more neighboring county or state trails.	3		
	Trail closes a gap between two existing funded trail segments, or extends existing funded	2		
	trail 10 or more miles – excludes routes.			
	Trail segment is a part of the basic county trail system.	1	1	
	Trail is isolated and does not connect to the county trail system.	0		
3.	The trail segment is in the following area of mean annual snowfall	gment is in the following area of mean annual snowfall  May points: 3		
	Mean Snowfall Map per County (Source: Midwestern Climate Center)	Max points: 3		
	Greater than 60 inches	3		
	48 – 60 inches	2		
	Less than 48 inches	1	1	
4.	The ratio of miles of trail to total square miles of land within the county:	Max points: 3		
	Snowmobile Trail Area Ratio per County			
	The ratio is within the grouping 01% - 30%	3		
	The ratio is within the grouping 31% - 40%	2		
	The ratio is within the grouping 41% - 50%	1		
	The ratio is in a grouping of over 50%	0	0	
5.	Trail segment will be groomed with the following equipment. (choose one)	Max points: 2		
	Class A-1, A-2 includes AAA and AA	2	2	
	Class A-3, A-4 includes AAA and AA	1		
	Class B or C	0		
6.	ounty snowmobile trail coordinator priority points.  Max points:		sints: 2	
	Note: County is allowed 2 points maximum for <u>ALL</u> trail segments submitted.	iviax poirits. 2		
	High priority.	2		
	Medium priority.	1	1	
	No priority.	0		
7.	Deductions if trail segment contains any of the following: (check all that apply)	Max deduction: -		
	New bridge, major bridge rehab or major trail rehab	-3		
	Trail segment is parallel (within 5 miles) to another funded segment	-3		
	Trail runs to a body of water. (no deduction for use of a bridge to cross)	-2		
(Maximum Points: 16) <b>TOTAL</b>			8	

Please verify that all sections of this form have been completed, and all required attachments included prior to submittal. Incomplete applications will be denied.







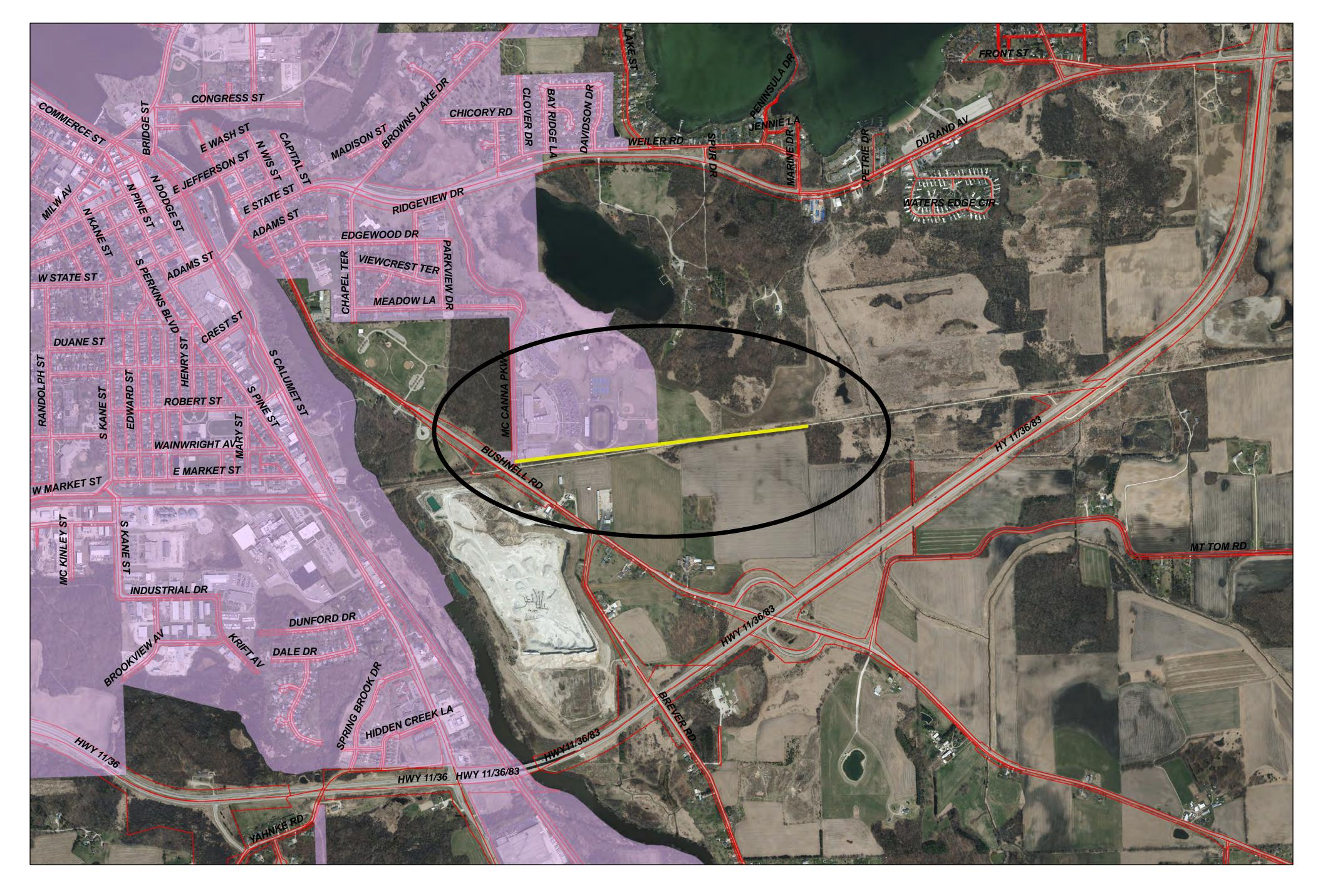
Club\_Name

Request for Trail Funding

**NAME** 

CITY OF BURLINGTON

Burlington Sno-Snoopers Browns Lake South / White River Trail Racine County Town 3 - Range 19 - Sections 33, 34



NORTH

1 inch = 800 feet

Club\_Name -

Request for Trail Funding NAME

CITY OF BURLINGTON

Right\_of\_Ways

Road\_Centerlines

Burlington Sno-Snoopers Browns Lake South / White River Trail Racine County Town 3 - Range 19 - Sections 33, 34