#70 Rusk Corr 31 Reloc

State of Wisconsin Department of Natural Resources dnr.wi.gov

Section 1: Applicant Information

Due Date: April 15

Motorized Recreation Grant Application

For: (choose all that apply) Form 8700-159 (R 02/2024) Page 1 of 5 ☐ ATV/UTV Trail Aid

Notice: Completion of this form is required under Wisconsin Statutes 23.09(26) and 23.33. Failure to complete this form will result in denial of financial assistance. Personally identifiable information found on this form is not intended to be used for any other purpose. The Department of Natural Resources (DNR) may provide this information to requesters as required by Wisconsin's Public Records law (ss. 19.31 – 19.39, Wis. Stats.).

Instructions: Applications may combine more than one source of funds. They may be submitted for consideration of traditional ATV, UTV, Snowmobile and Motorized Stewardship funding. Submit one copy of all forms and attachments. See Page 2 for necessary attachments. Send applications to your Community Services Specialist.

Township |Range

36 N

DNR Use Only Category Number

Applicant / Organization Name				ecipient: Individual	other than	authorized	lind	ividual to act
Rusk County Forestry Departme	on behalf	of the applicant.	Selection Selecti	ect if the sa	ame	as applicant.		
Individual Authorized to Act on Behalf of Applicant per Resolution				Check Recipient Name (Name to Appear on Check)				
Jerrad Macholl Jerrad Macholl			Jerrad M	Jerrad Macholl				
Title			Title					
Rusk County Forest Administrator			Rusk Co	Rusk County Forest Administrator				
Address	4		Address					
311 Miner Ave. East S-115			311 Min	311 Miner Ave. East S-115				
City	State	ZIP Code	City			Stat	te Z	ZIP Code
Ladysmith	WI	54848	Ladysm	ith		W	Γ	54848
Telephone Number	Email .	Address						
(715) 532-2113	jmach	jmacholl@ruskcountywi.us						
Section 2: Project Information R	equired for al	l Projects						
Project Title				Current Funded	Miles	New Miles	(if a	pplicable)
Bruce Snowmobile Corridor 31 Weirgor Reroute				318.7	(3.8		
County	Township Rand	ne Se	ection 1/4 1/4	1/4 GPS Co	ordinates	:		,

Project Description Summary

County

Rusk

The project consists of rerouting a portion of snowmobile trail (Corridor 31). This portion of trail is difficult to groom because of expansive wetlands that often do not freeze over. Rerouting the trail will move it away from these wetlands and make grooming much easier. Travelers will enjoy a better ride as well by avoiding this wetland area. This reroute will also eliminate 0.3 mi. of road running. The proposed trail will utilize a recently developed portion of ATV trail that extends north off Meadow Dam Rd. to Weirgor Rd. The reroute distance will be 5.9 miles, the abandoned portion of trail distance is 2.1 miles. This reroute will increase the overall trail mileage for the Bruce snowmobile club by 3.8 miles. No development funding is needed for this reroute. Currently there are 318.7 miles of funded snowmobile trails in Rusk County, this reroute will increase that total to 322.5.

Section 1/4 1/4

()E

W

1/4

Lat.

Long.

I certify that all maintenance land use agreements are on file.

Estimated Cost											
Maintenance	Acquisition	Insurance	Development	Bridge Rehab.	Trail Rehab.	Total Estimated Cost					
	· .										
		Le	ave Blank – DNR l	Jse Only							
Applicant Certi	fication		CANADA SANTA								
Printed Name of Authorized Official			Official's Title								
Jerrad D.	Macholl		F	orest Adm	inistrator						
A () 1: ()		1 (15 (1))									

As the applicant's authorized official, I certify that, to the best of my knowledge, the information in this application is true and correct.

Signature of Authorized Official

Motorized Recreation Grant Application

Form 8700-159 (R 02/2024)

Page 5 of 5

Appendix B -	Required for	Trail/Qualifi	ed Troute	Reh	nab, Re	route,	or Devel	opment		
☐ Trail Rehab ☐ Qualified Troute ☐ New Trail ☐ Trail Reroute (Mandatory or Discretionary)										
County		Township Ran	OE	ection	1/4 1/4	1/4	GPS Coo	rdinates:		
Rusk		36 N 8	_				Long.			
Funded Trail Nam	e or Number (SN	IARS if applicab	le)		_	ever rec	_	-	r rehabilitation	funds in the
Corridor 31				pas	it?	○ Ye	es 💿 No	Year:	\$\$	
Trail is located on			Length of I	Easen	nent or La	andowne	er Use Agre	ement	Expiration Da	ite
O Private pro	operty (•) Publ	lic property			Pe	rpetual		years		
Landowner Where	Trail is Located						Telephone	Number		
Rusk County Fo	rest Land							(715)) 532-2113	
What other recrea	tional trail uses a	re planned for th	nis trail?				•			
ATV/UTV										
If there are other F	Recreational uses	s planned, how r	nuch of the t	rail de	evelopme	nt/rehab	. cost will b	e paid for l	by other users	?
100% ATV/UT	V funded to dev	elop trail. Fut	ure mainte	nance	costs to	be shar	red betwee	en ATV/U	JTV and Sno	wmobile.
How many miles v	vould be affected	l if this project is	not funded?	٧	Vill this re	esult in c	losure of a	trail?	_	
	2.1	L						○ Y	es 💿 No	
Is this a critical se	ction to the overa	all trail system?			onable al					
		• Yes O No	Continu	e to s	struggle	maintai	ning exist	ing trail.		
Does any section contain a bridge?			oridge requirenext few year		_	now es •		nat is the w nding equip	eight of your poment?	uller & drag/
									16,000	lbs.
◯ Yes ● No	Have you conta	cted your local [NR Water N	/lanag	jement Sj	pecialist	(WMS) reg	arding a pe	ermit?	
	Is a permit need	ded? (Please pr	ovide any wr	itten d	correspon	dence fr	om WMS.)			
Yes No Will this project be located near or cross any intermittent or perennial waterway? Surface Water Data Viewer										
○ Yes ● No Will this project be located near or cross any wetland?										
◯ Yes ● No		involve land dist th mile for a typi						1 acre or	more of land?	

Trail Project Detailed Description

The project consists of rerouting a portion of snowmobile trail (Corridor 31). This portion of trail is difficult to groom because of expansive wetlands that often do not freeze over. Rerouting the trail will move it away from these wetlands and make grooming much easier. Travelers will enjoy a better ride as well by avoiding this wetland area. This reroute will also eliminate 0.3 mi. of road running. The proposed trail will utilize a recently developed portion of ATV trail that extends north off Meadow Dam Rd. to Weirgor Rd. The reroute distance will be 5.9 miles, the abandoned portion of trail distance is 2.1 miles. This reroute will increase the overall trail mileage for the Bruce snowmobile club by 3.8 miles. No development funding is needed for this reroute. Currently there are 318.7 miles of funded snowmobile trails in Rusk County, this reroute will increase that total to 322.5.

Trail Relocation (Reroute) Ranking Tool

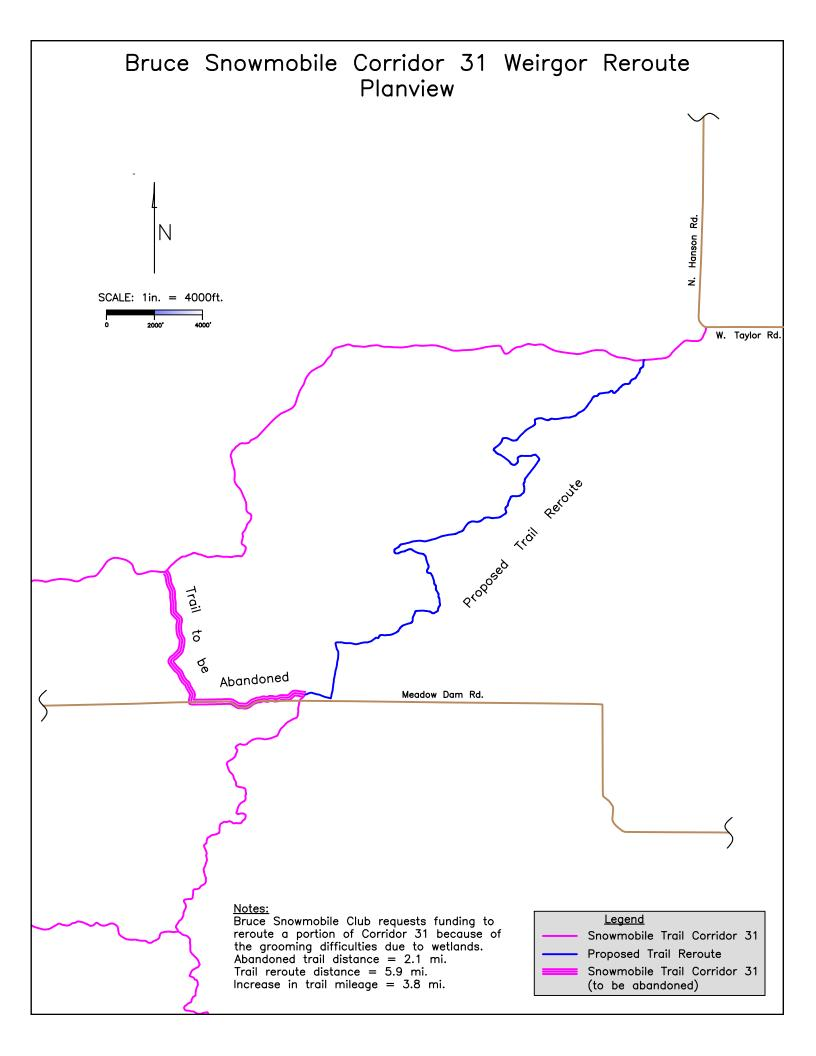
Page 1

Guidelines for Applicant

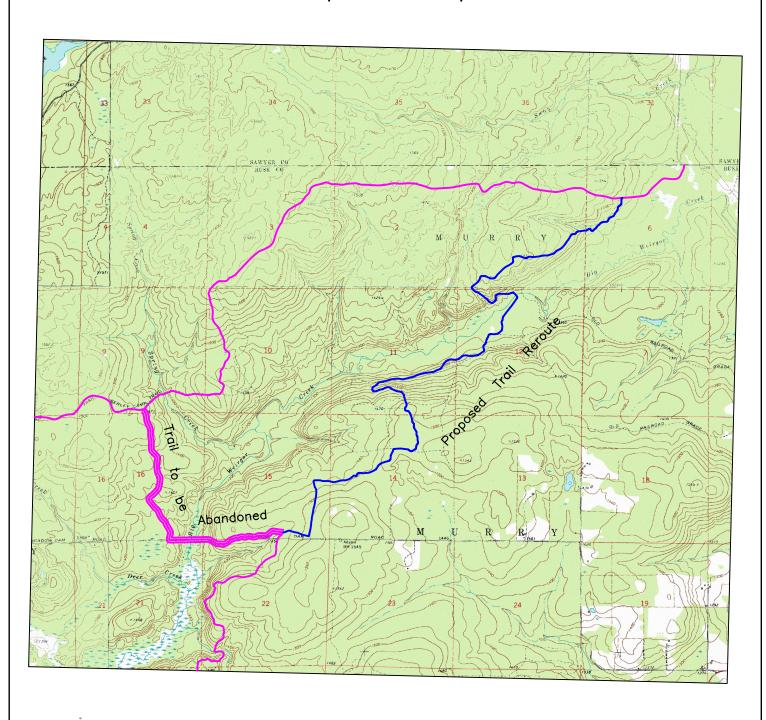
Complete this form for each relocation you are submitting a grant application for. Provide any additional documents not requested on application checklist to substantiate your points, including actual deeded easements.

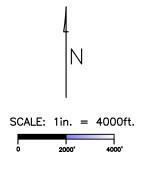
Mandatory or Discretionary? (no points)	
A) Trail is already closed or will be closed for the upcoming season. = Mandatory	
B) Trail won't be closed for the coming season, but relocation is preferable for landowner	
request, to avoid road use, etc = Discretionary	B.) Discretionary

Category	Possible Points	Actual Points
1 Mainteance Increase Only		
New trail footprint has already been cleared/constructed, application is requesting only a maintenance increase	2	2
2 Dedicated Highway Rec Wing		
An opportunity to develop a dedicated rec wing on a highway will allow for increased safety of trail users by getting them off of a shared highway bridge.	2	
3 Funding (maximum points 2) Are other funds already committed?		
50% or greater from other funding source(s)?	2	
11% - 49% from other funding source(s)?	1	
0% - 10% from other funding source(s)?	0	0
4 Length of Written Easements or Land Use Agreement (max points 4) (ch.		
23.09(26)(am)1 WI Stats)	4	4
On public land (County, State, Federal) 10 or more year deeded easement on private land or other public land, for all portions of	3	7
that trail segment to the nearest road on each side	,	_
3-9 year deeded easement on private land or other public land, for all portions of that	2	Page of the second seco
trail to the nearest road on each side 10 or more year land use agreement (LUA, not deeded) on private land or other public	1	
land	1	
3-9 year land use agreement (LUA, not deeded) on private land or other public land	0	
5 Miles Impacted – How many miles will need to rerouted if the trail is shut down?		
Measured from nearest intersection on both sides of lost segment. (max 4 points)		
Less than 20 miles	1	
20 miles or more	3	
No other snowmobile trails connect. Explain:	4	-
DEDUCTIONS		
8 County Active Project Deduction (maximum deduction 1 point) A snowmobile active project is one that has exceeded it's initial grant period.		
Two or more active projects - deduct 1 point	-1	-1
GRAND TOTAL	1	6

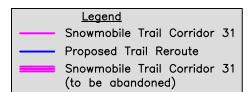


Bruce Snowmobile Corridor 31 Weirgor Reroute Topo Site Map

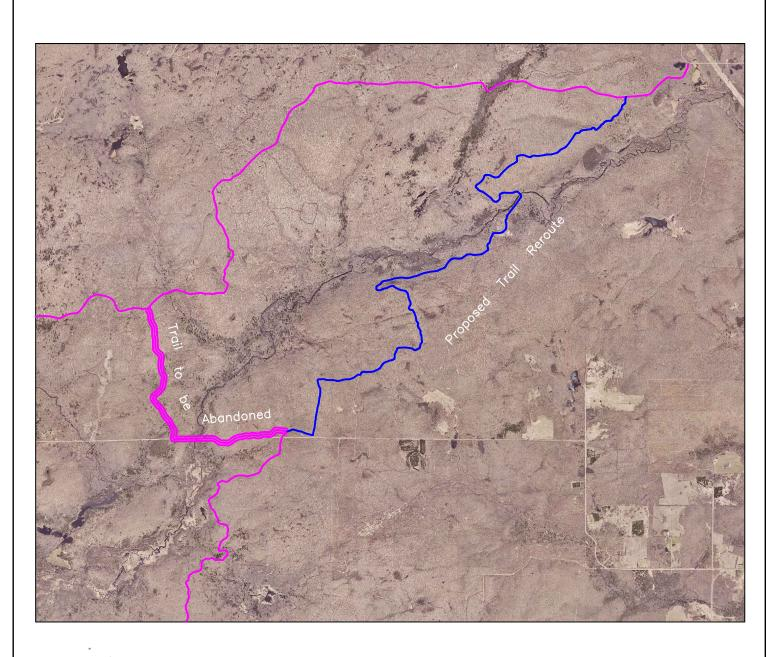


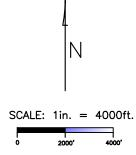


Notes: Bruce Snowmobile Club requests funding to reroute a portion of Corridor 31 because of the grooming difficulties due to wetlands. Abandoned trail distance = 2.1 mi. Trail reroute distance = 5.9 mi. Increase in trail mileage = 3.8 mi.



Bruce Snowmobile Corridor 31 Weirgor Reroute Aerial Site Map

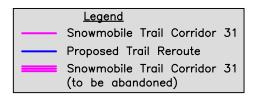




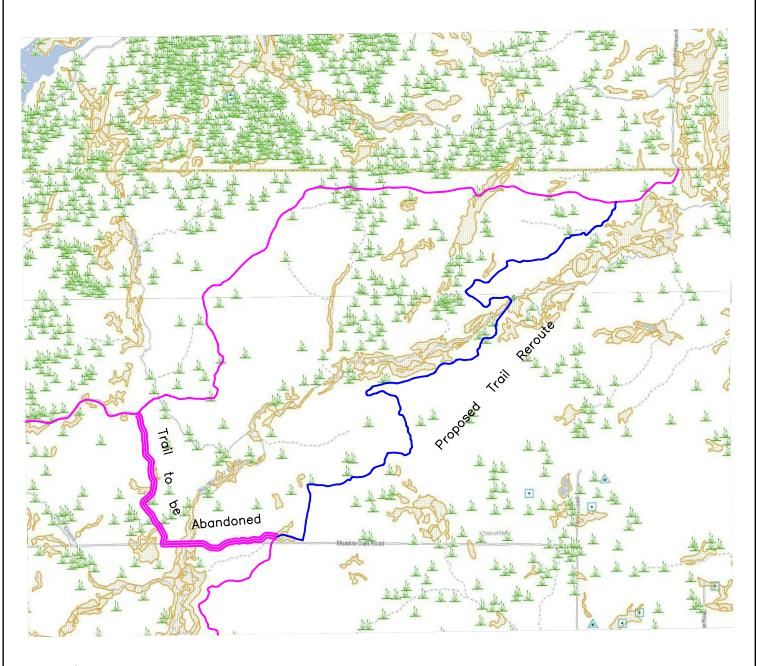
Bruce Snowmobile Club requests funding to reroute a portion of Corridor 31 because of the grooming difficulties due to wetlands.

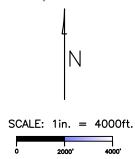
Abandoned trail distance = 2.1 mi.

Trail reroute distance = 5.9 mi. Increase in trail mileage = 3.8 mi.



Bruce Snowmobile Corridor 31 Weirgor Reroute Wetland Site Map





Bruce Snowmobile Club requests funding to reroute a portion of Corridor 31 because of the grooming difficulties due to wetlands.

Abandoned trail distance = 2.1 mi.

Trail reroute distance = 5.9 mi. Increase in trail mileage = 3.8 mi.

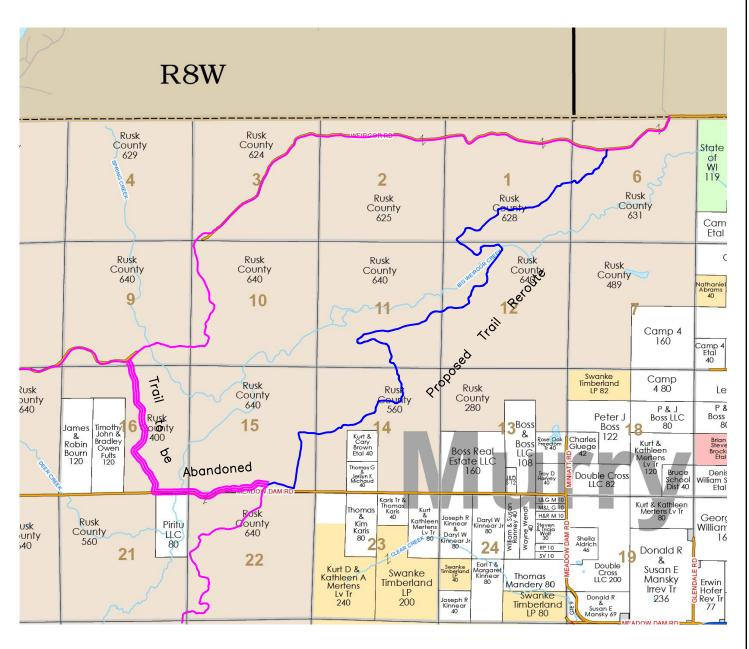
<u>Legend</u>

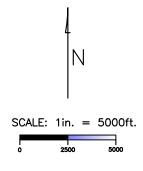
🕨 👱 WI. Wetland Inventory Snowmobile Trail Corridor 31 Proposed Trail Reroute Snowmobile Trail Corridor 31

(to be abandoned)

Bruce Snowmobile Corridor 31 Weirgor Reroute Plat Site Map

Town of Murry (West) T36N. — R8W.





Notes:

Bruce Snowmobile Club requests funding to reroute a portion of Corridor 31 because of the grooming difficulties due to wetlands. Abandoned trail distance = 2.1 mi. Trail reroute distance = 5.9 mi. Increase in trail mileage = 3.8 mi.

