# State of Wisconsin Department of Natural Resources dnr.wi.gov	64 Vilas	Со Т	rail 45	N	or: (cho	ed Re	creation Gra that apply)	-	-	tion 10-159 (R 12/18)
					-		V Trail Aid			Page 1 of 5
Due Date: April 15							bile Trail Aid			
					\square N	lotorize	ed Stewardship	- 20%	County	match required
Notice: Completion of this form is required financial assistance. Personally identifinatural Resources (DNR) may provide	iable inforr	nation f	ound on t	his form i	s not inten	ded to be	used for any other	purpose	e. The D	epartment of
Instructions: Applications may co								NR Us	e Only	Service Service
be submitted for consideration of tra Stewardship funding. Submit one concessary attachments. Send appli	opy of all	forms a	and attac	hments.	See Page	e 2 for	Category			Number
Section 1: Applicant Informatio	n									
Applicant / Organization Name					Check Recipient: Individual other than authorized individual to act					
Vilas County Parks and Recreat					on behalf of the applicant. $\boxed{\times}$ Select if the same as applicant.					
Individual Authorized to Act on Beh	alf of App	licant p	per Resol	lution	Check Recipient Name (Name to Appear on Check)					
Todd Bierman										
Title				-	Title					
Park and Recreation Supervisor										
Address				/	Address					
330 Court Street										
City		State	ZIP Cod	e (City				State	ZIP Code
Eagle River		WI	545	21						
Telephone Number		Email /	Address							
(715) 479-5160 tobier@vilascounty					i.gov					
Section 2: Project Information I	Required	for all	Project	S						
Project Title							t Funded Miles	New N	liles (if	applicable)
Trail 45 Re-Route						501				
County	Township	Rang	je	Section	1/4 1/4	1/4	GPS Coordinate Lat.	S:		
Vilas	41 N	1 10	0	8			Lat. Long.			

Vilas

Project Description Summary

Vilas County is proposing to re-route approximately 0.1 miles of trail 45 at TIN # 712. this re-route is due to a development at the end of River Hills Rd., the current location of this potion of Trail 45. River Hills Rd. is currently an unplowed Town of Conover road and has been used as a snowmobile trail for 40+ years. This new development with year round residences, will make the need to plow this road during the winter months and snowmobile season. This re-route is approximately 0.1 miles and no additional maintenance funds are needed. There is a developmental cost and there are no bridges on this trail section. Maintenance of this trail has been and will be done by the Conover Sno-Buddies snowmobile club. This trail will be groomed with AAA-2 grooming equipment.

X I certify that all maintenance land use agreements are on file.

Estimated Cos	t							
Maintenance	Acquisition	Insurance	Development	Bridge Rehab.	Trail Rehab.	Total Estimated Cost		
			\$11,755.45			\$11,755.45		
			Leave Blank – DNR	Jse Only	and the following the second	and the second second		
			and an and have been been been been been been been be	Contraction and		12 Store Charles		
Applicant Cert	ification							
Printed Name o	Printed Name of Authorized Official Official's Title							
Todd Bierman	Todd Bierman Vilas County Parks and Recreation Supervisor							
As the applicant	's authorized offic	ial, I certify that, to	the best of my knowle	edge, the informat	ion in this applicati	on is true and correct.		
100	$\int \partial \rho \partial \rho d\rho d\rho$							

Med Dem

Signature of Authorized Official

21041 DOLY **Date Prepared**

Vilas County Parks and Recreation

Motorized Recreation Grant Application

Form 8700-159 (R 12/18) Page 5 of 5

Appendix B –	Required for	Trail/Qualifi	ed Trou	ite Rel	nab, Rei	route, o	or Develop	oment	
☐ Trail Rehab ☐ Qualified Troute ☐ New Trail									
County		Township Rang	●E	Section	1/4 1/4	1/4	GPS Coord Lat.	inates:	
Vilas		41 N 1	O O W	8			Long.		
Funded Trail Name or Number (SNARS if applicable) Has this trail ever received development or rehabilitation funds in the past? Yes No Year: \$									
Trail is located on	:		Length of	of Easer	nent or La	Indownei	r Use Agreen	nent	Expiration Date
O Private pro	operty 💿 Pub	lic property			Per	rpetual		years	
Landowner Where	Trail is Located					*	Telephone N		
Vilas County Fo	orest							(715)	479-5160
What other recrea	tional trail uses a	are planned for t	nis trail?						
None at This Tin If there are other I		s planned, how ı	much of th	ne trail de	evelopme	nt/rehab.	cost will be	paid for k	oy other users?
How many miles v	vould be affected	l if this project is	not funde	ed? ۱	Nill this re	sult in cl	osure of a tra	uil?	
	0				O Yes	6 🖲 No	O		
Is this a critical se	ction to the overa	all trail system?	Is the	re a reas	onable al	ternative	?		
• Yes O N	10		N	0					
Does any section contain a bridge?			oridge req next few y		abilitation	now Yes ()		is the wo	eight of your puller & drag/ ment? lbs.
O Yes ● No	Have you conta	eted your local [or Manar	nement Sr	nacialist (ding a ne	
○ Yes ● No Is a permit needed? (Please provide any written correspondence from WMS.)									
○ Yes ● No Will this project be located near or cross any intermittent or perennial waterway? Surface Water Data Viewer									
○ Yes									
Yes No Will this project involve land disturbance – including clearing and grubbing – of 1 acre or more of land? (Less than 4/10th mile for a typical trail) <u>DNR Storm Water Contact List</u>									

Trail Project Detailed Description

Vilas County is proposing to re-route approximately 0.1 miles of trail 45 at TIN # 712. this re-route is due to a development at the end of River Hills Rd., the current location of this potion of Trail 45. River Hills Rd. is currently an unplowed Town of Conover road and has been used as a snowmobile trail for 40+ years. This new development with year round residences, will make the need to plow this road during the winter months and snowmobile season. This re-route is approximately 0.1 miles and no additional maintenance funds are needed. There is a developmental cost and there are no bridges on this trail section. Maintenance of this trail has been and will be done by the Conover Sno-Buddies snowmobile club. This trail will be groomed with AAA-2 grooming equipment.

For use with Recreation Grant Application Forms

Project Name:		Prepared By:	Date
Trail 45 Re-Re	route	Todd Bierman	02/29/2024
County	Project Applicant:	Landowner Name	Public
Vilas	Vilas County Parks and Recreation	Vilas County Forest	O Private

Ļ	DEVELOPMENT PROJECT ITEMS List by individual item or break down by Use Areas (See Item List On Back Of This Form)	Quantity	Unit of Measure	Component Costs	Estimated Total Item Cost
(C)	Tree Removal	15	each	\$500.00	\$7,500.00
(C)	Dozer	10	hrs	\$123.35	\$1,233.50
(C)	Excavator	5	hrs	\$155.00	\$775.00
(C)	Pit Run	35	cuyd	\$28.65	\$1,002.75
(C)	Skid Steer w/Bucket	8	hrs	\$45.85	\$366.80
(C)	Skid Steer W/Mulcher Head	8	hrs	\$56.45	\$451.60
(C)	Dump Truck	5	hrs	\$85.16	\$425.80
				TOTAL\$	\$11,755.45

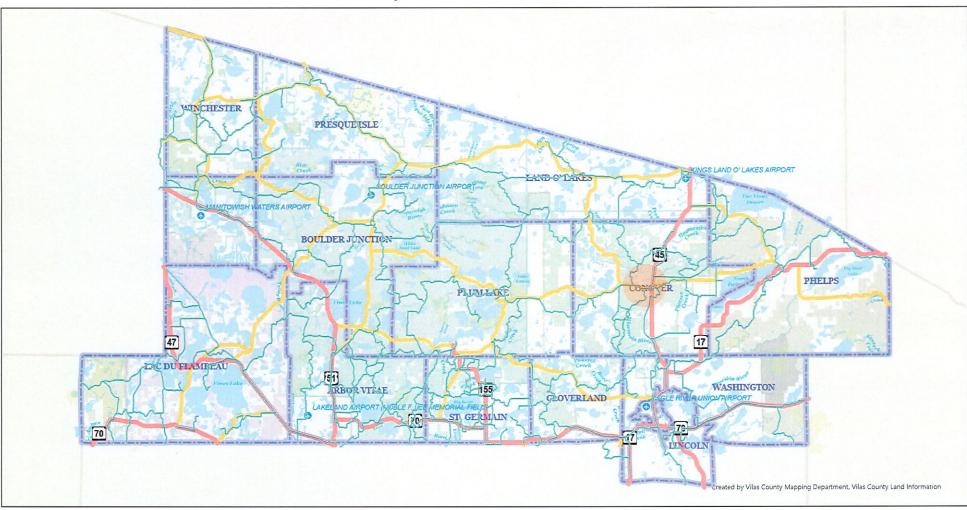
NOTE: For acquisition projects, complete the Acquisition Project Cost Estimate Section

Guidelines for Applicant

Complete this form for each relocation you are submitting a grant application for. Provide any additional documents not requested on application checklist to substantiate your points, including actual deeded easements.

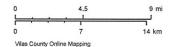
Mandatory or Discretionary? (no points)	
A) Trail is already closed or will be closed for the upcoming season. = Mandatory	Discretionary
B) Trail won't be closed for the coming season, but relocation is preferable for landowner	
request. to avoid road use, etc = Discretionary	

Category	Possible Points	Actual Points
1 Mainteance Increase Only		
New trail footprint has already been cleared/constructed, application is requesting only a maintenance increase	2	
2 Dedicated Highway Rec Wing		
An opportunity to develop a dedicated rec wing on a highway will allow for increased safety of trail users by getting them off of a shared highway bridge.	2	
3 Funding (maximum points 2) Are other funds already committed?		
50% or greater from other funding source(s)?	2	
11% - 49% from other funding source(s)?	1	
0% - 10% from other funding source(s)?	0	0
4 Length of Written Easements or Land Use Agreement (max points 4) (ch. 23.09(26)(am)1 WI Stats)		
On public land (County, State, Federal)	4	4
10 or more year deeded easement on private land or other public land, for all portions of that trail segment to the nearest road on each side	3	
3-9 year deeded easement on private land or other public land, for all portions of that trail to the nearest road on each side	2	
10 or more year land use agreement (LUA, not deeded) on private land or other public land	1	
3-9 year land use agreement (LUA, not deeded) on private land or other public land	0	
5 Miles Impacted – How many miles will need to rerouted if the trail is shut down?		
Measured from nearest intersection on both sides of lost segment. (max 4 points)		-
Less than 20 miles	1	1
20 miles or more No other snowmobile trails connect. Explain:	3	
No other showmoone trans connect. Explain.	4	
DEDUCTIONS		
8 County Active Project Deduction (maximum deduction 1 point) A snowmobile active project is one that has exceeded it's initial grant period.		
Two or more active projects - deduct 1 point	-1	XX 0
GRAND TOTAL	1	X X 5



Vilas County Snowmobile Trails/Trail 45 Re-Route



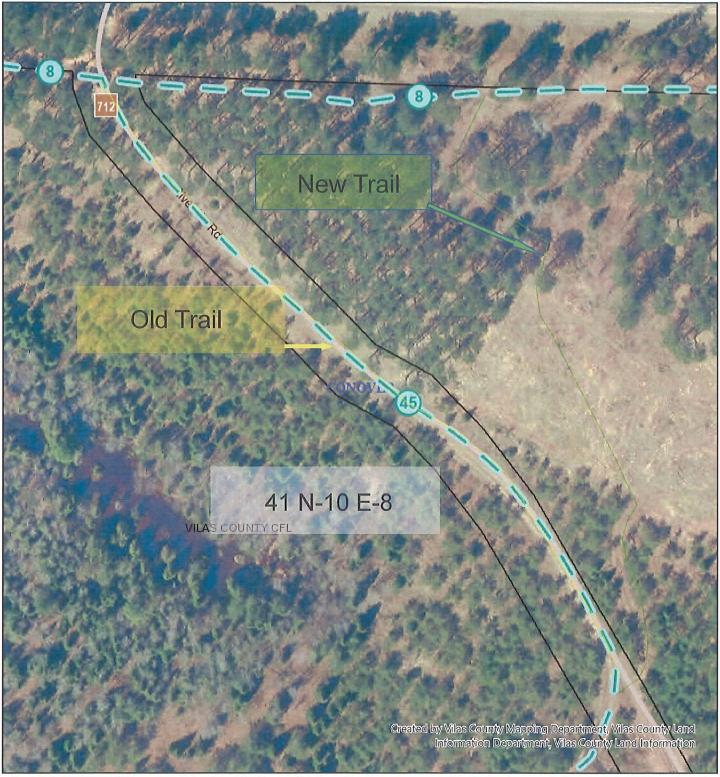


Created 327/2023 2:19 PM This map is provided countery of VIas County and is to be used for reference purposes only. Will be County makes every effort to produce andpublich the most accurate and current information osciable. No warranties, expressed er implied, arg movided for the dath provided, its use or its interpretation. Whis County does not guarantee the accuratory of the natural containion therwin and is not responsible for any meuse or miterpresentation of this information or its derivatives. This map does not represent a survey.

Snowmobile Trails (Level 8-10)
—
Funded Snowmobile Trail
Highways
—
County Highway

Primary Type
—
Club Snowmobile Trail
Type
Snowmobile Trail
Snowmobile Trail
Type
Snowmobile Trail
Snowmobile Trail
Snowmobile Trail
Type
Snowmobile Trail
Snowmobile Trail<

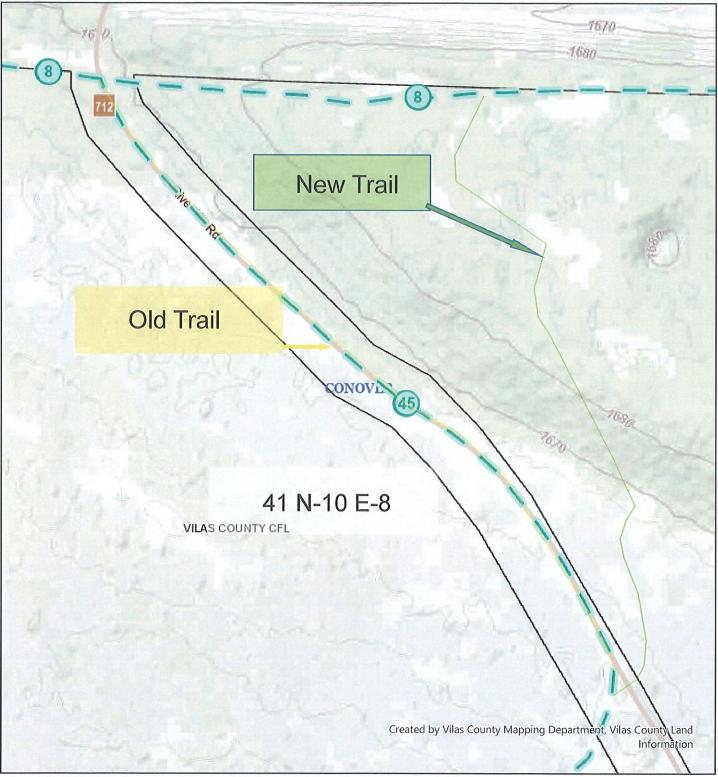
Trail 45 Re-Route Aerial



Created 3/27/2023 2:15 PM | This map is provided courtesy of Vilas County and is to be used for reference purposes only. Vilas County makes every effort to produce and publish the most accurate and current information possible. No warranties, expressed or implied, are provided for the data provided, its use, or its interpretation. Vilas County does not guarantee the accuracy of the material contained herein and is not responsible for any misuse or misrepresentation of this information or its derivatives. This map does not represent a survey.



Trail 45 Re-Route Topo



Created 3/27/2023 2:17 PM | This map is provided courtesy of Vilas County and is to be used for reference purposes only. Vilas County makes every effort to produce and publish the most accurate and current information possible. No warranties, expressed or implied, are provided for the data provided, its use, or its interpretation. Vilas County does not guarantee the accuracy of the material contained herein and is not responsible for any misuse or misrepresentation of this information or its derivatives. This map does not represent a survey.



