#### #64 Iron Trail 8 Relocation

State of Wisconsin
Department of Natural Resources
dnr.wi.gov

Due Date: April 15

Motorized Recreation Grant Application

For: (choose all that apply)

Form 8700-159 (R 04/22)

Page 1 of 5

☐ ATV/UTV Trail Aid

Notice: Completion of this form is required under Wisconsin Statutes 23.09(26) and 23.33. Failure to complete this form will result in denial of financial assistance. Personally identifiable information found on this form is not intended to be used for any other purpose. The Department of Natural Resources (DNR) may provide this information to requesters as required by Wisconsin's Public Records law {ss. 19.31 – 19.39, Wis. Stats.}.

**Instructions:** Applications may combine more than one source of funds. They may be submitted for consideration of traditional ATV, UTV, Snowmobile and Motorized Stewardship funding. Submit one copy of all forms and attachments. See Page 2 for necessary attachments. Send applications to your <u>Community Services Specialist</u>.

Category Number

Section 1: Applicant Information	THE PART OF THE PA		THE REPORT OF THE PROPERTY OF	E DE TREME LA EL TREME MA	NEAL WALLES				
Applicant / Organization Name  Iron County Forestry Department  Individual Authorized to Act on Behalf of Applicant per Resolution			Check Recipient: Individual other than authorized individual to act						
			on behalf of the applicant.    Select if the same as applicant.						
			Check Recipient Name (Name to Appear on Check)						
Eric Peterson			Eric Peterson						
Title			Title	Title					
Forest Administrator			Forest Administrator						
Address			Address						
607 3rd Ave N Suite 2			607 3rd Ave N Suite 2						
City	State	ZIP Code	City	State	ZIP Code				
Hurley	WI	54534	Hurley	WI	54534				
Telephone Number	Email	Email Address							
(715) 561-2697	icfadı	icfadmin@ironcountyforest.org							
Section 2: Project Information Re	equired for a	I Projects	A STATE OF THE REST	distribution in the second					

**Project Title Current Funded Miles** New Miles (if applicable) Trail 8 Extension Snaketrack 97 4.49 (net) County Township Range Section **GPS Coordinates:** 1/4 1/4 1/4 ( E Lat. 46.332881 45 N OW Iron Long. -90.322886

**Project Description Summary** 

As a result of the 2022 funded reroute of Trail 8 the Iron County Forestry Department proposes to construct a snowmobile trail for 1.06 miles adjacent to Island Lake Rd on County Forest property from the intersection of Trail 8 & Island Lake Rd to Snaketrack Rd. Snaketrack Rd is a County Forest Road which is only plowed when there are forestry operations in the area. As part of this project Snaketrack Rd would become a funded trail for 4.4 miles. This project would eliminate 1.36 miles of plowed route and .97 miles of trail 8 that runs under a power line, through some wetland and across several driveways. The net increase would be 4.49 miles.

This project will give the snowmobiler a much better experience as the north end of Snaketrack is often plowed by the Town of Knight to the shooting range. This project will eliminate that segment.

Discretionary relocation.

I certify that all maintenance land use agreements are on file.

<b>Estimated Cost</b>		The same of the same of		A STATE OF THE STA	后 // a // a // a // a	A THE WAY IN THE REAL PROPERTY.	
Maintenance	Acquisition	Insurance	Development	Bridge Rehab.	Trail Rehab.	Total Estimated Cost	
\$1,347.00			\$15,000.85			\$16,347.85	
			Leave Blank - DNR	Use Only			
						S 8.	
Applicant Certif	ication			5-7-7-16-1-15-141×	THE RESERVE	THE STATE OF THE S	
Printed Name of	Authorized Offic	ial	Offi	cial's Title			
Eric J Peterson			For	Forest Administrator			

As the applicant's authorized official, I certify that, to the best of my knowledge, the information in this application is true and correct.

Signature of Authorized Official

Date Prepared

State of Wisconsin Department of Natural Resources PO Box 7921, Madison WI 53707-7921 dnr.wi.gov

### **Recreation Grant Project Cost Estimate Worksheet**

Form 8700-014 (R 07/14)

Page 1 of 2

For use with Recreation Grant Application Forms

Project Name:		Prepared By:	Date
Trail 8 Extension	on Snaketrack	Tara Krall	04/04/2023
County	Project Applicant:	Landowner Name	Public
Iron	Iron County Forestry Department	Iron County Forestry	O Private

<b>\</b>	DEVELOPMENT PROJECT ITEMS  List by individual item or break down by Use Areas  (See Item List On Back Of This Form)	Quantity	Unit of Measure	Component Costs	Estimated Total Item Cost
(F)	Labor - Force Account	135	hr	\$39.35	\$5,312.25
(F)	dozer	37	hr	\$53.00	\$1,961.00
(F)	Skidsteer	35	hr	\$53.00	\$1,855.00
(F)	Fecon mower	35	hr	\$46.56	\$1,629.60
(F)	dumptruck	15	hr	\$60.00	\$900.00
(F)	equipment trailer	15	hr	\$25.00	\$375.00
(F)	pickup	3	hr	\$16.00	\$48.00
(F)	12" culvert	2	ea	\$550.00	\$1,100.00
(F)	excavator	35	hr	\$52.00	\$1,820.00
		*** * * * * * * * * * * * * * * * * * *			
		- 100			
					:
_				<u> </u>	
				TOTAL\$	\$15,000.85

### **Motorized Recreation Grant Application**

Form 8700-159 (R 04/22)

Page 5 of 5

Appendix B –	Required for	Trail/Qualif	ied Tro	ute Rel	nab, Re	eroute,	or Developi	ment	
☐ Trail Reha	ab 🔲 Q	ualified Troute	×	] New T	rail	⊠ Tra	ail Reroute (N	/landat	ory or Discretionary)
County		Township Ran	ge	Section	1/4 1/4	1/4	GPS Coordin Lat. 46.3	ates:	
Iron		45 N	Ow	35			Long90.	322886	
Funded Trail Name	e or Number (SN	IARS if applicat	le)			l ever rec	eived developr	ment or	rehabilitation funds in the
8				pas	st?	○ Ye	s 💿 No	Year:	\$
Trail is located on:	2220070		Length	of Easer	nent or L	.andowne	r Use Agreeme	ent	Expiration Date
O Private pro	perty   Publ	lic property						years	
Landowner Where	Trail is Located						Telephone Nu	mber	
Iron County Ford	3500		***					(715)	561-2697
What other recreat	tional trail uses a	re planned for t	his trail?						
none									
If there are other F	Recreational uses	s planned, how	much of t	he trail de	evelopm	ent/rehab.	. cost will be pa	aid for b	y other users?
How many miles w	ould be affected	if this project is	not funde	ed?	Will this r	esult in cl	osure of a trail	1000	
0 Yes ● No						es   No			
Is this a critical section to the overall trail system? Is there a reasonable alternative?									
Yes O No It can stay as is but this project would eliminate 1.37 miles of plowed route.									
Toute.									
Does any section of	of this trail		oridge rec		abilitation	now			eight of your puller & drag/
contain a bridge? Yes No or in the next few years? Yes No grading equipment?									
									lbs.
○ Yes   No	Have you conta	cted your local	ONR Water	er Manag	gement S	Specialist (	(WMS) regardi	ing a pe	ermit?
Yes No Is a permit needed? (Please provide any written correspondence from WMS.)									
Yes No Will this project be located near or cross any intermittent or perennial waterway? Surface Water Data Viewer									
Yes  No Will this project be located near or cross any wetland?									
0 0									
Yes No Will this project involve land disturbance – including clearing and grubbing – of 1 acre or more of land? (Less than 4/10th mile for a typical trail) <u>DNR Storm Water Contact List</u>									
	/ // // // // // // // // // // //					. 50111000	- MINA		

### Trail Project Detailed Description

1.06 miles of trail will be constructed with tree removal, brushing with fecon mower, stumping with excavator and shaping the trail with the dozer. The trail will parallel Island Lake Road off of the ROW on County Forest property. Two culverts may be installed for drainage. This trail will be snowmobile only and native soil will be used for shaping.

Snaketrack Rd is a County Forest road and is only plowed when and where needed for logging operations. It connects with funded trail 77.

#### ReRoute Ranking Tool

### **Guidelines for Applicant**

Complete this form for each trail relocation application you are submitting. Provide any additional documents not requested as part of the general application to substantiate your points other than the actual easements.

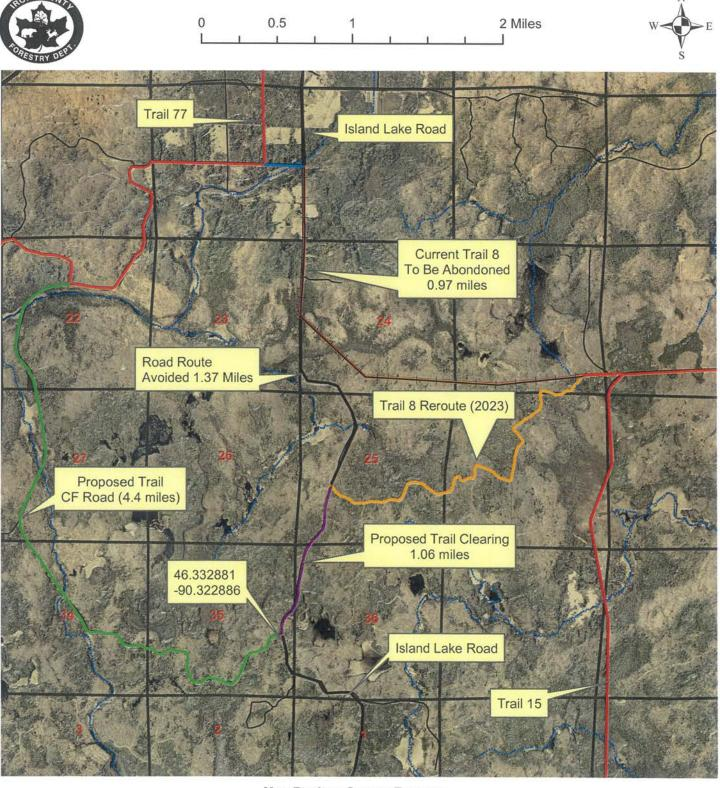
### Guidelines for the Council

These are guidelines and will be reviewed by the Council yearly after each funding meeting. Any changes to the points changed by the Council, will be justified in writing to the County shortly after the funding meeting.

Category	Possible Points	Actual Points
1 Reason for ReRoute Discretionary Only (maximum points 5)	IXXXXXX	<b>6000000</b>
Municipality request	5	0000000
Natural disaster	5	
Landowner request	3	
2 Length of Land Use Agreement (LUA) (maximum points 15)	<b>XXXXXXX</b>	XXXXXXX
On public land (County, State, Federal) (with a written agreement)	17	17
20 years or more on private land or other public land	15	
10-19 years on private land or other public land	12	
6-9 years on private land or other public land	10	
3-5 years on private land or other public land	5	
3 Safety (maximum points 5)	<b>*******</b>	********
Avoids Road Crossings	5	
4 Type of Trail (maximum points 10)	******	********
Corridor	10	
Non-Corridor	5	5
5 Miles Lost (maximum points 10)	<b>XXXXXXX</b>	******
More than 5	10	
5 or less	5.	
6 Funds from Others or Other Grants (maximum points 10)	<b>*************************************</b>	*******
51% or greater - If RTP is granted	10	10
26-50%	5	
25% or less	2	
7 Mean Snowfall (maximum points 5)	<b>*********</b>	******
100" or more	5	5
60" or more	3	
40" or more	2	
Less than 40"	1	
8 County Coordinator Priority Points (10 pts per County)	10	5
Sub Tota	1 <b>XXXXXX</b>	42
DEDUCTIONS		
1 County Active Project Deduction (maximum deductions 10 points)	<b>*******</b>	XXXXXXX
An snowmobile active project is one that has exceeded it's initial grant	<b>1</b> 000000000000000000000000000000000000	<b> </b>
period.	<b>XXXXXX</b>	
One Project	-5	******
More than 1 project	-10	
2 Rail Crossing	-10	
3 Incomplete Application Deduction (Identified by CSS)	-10	
GRAND TOTAL	<u> </u>	

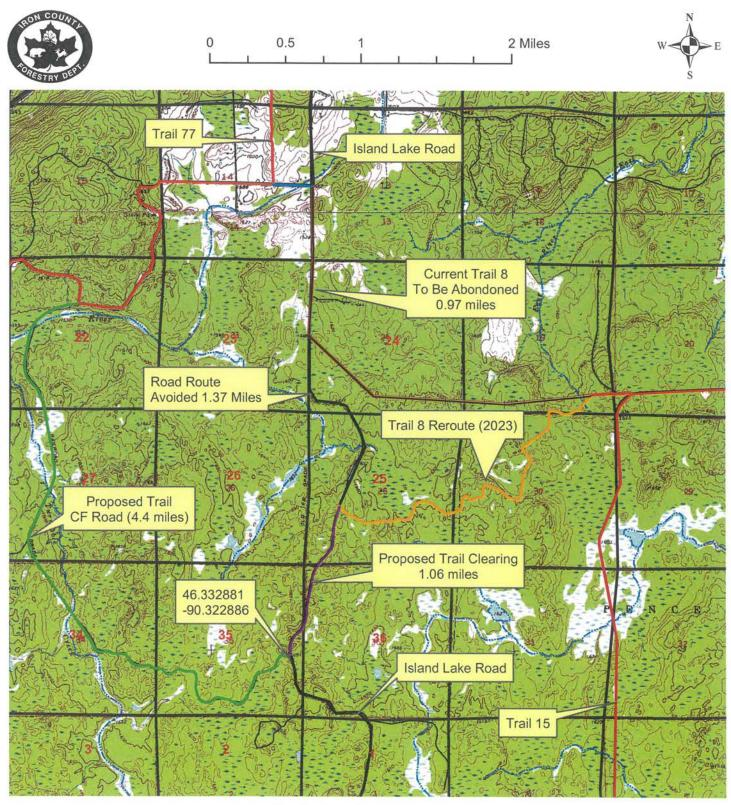
ATTACHMENT: One County snowmobile map with all bridge and trail projects identified

# Iron County Forestry "Snaketrack Trail 8 Relocation" Sec. 22, 25, 27, 34, 35, & 36, T 45N, R1E Town of Knight, Iron County, Wisconsin

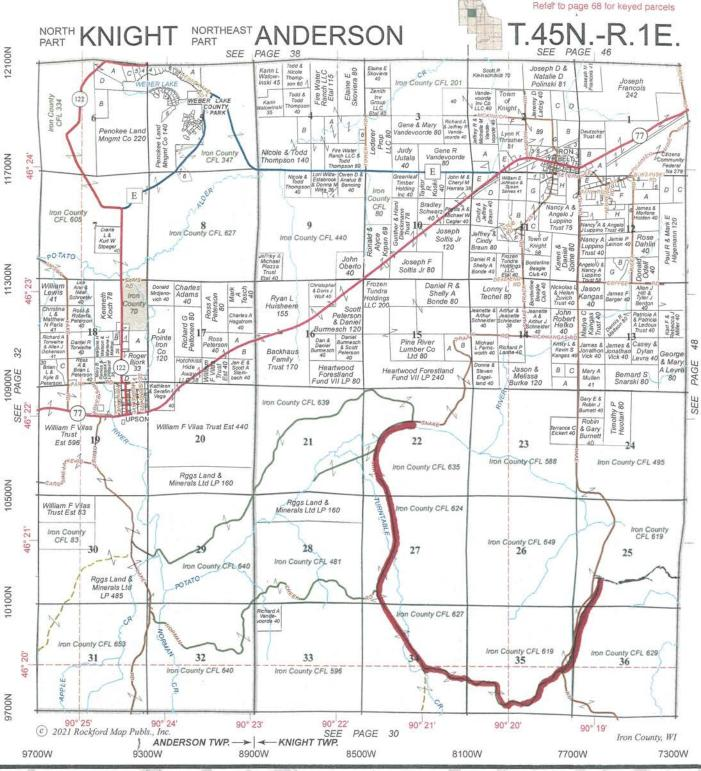


Map By: Iron County Forestry

## Iron County Forestry "Snaketrack Trail 8 Relocation" Sec. 22, 25, 27, 34, 35, & 36, T 45N, R1E Town of Knight, Iron County, Wisconsin



Map By: Iron County Forestry





### KEWEENAW LAND ASSOCIATION.

1801 E. Cloverland Drive P.O. Box 188 Ironwood, Michigan 49938 Phone: (906) 932-3410

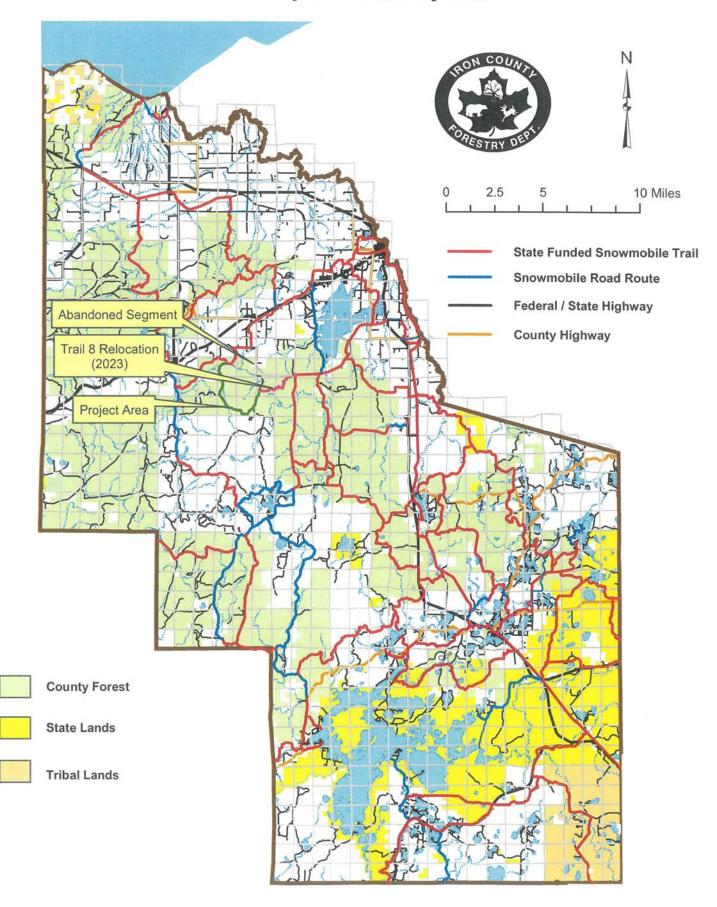
Email: investors@keweenaw.com Web Page: www.keweenaw.com

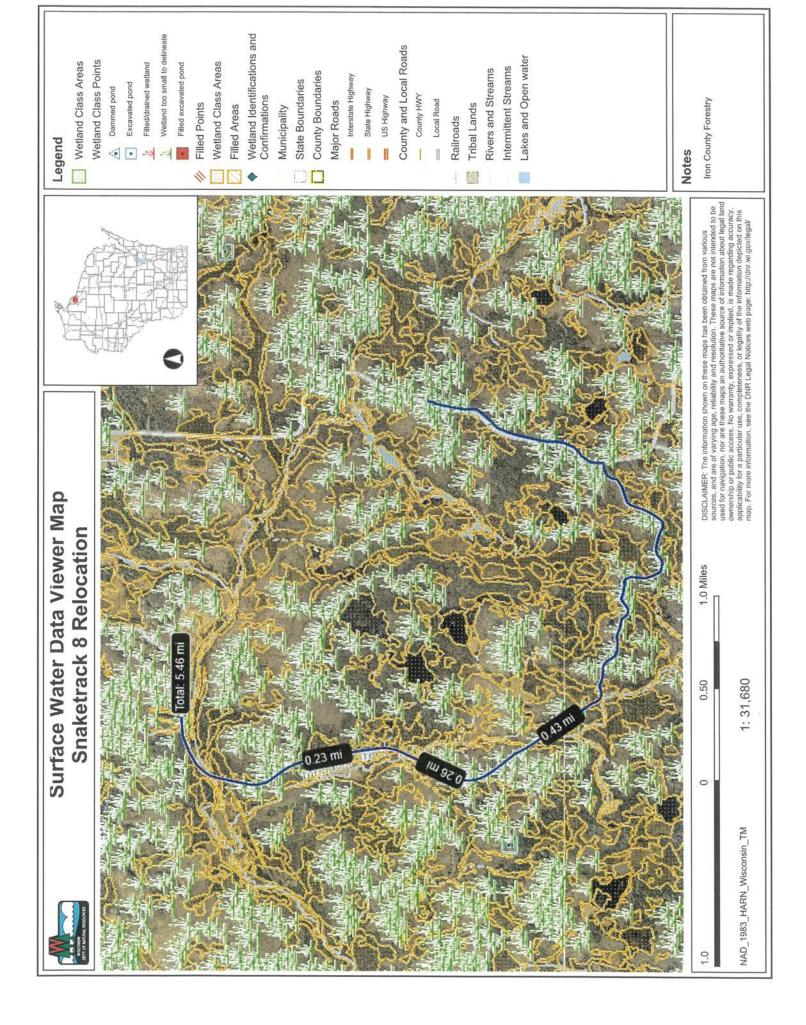
LIMITED
Always Interested in Purchasing Timberland and Investment Property in Upper
Michigan and Northern Wisconsin.

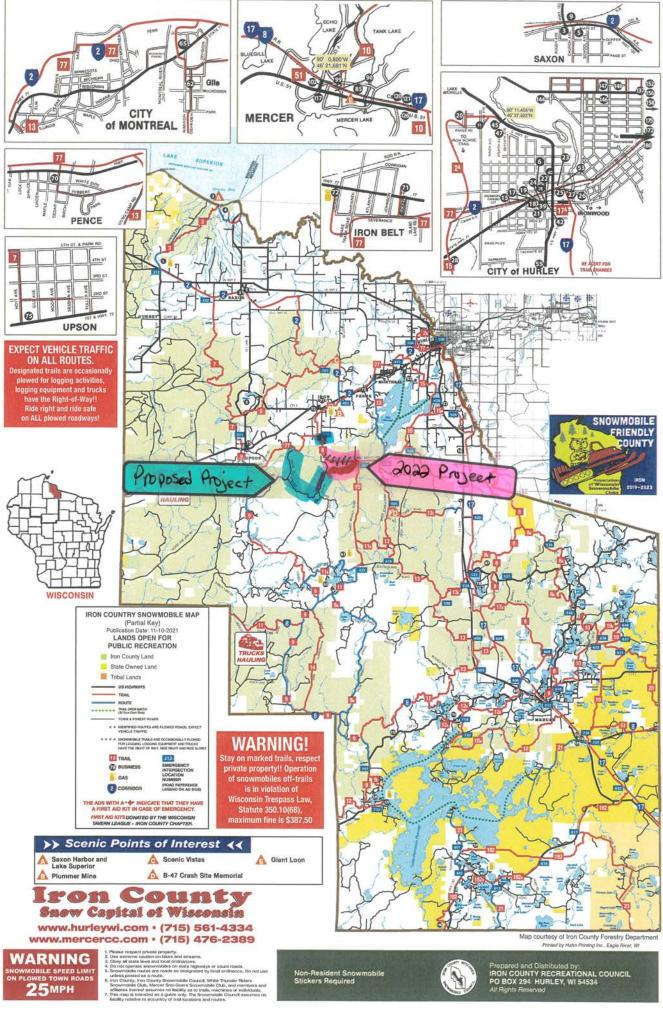
A Natural Resource Company Dedicated to the Environmentally Sound, Sustained-Yield Management of its Forest Resources. Our Foresters Can Help You Manage Your Timberland. Call the *Operations Manager* for Management or Harvesting Services.

Keweenaw Properties, LLC offers Residential and Waterfront Lots for Sale. Call or email the Real Estate Specialist for Information and Property Brochures.

### Iron County Forestry "Snaketrack 8 Relocation" Iron County Snomobile System







25мрн

Non-Resident Snowmobile Stickers Required



Prepared and Distributed by: IRON COUNTY RECREATIONAL COUNCIL PO BOX 294 HURLEY, WI 54534

### Resolution No. 3045

### AUTHORIZING THE SUBMITTAL OF APPLICATIONS FOR GRANTS TO ADMINISTER THE IRON COUNTY FOREST FOR THE YEAR 2023

WHEREAS, Iron County is eligible to apply for various grants from the Wisconsin Department of Natural Resources, Department of Commerce, Department of Economic Development, Coastal Management Program and the Federal Government Section 154 Corps of Engineers authority; and

WHEREAS, the grant applications must include maps, designs, specifications, work plans, and financial estimates;

**NOW, THEREFORE, BE IT RESOLVED:** that the Iron County Board of Supervisors hereby authorizes the Forest Administrator and County Clerk to submit applications to the above mentioned funding authorities for grants, including Knowles-Nelson Stewardship Grants for land acquisition, in aid to administer the Iron County Forest for the year, 2023, and

**BE IT FURTHER RESOLVED:** that the Iron County Board of Supervisors hereby approves the Iron County Forest Administrator to seek out and apply for any and all other grants in aid to administer the Iron County Forest as they become available and depending on the County's eligibility.

RESPECTFULLY SUBMITTED BY THE IRON COUNTY FORESTRY COMMITTEE FOR CONSIDERATION BY THE IRON COUNTY BOARD OF SUPERVISORS ON DECEMBER 13, 2022, AT THEIR REGULAR FORESTRY COMMITTEE MEETING.

Adoption moved by Board Member	Thomas
Seconded by Board Member	Hanson
Resolution declared adopted this	Zo th day of <u>Jecember</u> , 2022.
BY:  Dough A. Rimard' Joseph Pinardi, Chairman	ATTEST:  Michael J. Saari, Clerk