State of Wisconsin Department of Natural Resources	#60 Iron Co Trail 3 Relocation (Mandatory) Motorized Recreation Grant A	pplication
dnr.wi.gov	For: (choose all that apply)	Form 8700-159 (R 04/22)
Des Deter An 11 de	ATV/UTV Trail Aid	Page 1 of 5
Due Date: April 15	⊠ Snowmobile Trail Aid	

Notice: Completion of this form is required under Wisconsin Statutes 23.09(26) and 23.33. Failure to complete this form will result in denial of financial assistance. Personally identifiable information found on this form is not intended to be used for any other purpose. The Department of Natural Resources (DNR) may provide this information to requesters as required by Wisconsin's Public Records law {ss. 19.31 – 19.39, Wis. Stats.}.

Instructions: Applications may combine more than one source of funds. They may
be submitted for consideration of traditional ATV, UTV, Snowmobile and Motorized
Stewardship funding. Submit one copy of all forms and attachments. See Page 2 for
necessary attachments. Send applications to your Community Services Specialist.

47 N

nds. They may	1.000	DNR Use Only
	Category	

Number

Section 1: Applicant Inform		s of the					THE REAL PROPERTY.	a standard a	5	H. BUREAN
Applicant / Organization Nam	e			0	Check Recipient: Individual other than authorized individual to act					
Iron County Forestry Department				c	on behalf of the applicant.					
Individual Authorized to Act on Behalf of Applicant per Resolution				lution (Check R	ecipien	t Name (Name to A			
Eric Peterson				I	Eric Pete	erson				00 F
Title				1	Title					
Forest Administrator				I	Forest A	dminis	strator			
Address				4	Address					
607 3rd Ave N Suite 2				e	507 3rd	Ave N	Suite 2			
City	S	tate ZIF	Cod	e (City			St	ate	ZIP Code
Hurley		WI	545	34 I	YT 1					54534
Telephone Number	E	mail Add	nail Address				01001			
(715) 561-2697	i	icfadmin@ironcountyforest.org								
Section 2: Project Informa					2	E State	A PARTY TRANS		AWSE.	C. S. Million, Supplement
Project Title						Curre	nt Funded Miles	New Mile	s (if a	applicable)
Trail 3/Hwy 122 Culvert In	nstallation (Ma	ndatory	rerou	ite)						
County	Township	Range	ОE	Section	tion 1/4 1/4 1/4 GPS Coordinates:					

Project Description Summary

During the Fall 2022, the White Thunder Riders received notice from a new landowner, on the east side of Hwy 122, on trail 3 that they intended to do construction on their property and the trail would be closed. The WTR rerouted the trail from Co Hwy A to Hwy 122, near the WI/MI state line which connects to the Gogebic County, MI snowmobile trail system. The construction was completed by a local contractor free of charge. The landowners where the new trail was constructed, agreed to try the trail for one season. White Thunder Riders have contacted the landowners, after the season has passed, and they agreed to extend their land use agreements (the new land use agreements will be forwarded as soon as they are made available to ICF). As a result, WisDOT requires a culvert to be installed on the east side of Hwy 122 at the trail intersection. A 30"x30' culvert is required as this ditch has significant water flow especially during spring runoff. This trail is snowmobile only. The adjustment in trail miles is made in our maintenance application.

18

NW

SE

OW

1

X I certify that all maintenance land use agreements are on file.

Estimat	ted	Cost
And in the other Designation of the local division of the local di	Contractor of	and the state of the

Iron

Maintenance	Acquisition	Insurance	Development	Bridge Rehab.	Trail Rehab.	Total Estimated Cost
			\$6,169.00	band in a set of		\$6,169.00
			Leave Blank - DNR U	Jse Only		
			12.1			
Applicant Cer	tification	STREET, STREET	NU PARANT IN THE REAL		Contraction of the second	NAMES OF TAXABLE PARTY OF
Printed Name of	of Authorized Offic	ial	Offic	cial's Title		
Eric J. Peterso	on		For	est Administrato	or	
		cial, I certify that, to	Fore the best of my knowle			ion is true and corr

Signature of Authorized Official

4/10/2023

Long. -90.423562

Date Prepared

Iron County Forestry Department

Motorized Recreation Grant Application

		0.000/14/04/04/04/04/04/04/04	1.1
Form 8700-159	(R 04/22)		Page 5 of 5

Appendix B – Required for Trail/Qual	ified Troute R	ehab, Reroute,	or Development		
Trail Rehab Qualified Trou	te 🗌 New	Trail 🛛 🗙 Tr	ail Reroute (Mandat	tory or Discretionary)	
County Township Ra	ΘE	n 1/4 1/4 1/4	GPS Coordinates: Lat. 46.548182		
Iron 47 N	1 OW 18	NW SE	Long90.423562	2	
Funded Trail Name or Number (SNARS if applica 3	50 C	as this trail ever rec ast? O Ye	and the second se	rehabilitation funds in the \$	
Trail is located on:	Length of Eas	ement or Landowne	er Use Agreement	Expiration Date	
Private property O Public property		5	years	03/31/2028	
Landowner Where Trail is Located			Telephone Number		
Dennis Eifolla			(715)	209-0133	
What other recreational trail uses are planned for	r this trail?				
None					
If there are other Recreational uses planned, how	v much of the trail	development/rehab	. cost will be paid for I	by other users?	
How many miles would be affected if this project	is not funded?	Will this result in c	losure of a trail?		
1.31+access to	olfrom MI		• Y	es 🔿 No	
Is this a critical section to the overall trail system?		asonable alternative			
• Yes		o cost. The altern	nteer contractor of t ative would be to ru	he White Thunder in the route of Co Hwy	
	s bridge require re e next few years?	-	No What is the ways	eight of your puller & drag/ ment?	
				17,000 lbs.	
O Yes Ø No Have you contacted your loca	I DNR Water Man	agement Specialist	(WMS) regarding a pe	ermit?	
○ Yes Ø No Is a permit needed? (Please					
				Water Data Viewer	
Yes No Will this project involve land d (Less than 4/10th mile for a ty	isturbance – inclue	ding clearing and gr	ubbing – of 1 acre or i <u>t List</u>	more of land?	

Trail Project Detailed Description

During the Fall 2022, the White Thunder Riders received notice from a new landowner, on the east side of Hwy 122, on trail 3 that they intended to do construction on their property and the trail would be closed. The WTR rerouted the trail from Co Hwy A to Hwy 122, near the WI/MI state line which connects to the Gogebic County, MI snowmobile trail system. The construction was completed by a local contractor free of charge. The landowners where the new trail was constructed, agreed to try the trail for one season. White Thunder Riders have contacted the landowners, after the season has passed, and they agreed to extend their land use agreements (the new land use agreements will be forwarded as soon as they are made available to ICF). As a result, WisDOT requires a culvert to be installed on the east side of Hwy 122 at the trail intersection. A 30"x30' culvert is required as this ditch has significant water flow especially during spring runoff. This trail is snowmobile only. The adjustment in trail miles is made in our maintenance application.

Project Name:		Prepared By:	Date
Trail 3/Hwy 12	2 culvert installation	Tara Krall	04/10/2023
County	Project Applicant:	Landowner Name	O Public
Iron County Forestry Department		Dennis Eifolla/State Hwy 122 ROW	 Public Private

Г	Indicate - (C) Contract , (F) Force Acct., (D) Donated				
Ļ	DEVELOPMENT PROJECT ITEMS List by individual item or break down by Use Areas (See Item List On Back Of This Form)	Quantity	Unit of Measure	Component Costs	Estimated Total Item Cost
(F)	30"x30' steel culvert	1	ea	\$2,100.00	\$2,100.00
(F)	30" endwalls	2	ea	\$490.00	\$980.00
(F)	crushed gravel	150	yds	\$7.50	\$1,125.00
(F)	Labor	20	hrs	\$39.35	\$787.00
(F)	Dumptruck	12	hrs	\$60.00	\$720.00
(F)	Equipment trailer	4	hrs	\$25.00	\$100.00
(F)	Loader	1	hrs	\$43.00	\$43.00
(F)	Excavator	2	hrs	\$52.00	\$104.00
(F)	Breaker rock	12	yds	\$17.50	\$210.00
_					
				TOTAL\$	\$6 169 00

TOTAL\$ \$6,169.00

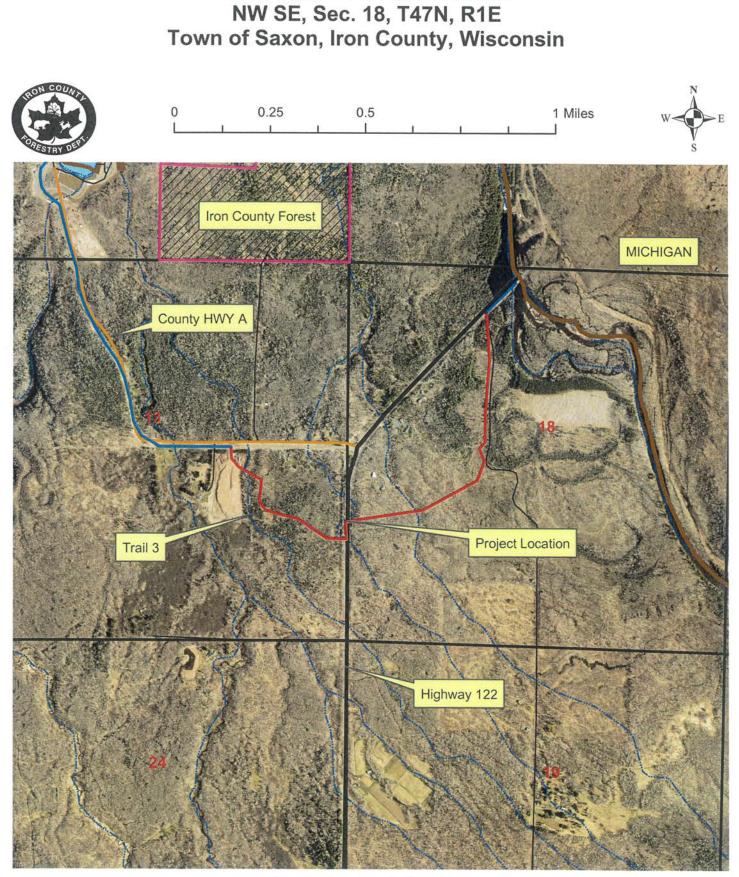
NOTE: For acquisition projects, complete the Acquisition Project Cost Estimate Section

TRAIL 3 Hwy 122 Intersection



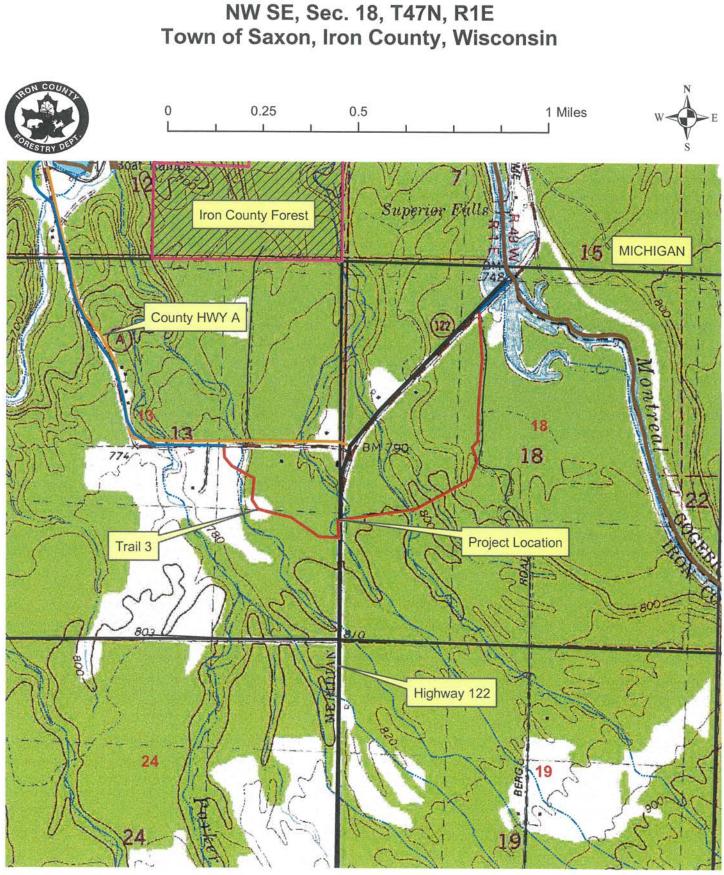







Iron County Forestry "Trail 3 HWY 122 Intersection"

Map By: Iron County Forestry



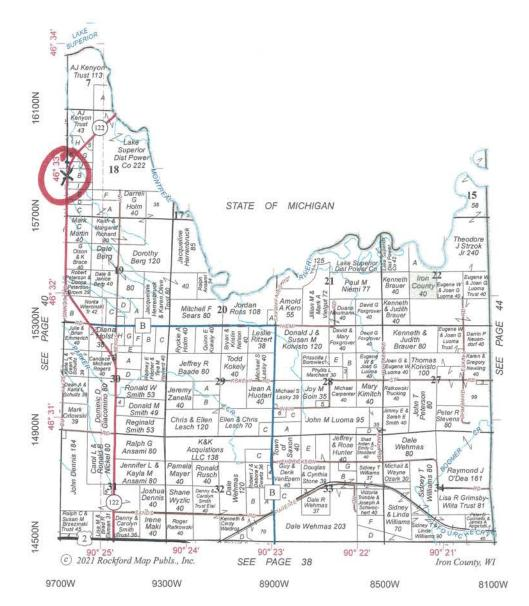
Iron County Forestry "Trail 3 HWY 122 Intersection"

Map By: Iron County Forestry



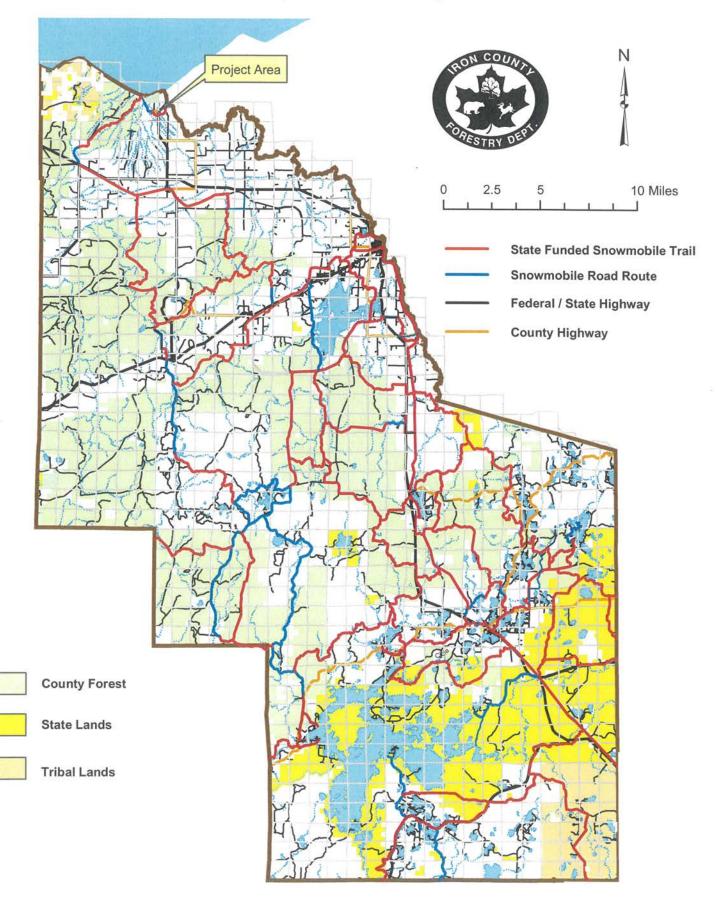
NORTHEAST SAXON

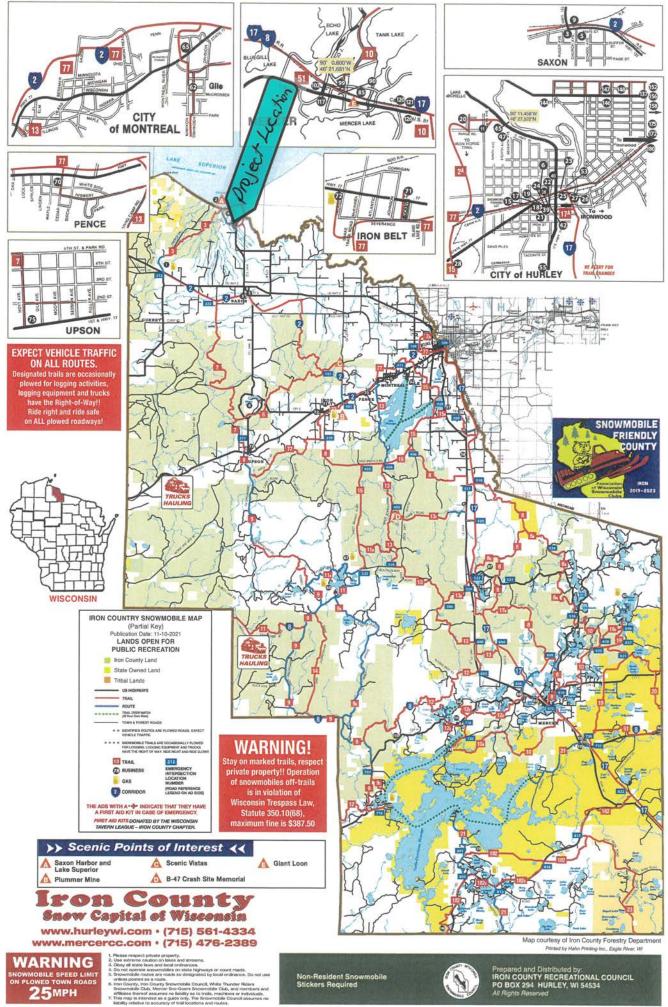




í,

Iron County Forestry "Trail 3 HWY 122 Intersection" Iron County Snowmobile System





25мрн

Non-Resident Snow Stickers Required

Resolution No. 3045

AUTHORIZING THE SUBMITTAL OF APPLICATIONS FOR GRANTS TO ADMINISTER THE IRON **COUNTY FOREST FOR THE YEAR 2023**

WHEREAS, Iron County is eligible to apply for various grants from the Wisconsin Department of Natural Resources, Department of Commerce, Department of Economic Development, Coastal Management Program and the Federal Government Section 154 Corps of Engineers authority; and

WHEREAS, the grant applications must include maps, designs, specifications, work plans, and financial estimates;

NOW, THEREFORE, BE IT RESOLVED: that the Iron County Board of Supervisors hereby authorizes the Forest Administrator and County Clerk to submit applications to the above mentioned funding authorities for grants, including Knowles-Nelson Stewardship Grants for land acquisition, in aid to administer the Iron County Forest for the year, 2023, and

BE IT FURTHER RESOLVED: that the Iron County Board of Supervisors hereby approves the Iron County Forest Administrator to seek out and apply for any and all other grants in aid to administer the Iron County Forest as they become available and depending on the County's eligibility.

RESPECTFULLY SUBMITTED BY THE IRON COUNTY FORESTRY COMMITTEE FOR CONSIDERATION BY THE IRON COUNTY BOARD OF SUPERVISORS ON DECEMBER 13, 2022, AT THEIR REGULAR FORESTRY COMMITTEE MEETING.

Adoption moved by Board Member	Thomas
Seconded by Board Member	Hanson

Resolution declared adopted this _ Zo th day of _ Secenber, 2022.

BY:

seph Pl/nardi, Chairmai

ATTEST:

Michael J. Saari, Clerk

LAND USE AGREEMENT FORM

This agreement grants a 16 ½ foot right-of-way to WHITE THONDER RICERS
(Name of Club) and Iron County for the purpose of operating a snowmobile/ATV trail on land described below
owned by DENNIS ELEDLLA (Name of Land Owner)
The trail can be open for public use between December 1 st and March 31 st (or Jan 1-Dec 31 if ATV). The club and/or County may need to access the trail prior to or after the dates described above to perform trail maintenance and/or inspections.
Legal Land Description of trail location: T. <u>47</u> N R. <u>/</u> E.
Section Number: 18
Description: Nw/SW (DACRes Trail 3
Duration of Agreement: FROM $OI/OH/2023$ TO $3!/O3/2024$ Day / Month / Year Day / Month / Year
Additional agreement requirements of land owner, if any: No ATU's

X	LAND OWNER Name; Dennis 3. G. Jalla	
	Address: 15866 N HW 182 SAXON, WI	∑ This is a State Funded
	Phone #: $7/5 - 209 - 0/33$	maintain the trail bed, brushing, and signage.
	Signature: <u>Lemi S. C. J. C.</u> Date: <u>4/11/3023</u>	This is a Club Trail for ATV Snowmobile Use. The responsible ATV/Snowmobile Clubs do not receive State Funding to maintain this trail but use their own funds to
	CLUB MEMBER	maintain as a courtesy to the trail users and businesses. Iron County is NOT responsible for maintenance.
	Address: 330 WHITESIde ST.	Funding in process.
	PENCE, WI 54550 Phone #: 6715_360.4243	Cc: landowner Snowmobile Club ATV Club Iron County Forestry
	Signature: 04/10/2023	