#58 Iron	n Co Trail 8 Mandatory Relocation (Cramer)				
State of Wisconsin	Motorized Recreation Grant Application				
Department of Natural Resources dnr.wi.gov	For: (choose all that apply)	Form 8700-159 (R 04/22)			
	ATV/UTV Trail Aid	Page 1 of 5			
Due Date: April 15	🗵 Snowmobile Trail Aid				

Notice: Completion of this form is required under Wisconsin Statutes 23.09(26) and 23.33. Failure to complete this form will result in denial of financial assistance. Personally identifiable information found on this form is not intended to be used for any other purpose. The Department of Natural Resources (DNR) may provide this information to requesters as required by Wisconsin's Public Records law {ss. 19.31 - 19.39, Wis. Stats.}.

Instructions: Applications may combine more than one source of be submitted for consideration of traditional ATV, UTV, Snowmobil Stewardship funding. Submit one copy of all forms and attachment necessary attachments. Send applications to your <u>Community Sen</u>									ly	
					See Pag	e 2 for	Category		N	umber
Section 1: Applicant Inform	ation							THAN PERSON		THE R. LANSING
Applicant / Organization Name	6			0	Check Re	ecipient:	Individual other th	an authorized	indiv	idual to act
Iron County Forestry Depar	tment			c	on behalf of the applicant. X Select if the same as applicant.					
Individual Authorized to Act on	Behalf of App	olicant	per Reso	lution (Check R	ecipient	Name (Name to	Appear on Ch	neck)	
Eric Peterson				I	Eric Pete	erson				
Title				1	Title					
Forest Administrator				I	Forest Administrator					
Address				A	Address					
607 3rd Ave N Suite 2				e	507 3rd	Ave N S	Suite 2			
City		State	ZIP Cod	le (City			Stat	e Z	IP Code
Hurley		WI	545	34 I	Hurley			W	I	54534
Telephone Number Email Address										
(715) 561-2697 icfadmin@ironcoun				ncounty	forest.o	rg				
Section 2: Project Informati	on Required		~		MURLES					
Project Title					Current Funded Miles New Miles (if applica			plicable)		
Trail 8 Cramer Lake Road Offset -						3.05 -1.0 (net)				
County	Townshi	Rang	je () E	Section	1/4 1/4	1/4	GPS Coordinat Lat. 46.212			÷
Iron	43 N	J 3	OW				Long90.07	4451		

Project Description Summary

The Iron County Forestry Department proposes to construct a snowmobile trail for 2.05 miles on County Forest for 1.27 miles utilizing old logging roads and .78 miles adjacent to Cramer Lake Rd on County Forest property off of the ROW. Historically, Trail 8 (Cramer Lake Rd) was an unplowed town road. The Town of Mercer is now required to plow the road as people are residing at Twin Lake. This project would eliminate 3.05 miles of funded trail and add 2.05 miles of funded trail along with two segments of route .39 miles on the north end and .73 on the south end for a net loss of 1.0 miles of trail. This is a snowmobile only trail.

Mandatory relocation.

 $\overline{|\mathbf{X}|}$ I certify that all maintenance land use agreements are on file.

		1.1						
Estimated Cos	t	LARDAN HILLARD				THE REAL PROPERTY OF		
Maintenance	Acquisition	Insurance	Development	Bridge Rehab.	Trail Rehab.	Total Estimated Cost		
(\$300.00)			\$25,053.05			\$24,753.05		
			Leave Blank - DNR	Use Only				
- a a		3	1.00	19.1				
Applicant Cert	ification				CONTRACTOR OF THE OWNER OF	and the second second		
Printed Name of	Authorized Officia	al	Offi	cial's Title				
Eric J Peterson	i.		For	Forest Administrator				
As the applicant	's authorized offici	al, I certify that, to	the best of my knowl	edge, the informat	ion in this applicat	tion is true and correct.		
2	the	\supset			4/4/2023			
1	1/2				. /			
Signature of	Authorized Officia	al		Date Prepared				

Iron County Forestry Department

Motorized Recreation Grant Application

Form 8700-159 (R 04/22) Page 5 of 5

Appendix B – Required for Trail/Qualified Troute Rehab, Reroute,	or Development						
Trail Rehab Qualified Troute New Trail X Tr	ail Reroute (Mandatory or Discretionary)						
County Township Range • E Section 1/4 1/4 1/4	GPS Coordinates: Lat. 46.212272						
Iron 43 N 3 OW 13	Long90.074451						
Funded Trail Name or Number (SNARS if applicable) Has this trail ever received development or rehabilitation funds in the							
8 past? O Ye	·						
Trail is located on: Length of Easement or Landowne	r Use Agreement Expiration Date						
O Private property Public property 	years						
Landowner Where Trail is Located	Telephone Number						
Iron County Forest	(715) 561-2697						
What other recreational trail uses are planned for this trail?							
none							
If there are other Recreational uses planned, how much of the trail development/rehab	. cost will be paid for by other users?						
How many miles would be affected if this project is not funded? Will this result in cl							
3.05 • Yes O No							
Is this a critical section to the overall trail system? Is there a reasonable alternative							
\odot Yes \bigcirc No The other alternative is to utilize the plowed route for 3.05 miles.							
Does any section of this trail Will this bridge require rehabilitation now contain a bridge? Yes No	What is the weight of your puller & drag/ No grading equipment?						
	lbs.						
○ Yes ● No Have you contacted your local <u>DNR Water Management Specialist (WMS)</u> regarding a permit?							
○ Yes ● No Is a permit needed? (Please provide any written correspondence from WMS.)							
Yes No Will this project be located near or cross any intermittent or perennial waterway? Surface Water Data Viewer							
Yes O No Will this project be located near or cross any wetland?							
Yes O No Will this project involve land disturbance – including clearing and grubbing – of 1 acre or more of land? (Less than 4/10th mile for a typical trail) <u>DNR Storm Water Contact List</u>							

Trail Project Detailed Description

2.05 miles of trail will be constructed with tree removal, brushing with fecon mower, stumping with excavator and shaping the trail with the dozer. 1.27 miles will follow old logging road and .78 miles will parallel Cramer Lake Road off of the ROW on County Forest property. Culverts may be installed for drainage. This trail will be snowmobile only and native soil will be used for shaping.

For use with Recreation Grant Application Forms

Project Name:		Prepared By:	Date
Trail 8 Cramer	Lake Road Offset	Tara Krall	04/04/2023
County	Project Applicant:	Landowner Name	Public
Iron	Iron County Forestry Department	Iron County Forestry	O Private

ļ	Indicate - (C) Contract , (F) Force Acct., (D) Donated	1		a an 1945 a chuir an 1947 a ch	ANTAL STREET
\downarrow	DEVELOPMENT PROJECT ITEMS List by individual item or break down by Use Areas (See Item List On Back Of This Form)	Quantity	Unit of Measure	Component Costs	Estimated Total Item Cost
(F)	Labor - Force Account	235	hr	\$39.35	\$9,247.25
(F)	dozer	80	hr	\$53.00	\$4,240.00
(F)	Skidsteer	55	hr	\$53.00	\$2,915.00
(F)	Fecon mower	55	hr	\$46.56	\$2,560.80
(F)	dumptruck	24	hr	\$60.00	\$1,440.00
(F)	equipment trailer	24	hr	\$25.00	\$600.00
(F)	pickup	20	hr	\$16.00	\$320.00
(F)	12"x24' culvert	3	ea	\$550.00	\$1,650.00
(F)	excavator	40	hr	\$52.00	\$2,080.00
				······································	
				·····	
		1	<u></u>	TOTAL\$	\$25,053.05

NOTE: For acquisition projects, complete the Acquisition Project Cost Estimate Section

ReRoute Ranking Tool

Guidelines for Applicant

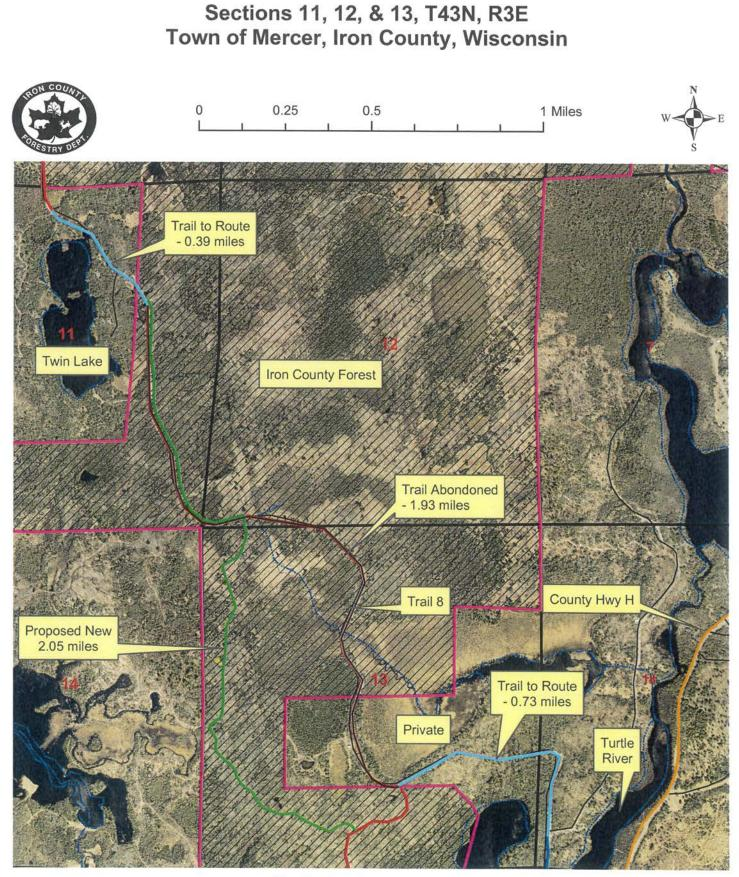
Complete this form for each trail relocation application you are submitting. Provide any additional documents not requested as part of the general application to substantiate your points other than the actual easements.

Guidelines for the Council

These are guidelines and will be reviewed by the Council yearly after each funding meeting. Any changes to the points changed by the Council, will be justified in writing to the County shortly after the funding meeting.

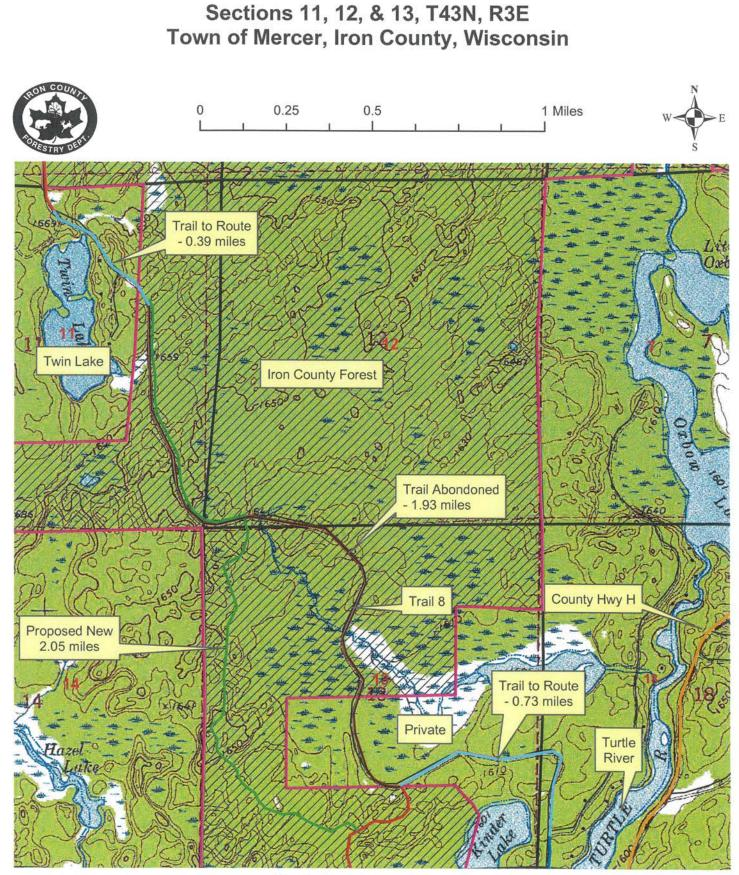
Category	Possible Points	Actual Points
Reason for ReRoute Discretionary Only (maximum points 5)	888888	
Municipality request	5	
Natural disaster	5	
Landowner request	3	
2 Length of Land Use Agreement (LUA) (maximum points 15)	××××××	<u> </u>
On public land (County, State, Federal) (with a written agreement)	17	17
20 years or more on private land or other public land	15	
10-19 years on private land or other public land	12	
6-9 years on private land or other public land	10	
3-5 years on private land or other public land	5	
3 Safety (maximum points 5)	888888	*****
Avoids Road Crossings	5	
Type of Trail (maximum points 10)		******
Corridor	10	
Non-Corridor	5	5
Miles Lost (maximum points 10)	8888888	
More than 5	10	*****
5 or less	5	5
Funds from Others or Other Grants (maximum points 10)	XXXXXX	
51% or greater - If RTP is granted	10	10
26-50%	5	
25% or less	2	
Mean Snowfall (maximum points 5)		888888
100" or more	$-\frac{1}{5}$	5
60" or more	3	
40" or more	2	
Less than 40"	1	
County Coordinator Priority Points (10 pts per County)	10	5
DEDUCTIONS Sub Tot		47
County Active Project Deduction (maximum deductions 10 points)	600000	200000
An snowmobile active project is one that has exceeded it's initial gran		RXXXXX
period.		XXXXX
One Project		
More than 1 project		
	-10	
I Pail Crossing		I
Rail Crossing Incomplete Application Deduction (Identified by CSS)	-10	

ATTACHMENT: One County snowmobile map with all bridge and trail projects identified



Iron County Forestry "Trail 8 Cramer Lake Road Offset"

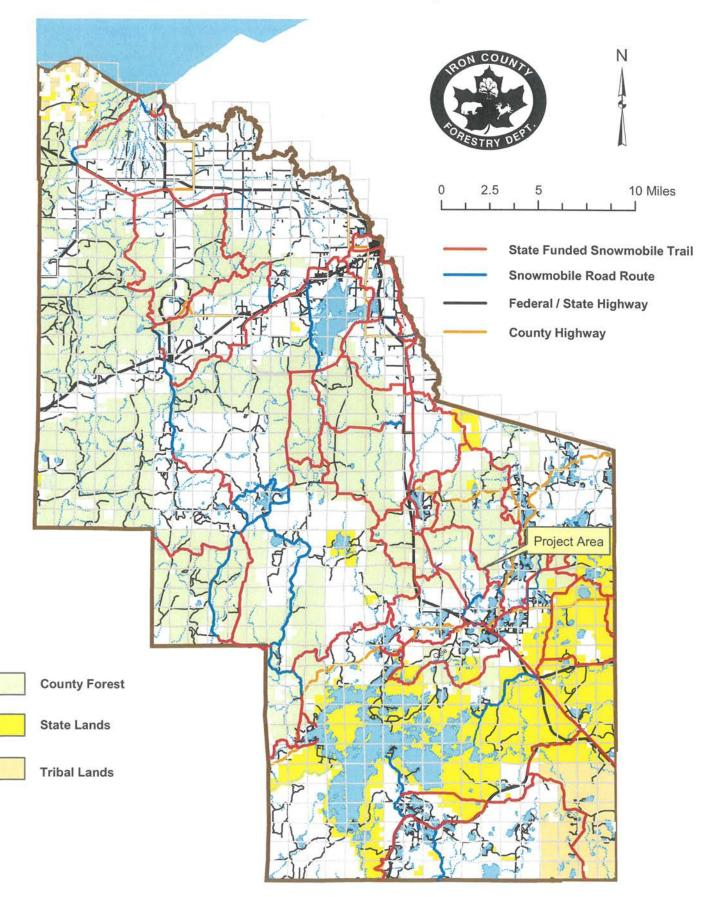
Map By: Iron County Forestry

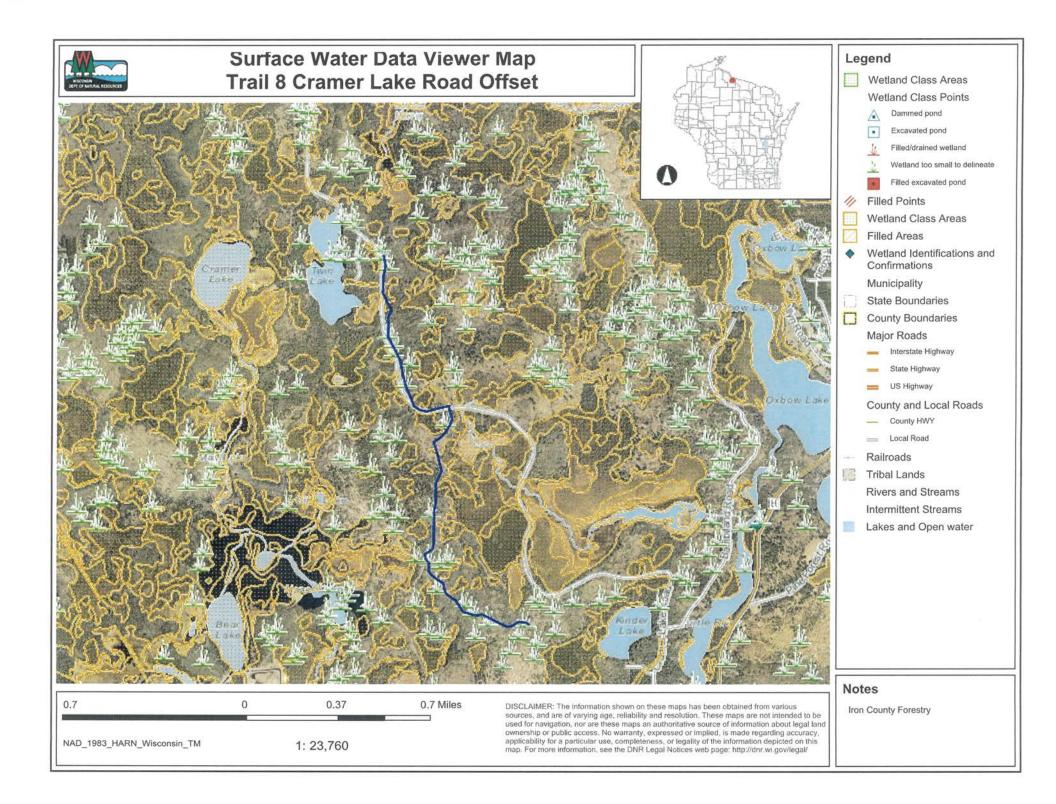


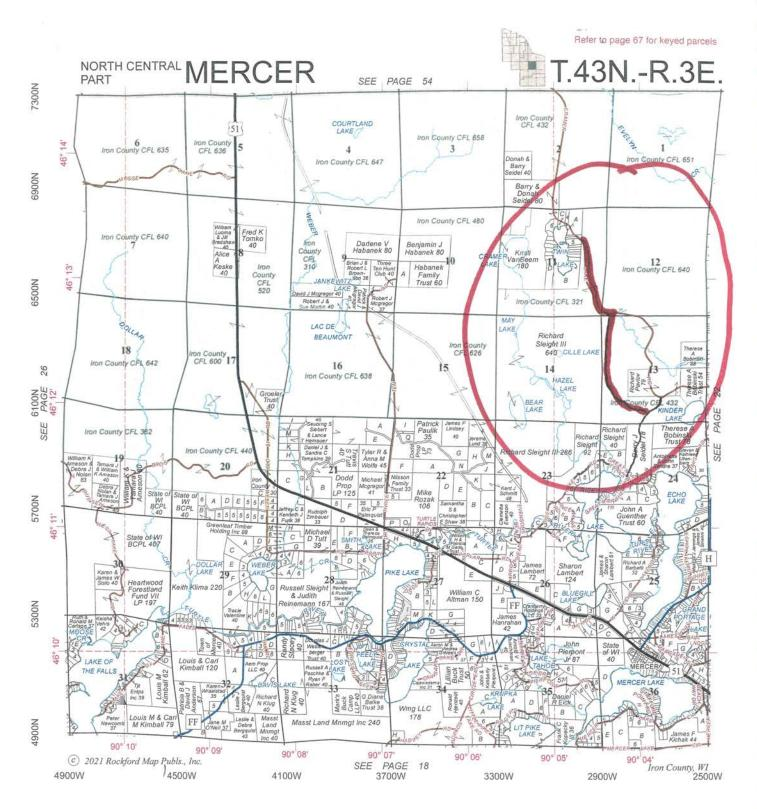
Iron County Forestry "Trail 8 Cramer Lake Road Offset"

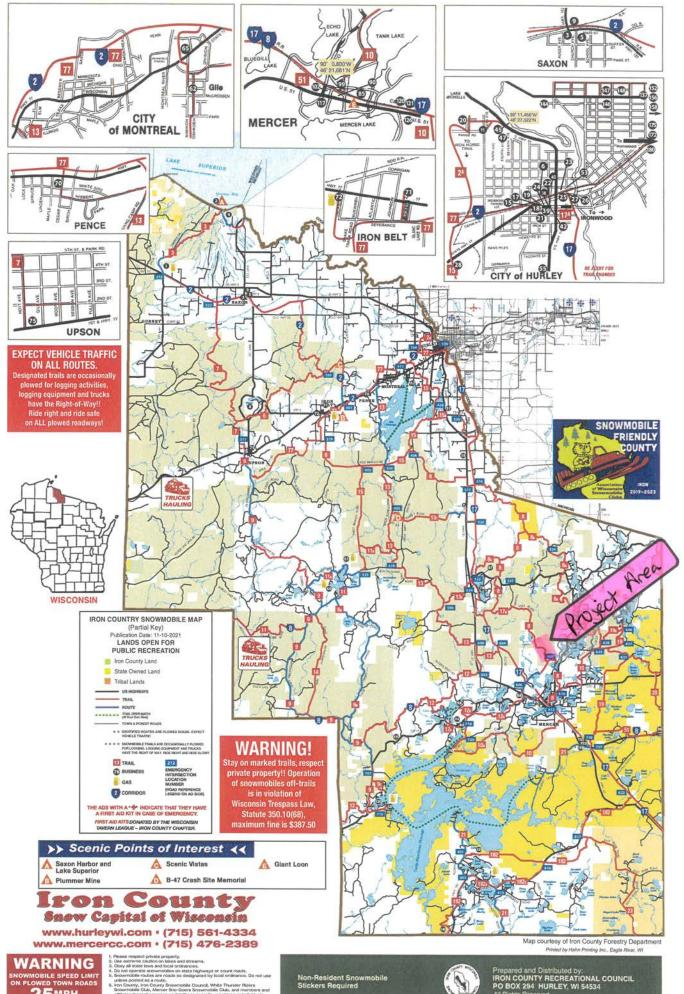
Map By: Iron County Forestry

Iron County Forestry "Trail 8 Cramer Lake Road Offset" Iron County Snowmobile System









Please respect protects - stress - development - developm

25мрн

Non-Resident Snowmobile Stickers Required

Resolution No. <u>3045</u>

AUTHORIZING THE SUBMITTAL OF APPLICATIONS FOR GRANTS TO ADMINISTER THE IRON COUNTY FOREST FOR THE YEAR 2023

WHEREAS, Iron County is eligible to apply for various grants from the Wisconsin Department of Natural Resources, Department of Commerce, Department of Economic Development, Coastal Management Program and the Federal Government Section 154 Corps of Engineers authority; and

WHEREAS, the grant applications must include maps, designs, specifications, work plans, and financial estimates;

NOW, THEREFORE, BE IT RESOLVED: that the Iron County Board of Supervisors hereby authorizes the Forest Administrator and County Clerk to submit applications to the above mentioned funding authorities for grants, including Knowles-Nelson Stewardship Grants for land acquisition, in aid to administer the Iron County Forest for the year, 2023, and

BE IT FURTHER RESOLVED: that the Iron County Board of Supervisors hereby approves the Iron County Forest Administrator to seek out and apply for any and all other grants in aid to administer the Iron County Forest as they become available and depending on the County's eligibility.

RESPECTFULLY SUBMITTED BY THE IRON COUNTY FORESTRY COMMITTEE FOR CONSIDERATION BY THE IRON COUNTY BOARD OF SUPERVISORS ON DECEMBER 13, 2022, AT THEIR REGULAR FORESTRY COMMITTEE MEETING.

Adoption moved by Board Member	Thomas
Seconded by Board Member	Hanson

Resolution declared adopted this _ Zo th day of _ Secon ben, 2022.

BY:

Joseph Pinardi, Chairman

ATTEST:

Michael J. Saari, Clerk