#48 Vilas Co Northstar Trail Rehab State of Wisconsin **Motorized Recreation Grant Application** Department of Natural Resources For: (choose all that apply) Form 8700-159 (R 12/18) dnr.wi.gov ☐ ATV/UTV Trail Aid Page 1 of 5 Due Date: April 15 Motorized Stewardship - 20% County match required Notice: Completion of this form is required under Wisconsin Statutes 23.09(26) and 23.33. Failure to complete this form will result in denial of financial assistance. Personally identifiable information found on this form is not intended to be used for any other purpose. The Department of Natural Resources (DNR) may provide this information to requesters as required by Wisconsin's Open Records law (ss. 19.31 - 19.39, Wis. Stats.). **DNR Use Only** Instructions: Applications may combine more than one source of funds. They may be submitted for consideration of traditional ATV, UTV, Snowmobile and Motorized Category Number Stewardship funding. Submit one copy of all forms and attachments. See Page 2 for necessary attachments. Send applications to your Community Services Specialist. Section 1: Applicant Information Applicant / Organization Name Check Recipient: Individual other than authorized individual to act on behalf of the applicant. Vilas County Parks and Recreation Select if the same as applicant. Individual Authorized to Act on Behalf of Applicant per Resolution Check Recipient Name (Name to Appear on Check) Todd Bierman Title Title Park and Recreation Supervisor Address Address 330 Court Street City State ZIP Code City State ZIP Code Eagle River WI 54521 Telephone Number Email Address (715) 479-5160 tobier@vilascountywi.gov Section 2: Project Information Required for all Projects **Project Title Current Funded Miles** New Miles (if applicable) Northstar Trail Rehab 499.6 County GPS Coordinates: Township Range Section 1/4 1/4 1/4 ● E Lat. OW Vilas 41 N 8 2 Long. **Project Description Summary** Vilas County is proposing to rehab approximately 10 miles of Corridor Trail 8 From TIN # 227 to TIN # 801, Corridor Trail 7 from TIN # 801 to TIN # 802 and Corridor Trail 6 from TIN # 802 to TIN # 888. This trail has been used as a snowmobile trail for 40+ years. The project will consist of improving tight corners with limited sight distances and improve slopes on the hills. There is a developmental cost and there are no bridges on this trail section. Maintenance of this trail has been and will be done by the Sayner Barnstormers snowmobile club. This trail will be groomed with AAA-2 grooming equipment. I certify that all maintenance land use agreements are on file. **Estimated Cost Total Estimated Cost** Maintenance Acquisition Insurance Development Bridge Rehab. Trail Rehab. \$65,462.20 \$65,462.20 Leave Blank - DNR Use Only **Applicant Certification** 

Printed Name of Authorized Official

Todd Bierman

Vilas County Parks and Recreation Supervisor

As the applicant's authorized official, I certify that, to the best of my knowledge, the information in this application is true and correct.

Q/Q8/2024

Signature of Authorized Official

Date Prepared

## **Motorized Recreation Grant Application**

Form 8700-159 (R 12/18)

Page 5 of 5

Appendix B – Requir	ed for I	rail/Qu	alified	I Irou	ute Ken	ab, Rei	route, c	or Deve	elopment		
County	To	ownship	Range	O.	Section	1/4 1/4	1/4	1000	ordinates:		
Vilas		42 N	8	●E	2			Lat. Long.			
Funded Trail Name or Number (SNARS if applicable)  Has this trail ever received development or rehabilitation funds in the											
Corridor Trail 7&8 Past? Yes • No Year:\$											
Trail is located on:			L	.ength	of Easem	ent or La	andowne	r Use Agı	reement	Expiration	Date
<ul><li>Private property</li></ul>	<ul><li>Public  </li></ul>	property					5		years	11/3	30/2024
Landowner Where Trail is I	Located							Telephor	ne Number		
State of Wisconsin/Town of Plum Lake											
What other recreational tra	il uses are	planned	for this	trail?							
None at This Time											
If there are other Recreation	nal uses p	lanned, h	now mu	ch of tl	ne trail de	velopme	nt/rehab.	cost will	be paid for l	y other use	ers?
How many miles would be	affected if	this proje	ect is no	t funde	ed? V	Vill this re	sult in cl	osure of a	a trail?		
0 Yes ● No											
Is this a critical section to the	he overall t	trail syste	m?		re a reas	onable al	ternative	?			
Yes    No				No							
Does any section of this trail  Will this bridge require rehabilitation now  What is the weight of your puller & drag/								r puller & drag/			
contain a bridge?		or in	the nex	xt few y	years?	() Yes (		No g	rading equip	ment?	
	es 💿 No						.03				lbs.
Yes No Have you contacted your local <u>DNR Water Management Specialist (WMS)</u> regarding a permit?											
Yes No Is a permit needed? (Please provide any written correspondence from WMS.)											
Yes No Will this project be located near or cross any intermittent or perennial waterway? Surface Water Data Viewer											
Yes  No Will this project be located near or cross any wetland?											

#### Trail Project Detailed Description

Vilas County is proposing to rehab approximately 10 miles of Corridor Trail 8 From TIN # 227 to TIN # 801, Corridor Trail 7 from TIN # 801 to TIN # 802 and Corridor Trail 6 from TIN# 802 to TIN # 888. This trail has been used as a snowmobile trail for 40+ years. The project will consist of improving tight corners with limited sight distances and improve slopes on the hills. There is a developmental cost and there are no bridges on this trail section. Maintenance of this trail has been and will be done by the Sayner Barnstormers snowmobile club. This trail will be groomed with AAA-2 grooming equipment.

State of Wisconsin Department of Natural Resources PO Box 7921, Madison WI 53707-7921 dnr.wi.gov

## **Recreation Grant Project Cost Estimate Worksheet**

Form 8700-014 (R 07/14)

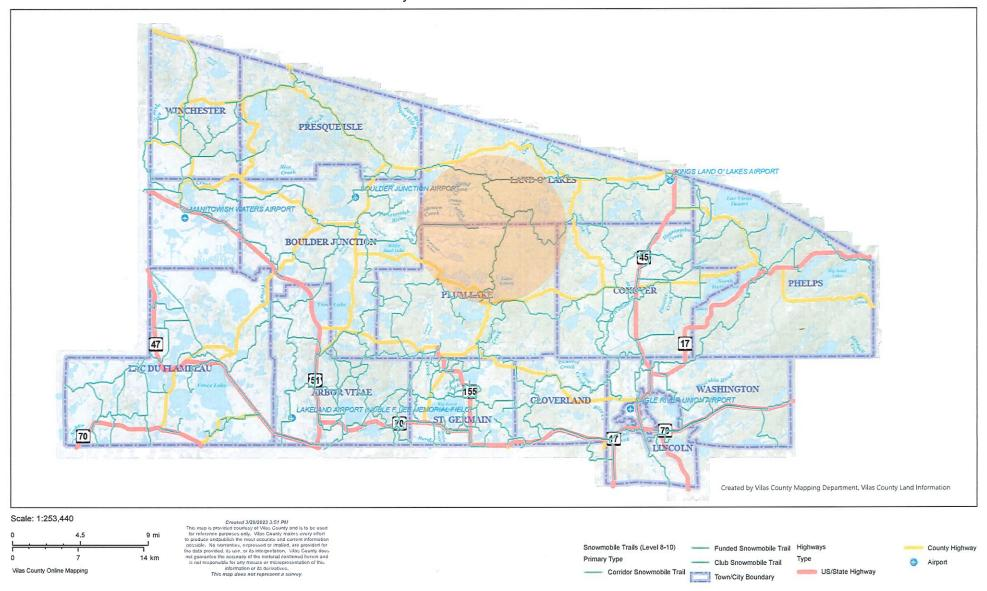
Page 1 of 2

For use with Recreation Grant Application Forms

Project Name:		Prepared By:	Date
North Star Rehab		Todd Bierman	02/28/2024
County	Project Applicant:	Landowner Name	Public
Vilas	Vilas County Parks and Recreation	State of Wisconsin/Town of Plum Lake	O Private

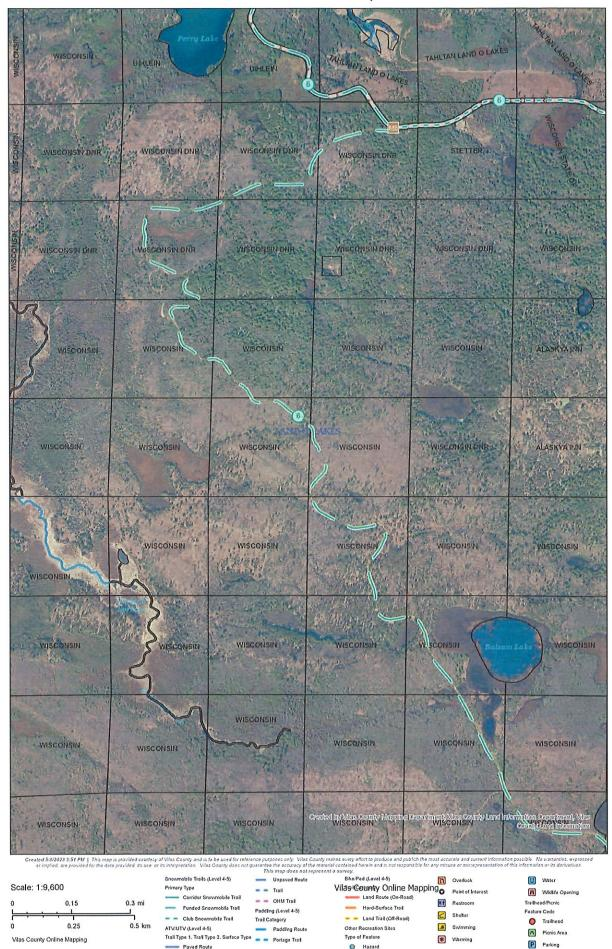
$\downarrow$	DEVELOPMENT PROJECT ITEMS  List by individual item or break down by Use Areas  (See Item List On Back Of This Form)	Quantity	Unit of Measure	Component Costs	Estimated Total Item Cost
(C)	Pit Run	300	cuyd	\$28.65	\$8,595.00
(C)	Road Gravel	300	cuyd	\$53.45	\$16,035.00
(C)	Breaker Run	300	cuyd	\$58.26	\$17,478.00
(C)	Wetland Delineation	1	each	\$6,000.00	\$6,000.00
(C)	Storm Water Permit and Plan	1	each	\$10,000.00	\$10,000.00
(C)	Dump Truck	6	hrs	\$85.16	\$510.96
(C)	Dozer	30	hrs	\$123.35	\$3,700.50
(C)	Excavator	10	hrs	\$155.00	\$1,550.00
(C)	Skid Steer w/ Bucket	10	hrs	\$45.85	\$458.50
(C)	Tractor W/ Boom Brush Cutter	12	hrs	\$94.52	\$1,134.24
				TOTAL\$	\$65,462.20

## Vilas county Snowmobile Trails/North Star Rehab

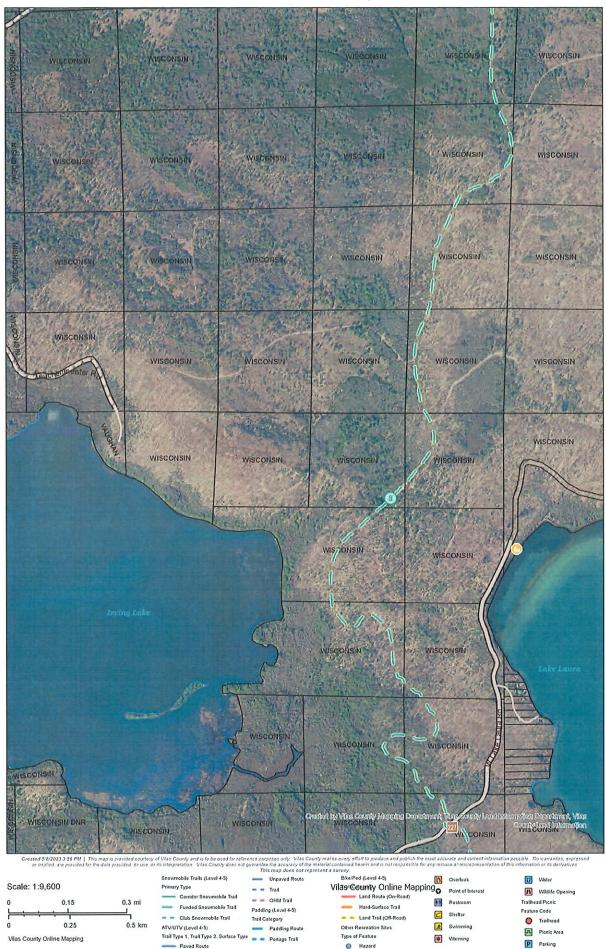




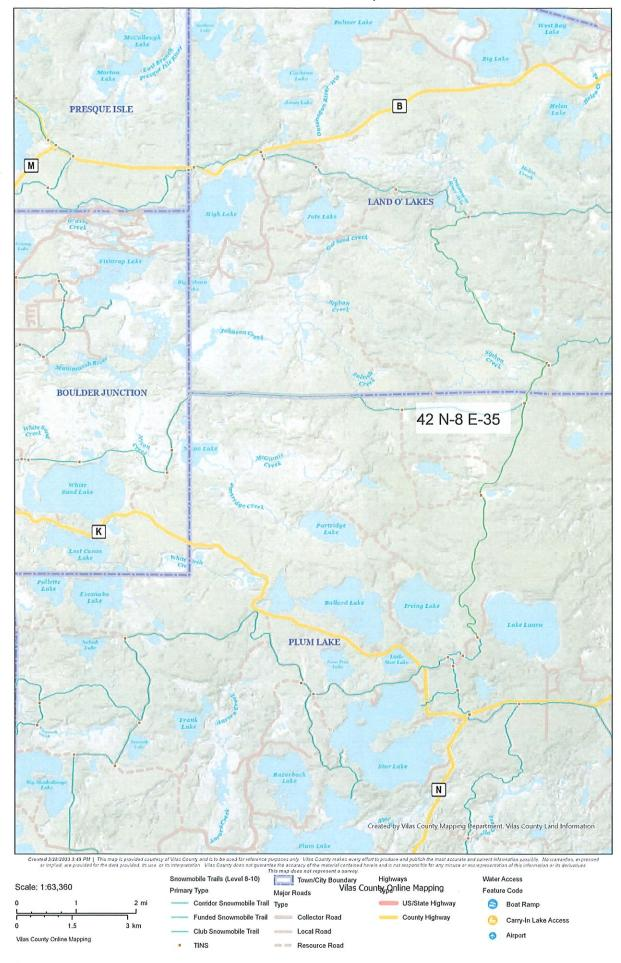
#### North star Rehab North point



### North star Rehab South point

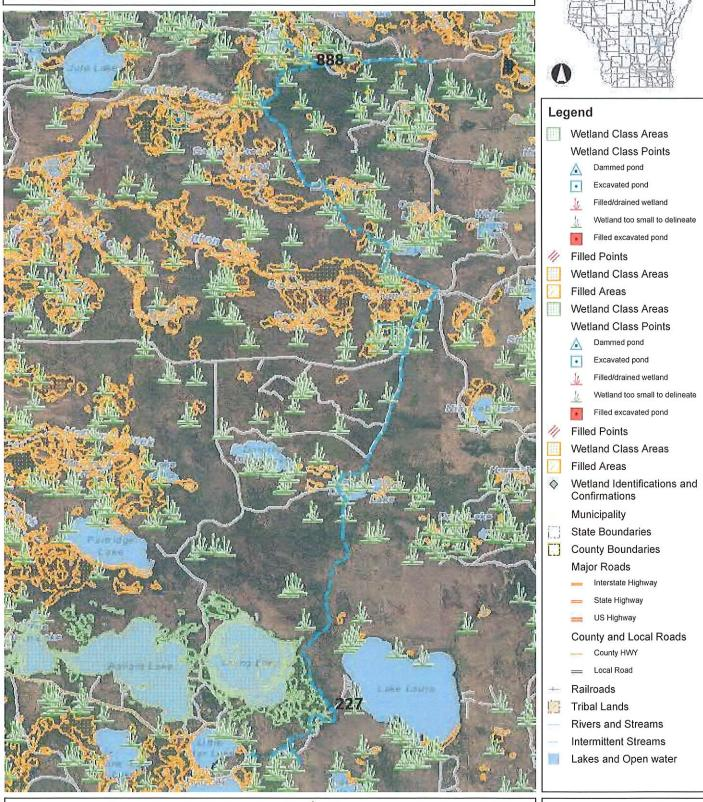


# North Star Rehab Topo





### North Star Rehab Wetland



NAD\_1983\_HARN\_Wisconsin\_TM

2.0

DISCLAIMER: The information shown on these maps has been obtained from various sources, and are of varying age, reliability and resolution. These maps are not intended to be used for navigation, nor are these maps an authoritative source of information about legal land ownership or public access. No warranty, expressed or implied, is made regarding accuracy, applicability for a particular use, completeness, or legality of the information depicted on this map. For more information, see the DNR Legal Notices web page: http://dnr.wi.gov/legal/

1.00

2.0 Miles

1:63,360

0

Notes











