rint... Save...

#33 Price County Deer Creek Bridge Rehab

State of Wisconsin
Department of Natural Resources
dnr.wi.gov

Motorized Recreation Grant Application For: (choose all that apply)

Form 8700-

Form 8700-159 (R 04/22)

Page 1 of 5

Due Date: April 15

☐ ATV/UTV Trail Aid

Snowmobile Trail Aid

Lat.

45.754843

-90.408849

Notice: Completion of this form is required under Wisconsin Statutes 23.09(26) and 23.33. Fifinancial assistance. Personally identifiable information found on this form is not intended to be Noticed Resources. (DNR) may provide this information to requesters as required by Wisconsider.	e used for any other purpose. The Department of
Natural Resources (DNR) may provide this information to requesters as required by Wisconsin	Is Public Records law (ss. 19.31 – 19.39, Wis. Stats.)
Instructions: Applications may combine more than one source of funds. They may	DNR Use Only
be submitted for consideration of traditional ATV, UTV, Snowmobile and Motorized	Category

Stewardship funding. Submit one copy of all forms and attachments. See Page 2 for necessary attachments. Send applications to your Community Services Specialist. Section 1: Applicant Information Applicant / Organization Name Check Recipient: Individual other than authorized individual to act on behalf of the applicant. Price County Snowmobile Trails Association Select if the same as applicant. Individual Authorized to Act on Behalf of Applicant per Resolution Check Recipient Name (Name to Appear on Check) Evan Lund Same Title Title Snowmobile Coordinator Address Address 104 S Eyder Ave City ZIP Code State City State ZIP Code **Phillips** WI 54555 Telephone Number Email Address 715-339-2550 lcd@co.price.wi.us Section 2: Project Information Required for all Projects **Project Title Current Funded Miles** New Miles (if applicable) Old 13 Deer Creek Snowmobile Bridge **GPS Coordinates:** Township Range County Section 1/4 1/4 1/4

Project Description Summary

Price

The Price County Snowmobile Trails Association is planning to repair a snowmobile bridge that crosses Deer Creek in the Town of Worcester, in central Price County. New pilings and new boards/wood repairs are needed for this project to make it safe and stable. The pilings on the existing bridge are turning to the side, causing the bridge to slide off. Being located in a wetland, the pilings will simply be replaced by new driven pilings and no new fill will be placed. The bridge is only used as a snowmobile bridge during the snowmobile season. The existing bridge is 50'x12'. Silt fence will be placed along the creek during construction to ensure no erosion occurs. The area impacted will be contained in the 50'x12' the bridge sits over.

** Per County, project has been changed to replacing the entire bridge

19

NE -

SE -

State on file.

● E

OW

1

38 N

Estimated Cos	st			CARLES TO THE REAL PROPERTY.	THE REAL PROPERTY.	
Maintenance	Acquisition	Insurance	Development	Bridge Rehab.	Trail Rehab.	Total Estimated Cost
			Leave Blank - DNF	R Use Only		
			THE STATE OF THE S			\$67,000
Applicant Cer	tification	明李大家解并将斯		大多点不多多的	MITTER STATE	
Printed Name of	of Authorized Offici	ial	Of	ficial's Title	. 0	
Evan	Lund			Snovmobile	Coordinato	

As the applicant's authorized official, I certify that, to the best of my knowledge, the information in this application is true and correct.

Signature of Authorized Official

Date Prepared

Motorized Recreation Grant Application

Form 8700-159 (R 04/22)

Page 3 of 5

Appendix A – Required for Bridge Rehab/Replace	ce, New, or Reroute with New Bridge		
⊠ Bridge Rehab/Replace	Reroute with new bridge		
County Township Range S	ection 1/4 1/4 GPS Coordinates:		
Price $\boxed{}$ 38 N 1 \bigcirc W	19 NE SE Lat. 45.754843 Long. 90.408849		
Water Body Name	Bridge Name County Inventory Number		
Deer Creek	Old 13 Hay Creek Snowmobile Bridge Price #31		
Funded Trail Name or Number (SNARS if applicable)	Has this bridge site ever received development or rehabilitation funds		
112	in the past? Yes No Year: 2008 \$ 25,000.00		
Bridge is located on: Private property	Old Bridge/Culvert Size 52ft x 12ft		
Public property	New Bridge/Culvert Size		
Landowner Where Bridge is Located	Telephone Number Length of Trail Use Agreement (5 year		
Price County Forestry	5 years minimum)		
Current maximum load 12,000 lbs. Age of Br	ridge Bridge Material		
Proposed maximum loadlbs.	Wood		
	Club Contact Telephone Number		
	Frank Dusek 715-339-3883		
Do you have your trail bridges posted as to maximum load? Yes No 9	What is the maximum load of the other bridges on the system if groomed with this bridge?		
What is the weight of your puller & drag/grading equipment?	Varies		
14000			
What other recreational trail uses are planned for this bridge?			
None			
If there are other Recreational uses planned, how much of the bridge cost will be paid for by non-snowmobile or non-ATV users?			
Yes			
Yes			
Yes			
Yes No Will an H & H (hydrologic and hydraulic) stud			

Bridge Project Detailed Description

The Price County Snowmobile Trails Association is planning to repair a snowmobile bridge that crosses Deer Creek in the Town of Worcester, in central Price County. New pilings and new boards/wood repairs are needed for this project to make it safe and stable. The pilings on the existing bridge are turning to the side, causing the bridge to slide off. Being located in a wetland, the pilings will simply be replaced by new driven pilings and no new fill will be placed. The bridge is only used as a snowmobile bridge during the snowmobile season. The existing bridge is 50'x12'. Silt fence will be placed along the creek during construction to ensure no erosion occurs. The area impacted will be contained in the 50'x12' the bridge sits over.

Due to condition of the bridge pilings and the weight rating, County has changed the application to a bridge replacement.

Motorized Recreation Grant Application

Form 8700-159 (R 04/22)

Page 4 of 5

		Bridge	Structure		
A CONTRACTOR OF THE STATE OF TH		Quote	1		Quote 2
		Steel	Wooden		
Bridge Dimensions	:	50'x1	2'		30'x12' with 2-25'x12'
Bridge Manufacture	er: Anderson	Bridges		Custom Ma	nufacturing Inc.
Design Weight Loa	d	2	5000 lbs.		25000 lbs.
Cost of Structure:	1. Engineering	\$ 4000			\$ 3500
	2. Structure	\$44000			\$ 88100
	Subtotal	\$			\$
		Quote	1		Quote 2
	•	Contractor or	○ Sponsor	()	Contractor or O Sponso
Installation Costs:		Estima	ite		Estimate
 Engineering 		\$			\$
Site Prepara	tion	\$ 5000			\$
3. Abutments		\$ 7000	_		\$
Pilings/Piers		\$	_		\$
Approaches		\$			\$
Riprap		\$ 2000			\$
7. Labor		\$ 5000			\$
Equipment F	Rental	\$			\$ 1200
9. Culverts		\$			\$
10. H & H Study		\$			\$
11. Wetland Del	neation	\$			\$
12. Other Delive	erv	\$			\$ 1400
	Subtota	I \$			\$
		st \$ 67,000			\$ 111,200
For the appli	cation grant, yo	u must tak	e the lowest	t of the two	o quotes.
Entire Deck and	Railing Projects		○ Contractor	○ Sponsor	Club
Bridge Dimensions					
Design Weight Loa	d		lbs.		
Materials		\$			
2. Labor		\$			
	Tota	I ¢			



111 Willow Street Colfax, WI 54730 (715) 962-2800 FAX: (715) 962-2801

PROPOSAL

July 19, 2023

To: Price County Snowmobile Trail Administrator

Re: Deer Creek Snowmobile Bridge Budget

1 - 50' x 12' (clear width) arched steel truss bridge

Design Standards: AASHTO

• Diagonals per Panel: 1

Clear width: Inside face structural elements at deck level

• End Vertical: Square

Bearings: Equal Elevations

Steel Grade: A588

Deck: #1 Southern Yellow Pine (.40 ACQ)

Safety Rails: Horizontal (4" opening)

Installation: Steel Piling

Loads: 85 psf live load - 35 psf wind load - 25,000 lbs. vehicle load

FOB: Price Co., WI

Engineered Drawings State Seal: Wisconsin

Price------\$67.000

	Structure (Steel Truss)	\$44,000
•	Engineering	\$4,000
•	Soil Testing	\$0
•	Site Prep	\$5,000
•	Abutments	\$7,000
•	Labor	\$5,000
•	Rip Rap	\$2,000

******This price is for budgetary purposes only*******

Please call with any questions.

Thank you,

Kory S. Weathers



Custom Manufacturing, Inc.

606 Delco Drive, P.O. Box 279 Clinton, WI 53525

608-676-2282 Fax: 608-676-2283

tina@custommfginc.com



Please Indicate The Above Number When Ordering

Date: July 21, 2023	Salesperson: Tina Forrest
Inquiry Date:	Inquiry Number

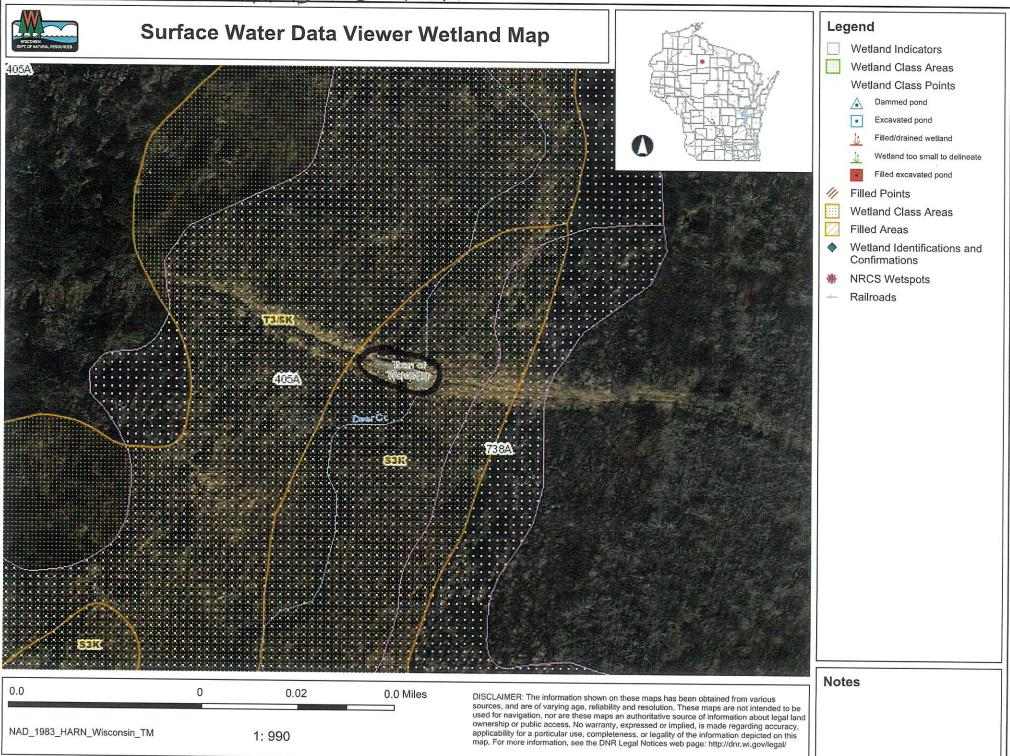
To: Price County
Land Conservation Department
104 S. Eyder Ave. Room 203
Phillips. WI 54555

Estimated Ship Dat – 12 weeks	e Shipped VIA Best way	F.O.B Clinton, WI	Terms Net 30	
]	Description	Price	Total
	2023 (Deer Creel	Grant Application c Snowmobile Bridge		
1	12' Wide - Double 42" Horizontal Rail:			
	On Galvanized Rise	r Pans (3' Legs) -	\$ 88,100.00	
	Stamped Engineered	l Drawings	3,500.00	
	Installation - Site Pro	eparation and Restoration	17,000.00	
	Equipment Rental		1,200.00	
	Delivery Charges		1,400.00	
		Total		
1	Above prices do not necessary permits	include sales tax or any		\$ 111,200.0
r F E	Bridge kit includes all crossmembers, which ed oxide primer finished treated lumber a ll Lumber is Pre-Stabridge Kit Meets VI DNR Guidelines	a are predrilled and have a sh, MCA Southern Yellow nd all hardware. nined		

We are pleased to submit the above quotation for your consideration. Should you place an order, be assured it will receive our prompt attention. This quotation is valid for <u>30</u> days. Thereafter it is subject to change without notice.

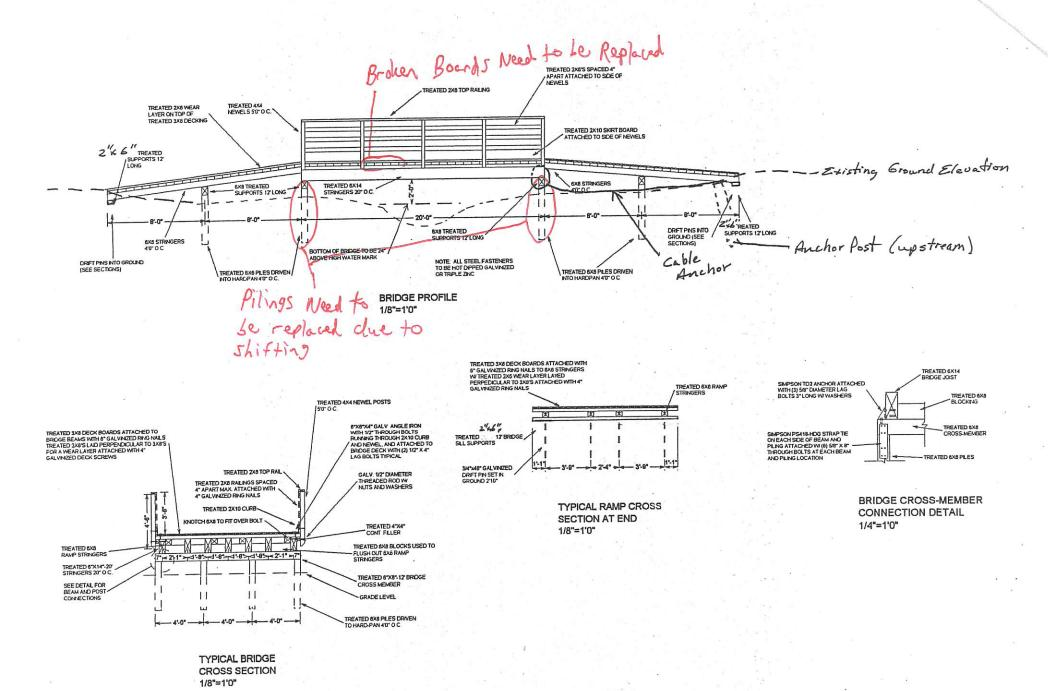
BY: Ima Forrest	ACCEPTED:	DATE;
-----------------	-----------	-------

1 13 Deer Geek

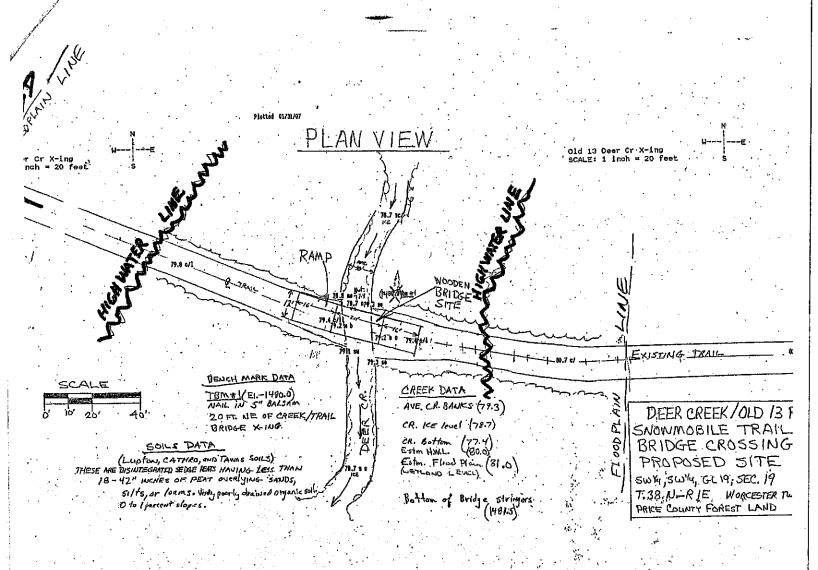


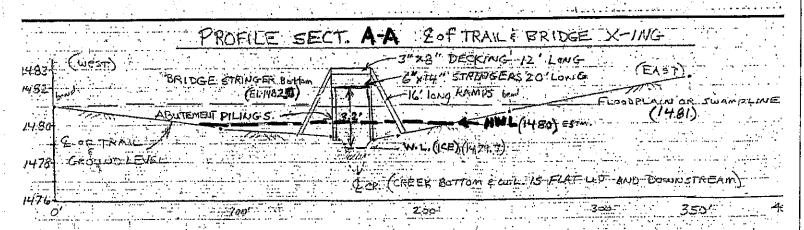
Dear Creak Snow) mobile. Bridge Legend **Surface Water Data Viewer Map** Wetland Indicators Wetland Class Areas Wetland Class Points Dammed pond Excavated pond Filled/drained wetland Wetland too small to delineate Filled excavated pond Filled Points Wetland Class Areas Filled Areas Wetland Identifications and Confirmations NRCS Wetspots Railroads Bridge Location **Notes** 0.0 0.02 0.0 Miles DISCLAIMER: The information shown on these maps has been obtained from various sources, and are of varying age, reliability and resolution. These maps are not intended to be used for navigation, nor are these maps an authoritative source of information about legal land ownership or public access. No warranty, expressed or implied, is made regarding accuracy, NAD_1983_HARN Wisconsin TM applicability for a particular use, completeness, or legality of the information depicted on this map. For more information, see the DNR Legal Notices web page: http://dnr.wi.gov/legal/ 1:990

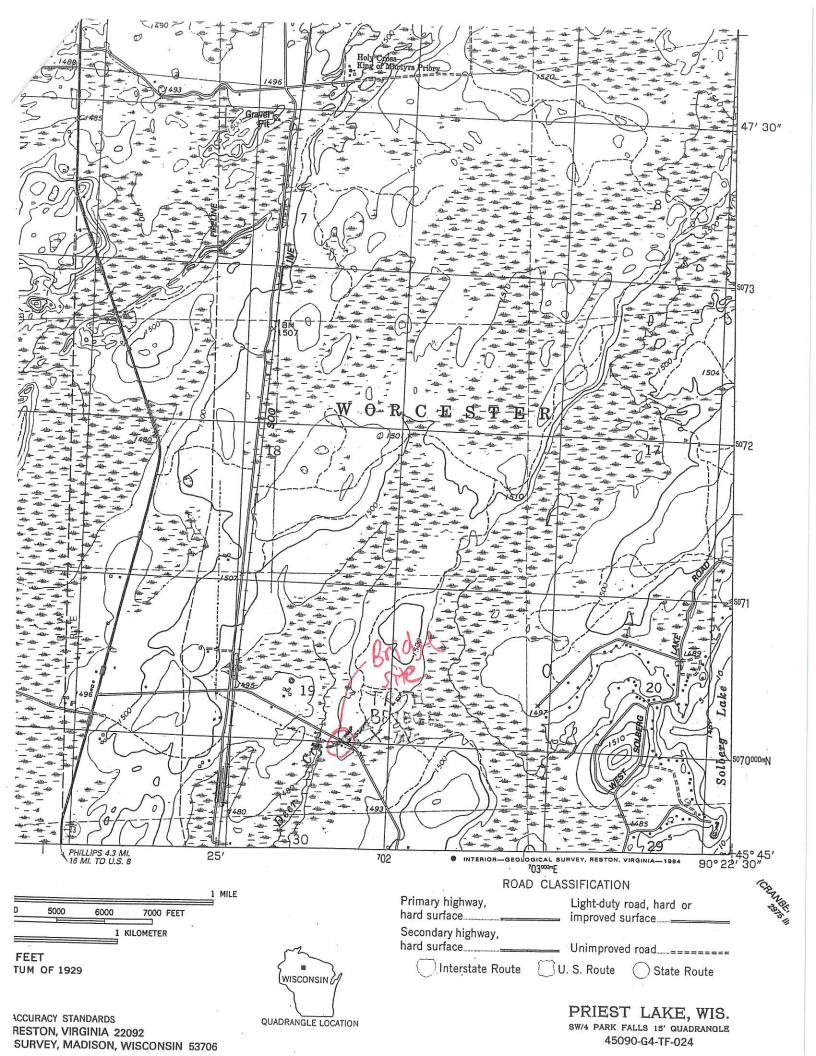




Existing Dear Creak snowmobile Bridge







Real Estate Price County Property Listing

Today's Date: 4/12/2023

Property Status: Current Created On: 2/22/2006 9:02:17 AM

Description	Updated: 1/8/2020
Tax ID:	21282
PIN:	50-034-4-38-01-19-1 01-000-10000
Legacy PIN:	034113305000
Map ID:	1025
Municipality:	(034) TOWN OF WORCESTER
STR:	S19 T38N R01E
Description:	19-38-1E NE1/4 SE1/4 GOVT LOTS 1, 2 10, 19 & 20
Recorded Acres:	502.744
Calculated Acres:	502.744
Lottery Claims:	0
First Dollar:	No
Waterbody:	Deer Creek - 034 Disappearing Creek - 034 Unnamed - 034
Zoning:	(A1) Agricultural
ESN:	506
Tax Districts	Updated: 2/22/2006
1	STATE OF WISCONSIN
50	PRICE COUNTY
034	TOWN OF WORCESTER
504347	SCHL-PHILLIPS
001500	TECHNICAL COLLEGE

Tax Districts	Updated: 2/22/2006
1	STATE OF WISCONSIN
50	PRICE COUNTY
034	TOWN OF WORCESTER
504347	SCHL-PHILLIPS
001500	TECHNICAL COLLEGE
Recorded Documents	Updated: 7/29/2015
□ WARRANTY DEED	
Date Recorded: 9/18/1957	<u>154891</u> 136D-23
ACREAGE CHANGE	
Date Recorded: 2/7/2019	
COUNTY FOREST LANDS	
Date Recorded: 3/17/1960	159933 1CFL-62
COUNTY FOREST LANDS	
Date Recorded: 3/18/1950	138939 1CFL-44
TAX DEED	
Date Recorded: 7/26/1949	137583 6TD-592
COUNTY FOREST LANDS	
Date Recorded: 3/22/1949	136773 1CFL-41
COUNTY FOREST LANDS	
Date Recorded: 3/15/1943	120877 1CFL-32
TAX DEED	
Date Recorded: 5/20/1942	119340 8TD-189
TAX DEED	
Date Recorded: 5/24/1940	115373 8TD-151
TAX DEED	
Date Recorded: 2/24/1939	113145 8TD-116
COUNTY FOREST LANDS	
Date Recorded: 3/20/1937	109602 1CFL-24
TAX DEED	
Date Recorded: 5/7/1936	<u>107788</u> 8TD-1
COUNTY FOREST LANDS	207.00 0.0 1
Date Recorded: 3/26/1935	105574 1CFL-22
	103374 ICI L-22
TAX DEED Date Recorded: 4/27/1933	101642_7TD-214
Date Necolded. 4/27/1933	<u>101042</u> /1D-214

A COUNTY FOREST LANDS

Ownership	Updated: 5/31/2012
PRICE COUNTY FOREST LAND	PHILLIPS WI

Billing Address:	Mailing Address:		
PRICE COUNTY FOREST	PRICE COUNTY FOREST		
LAND	LAND		
104 S EYDER AVE	104 S EYDER AVE		
PHILLIPS WI 54555	PHILLIPS WI 54555		

Site Address	* indicates Private Road
N/A	

Property Assessment		Updated: 4/8/2020		
2023 Assessment Detail				
Code	Acres	Land	Imp.	
W4-COUNTY FOREST CROP	502.744	0	0	

2-Year Comparison	2022	2023	Change
Land:	0	0	0.0%
Improved:	0	0	0.0%
Total:	0	0	0.0%

