#31 Price Co Hay Creek Bridge

State of Wisconsin Department of Natural Resources dnr.wi.gov

Due Date: April 15

Motorized Recreation Grant Application
For: (choose all that apply)

☐ ATV/UTV Trail Aid
☐ Snowmobile Trail Aid
☐ Form 8700-159 (R 04/22)
☐ Page 1 of 5

	■ philophologic - Security security					SHOWING	Julie 11	all Alu			
financial assistar	tion of this form is req nce. Personally identi es (DNR) may provide	iable info	rmation	found on this forn	n is not inte	nded to be	used for	any other	purpose.	The [Department of
Instructions: Applications may combine more than one source of the submitted for consideration of traditional ATV, UTV, Snowmobile Stewardship funding. Submit one copy of all forms and attachments necessary attachments. Send applications to your <u>Community Serv</u>				e and Motorized s. See Page 2 for			/ [ONR Use	Only		
						Categor	у			Number	
Section 1: Ap	plicant Informatio	n				(Marie)			town to	177	HAVING HATA
Applicant / Org	anization Name							other tha	n authori	zed in	dividual to act
Price County	Snowmobile Trai	ls Assoc	ciation		on behalf of the applicant.						
Individual Author	orized to Act on Beh	alf of Ap	plicant	per Resolution	Check R	ecipient l	Name (N	ame to A	ppear or	n Ched	ck)
Evan Lund											
Title					Title						
Snowmobile	Coordinator										
Address			-		Address						
104 S Eyder A	Ave										
City			State	ZIP Code	City					State	ZIP Code
Phillips			WI	54555							
Telephone Nun	nber		Email /	Address							
715-339-2550)		lcd@c	co.price.wi.us							
	oject Information F	Required	for al	Projects	And the	THE PERSON	(Cartella)	MTG STOY			(中)(1)(1)(1)(1)(1)(1)(1)(1)(1)(1)(1)(1)(1)
Project Title						Current	Funded	Miles	New Mil	les (if	applicable)
Miller Hay C	reek Snowmobile	Bridge		•							
County		Townshi	p Rang	ge Section	n 1/4 1/4	1/4	1	oordinate			
Price	_	36 N	1	● E○ W34	NE▼	NW▼	Lat. Long.	45.5653 -90.344			
Project Descri	ption Summary										
The Price Cou	anty Snowmobile	Trails A	ssocia	tion is planning	g on cons	tructing	a snown	nobile b	ridge ac	ross I	Hay Creek in
the Town of I	Hackett, located in	South-o	central	Price County.	There is	an existii	ng bridg	ge with e	xisting 1	fill, so	that will be
utilized for the	e new bridge. The	bridge	is to or	aly be used as a	a snowmo	bile brid	lge duri	ng the sr	nowmob	oile se	ason. The
design will co	nsist of a bridge v	vith 20'	in leng	th and 12' wide	e with tw	o 15'x12'	' ramps.	Disturb	ance wi	11 be 1	ninimal since
the bridge wil	l be anchored by o	lriven p	osts. S	ilt fencing will	be place	d along t	he river	during o	construc	tion t	o ensure no
erosion occurs	s. The area impact	ed will	be the	50' of which th	e bridge	crosses t	he river	. The are	ea where	e the l	oridge is
	pped wetland, so n										
*	3.≢					-	-	rovided	l, the b	ridge	will be a 60ft o
C I certify that	all maintenance lar	d use ac	areeme	nts are on file.	spai	n, 12ft w	vide.				
Estimated Cos									Ave Ave		
Maintenance	Acquisition	Insurar	nce	Developme	nt Br	idge Reha	ab. T	rail Reha	b.	Total I	Estimated Cost
				Leave Blank -	DNR Use	Only				01/	
Applicant Cort	ification										
Applicant Cert Printed Name o	f Authorized Official	PAT NEWS	NATURE OF THE PARTY.	经金融的经验。	Official's	Title		第二十四条	學業工程以外對		
Evan	1 1				4	domino	ila	(and	a de	,	
LASA!	lund					O Own MOD	116	DOID	MONDI		

As the applicant's authorized official, I certify that, to the best of my knowledge, the information in this application is true and correct.

Signature of Authorized Official

Date Prepared

Motorized Recreation Grant Application

Form 8700-159 (R 04/22)

Page 3 of 5

Appendix A – Required for Bridge Rehab/Replac	e, New, or Reroute with New Bridge				
⊠ Bridge Rehab/Replace	Reroute with new bridge				
County Township Range Se	ction 1/4 1/4 GPS Coordinates:				
Price 36 N 1 OW	NE NW Lat. 45.565338 Long90.344702				
Water Body Name	Bridge Name County Inventory Number				
Hay Creek	Pierrard N Fork Jump River Snowmot Price #2				
Funded Trail Name or Number (SNARS if applicable)	Has this bridge site ever received development or rehabilitation funds				
181	in the past? Yes No Year:\$				
Bridge is located on: Private property	Old Bridge/Culvert Size 25 feet x 12 feet, no ramps				
Public property	New Bridge/Culvert Size 60 feet x 12 feet clear span				
Landowner Where Bridge is Located	Telephone Number Length of Trail Use Agreement (5 year				
Gail and Mary Miller	5 years minimum)				
Current maximum load 12,000 lbs. Age of Brid					
Proposed maximum load 25,000 lbs. Unkown Wood					
	lub Contact Telephone Number				
	roy Larson				
	/hat is the maximum load of the other bridges on the system if roomed with this bridge?				
What is the weight of your puller & drag/grading equipment?	Varies Varies				
14000					
What other recreational trail uses are planned for this bridge?					
None					
If there are other Recreational uses planned, how much of the bridge cost will be paid for by non-snowmobile or non-ATV users?					
Yes	anagement Specialist (WMS) regarding a permit?				
Yes					
Yes					
Yes No Will an H & H (hydrologic and hydraulic) study be required?					

Bridge Project Detailed Description

The Price County Snowmobile Trails Association is planning on constructing a snowmobile bridge across Hay Creek in the Town of Hackett, located in South-central Price County. There is an existing bridge with existing fill, so that will be utilized for the new bridge. The bridge is to only be used as a snowmobile bridge during the snowmobile season. The design will consist of a bridge with 20' in length and 12' wide with two 15'x12' ramps. Disturbance will be minimal since the bridge will be anchored by driven posts. Silt fencing will be placed along the river during construction to ensure no erosion occurs. The area impacted will be the 50' of which the bridge crosses the river. The area where the bridge is located is mapped wetland, so no fill will be placed on site.

** Based on final quotes, bridge will be a 60ft x 12ft clear span bridge.

Motorized Recreation Grant Application Form 8700-159 (R 04/22) Page 4 of 5

		Bridge Structure	-
L	<u> </u>	Quote 1	Quote 2
Bridg	ge Dimensions:	35/px 15' Approache	60'X1Z'(clearwidt)
Bridg	ge Manufacturer: C		Anderson Bridges
Desi	gn Weight Load	25,000 lbs.	lbs.
Cost	of Structure: 1. Engine	man .	\$ 4,000.00
	2. Structu		\$ 63000.00
		Subtotal \$ 81400.00)	\$67,000.00
		Quote 1	Quote 2
			○ Contractor or ○ Sponsor
Insta	llation Costs:	Estimate	Estimate
1.	Engineering	\$	\$
2.	Site Preparation	\$ <u>/5,000.00</u>	\$ 5,000,00
3.	Abutments	\$	\$ 10,000.00
4.	Pilings/Piers	\$	\$
5.	Approaches	\$	\$
6.	Riprap	\$	\$ 2,006.00
7.	Labor	\$	\$ 5,000,00
8.	Equipment Rental	\$ /200,00	\$
9.	Culverts	\$	\$
10.	H & H Study	\$	\$
11.	Wetland Delineation	\$	\$
12.	Other	\$	\$
		Subtotal \$	\$
	To	otal Cost \$ 99,000.00	\$ 89,000.00
Eor		· · · · · · · · · · · · · · · · · · ·	
		ant, you must take the lowest of	the two quotes.
Entir	e Deck and Railing Proj	ects Contractor C	Sponsor O Club
Bridge	e Dimensions:		
esig)	n Weight Load	lbs.	
i. N	/laterials	\$	
2. L	abor	\$	
		Total \$	



To: Price County

Land Conservation Department 104 S. Eyder Ave. Room 203

Custom Manufacturing, Inc.

606 Delco Drive, P.O. Box 279

Clinton, WI 53525

608-676-2282 Fax: 608-676-2283

tina@custommfginc.com



Please Indicate The Above Number When Ordering

Date: July 20, 2023	Salesperson: Tina Forre		
Inquiry Date:	Inquiry Number		
	<u> </u>		

Phillips, WI 54555 Estimated Ship Date Shipped VIA F.O.B Terms 8 - 12 weeks Best way Clinton, WI Net 30 Description Price Total 2023 Grant Application Hay Creek Snowmobile Bridge 1 35' Bridge with 2 – 15' Approaches (75') 12' Wide - Double Decked -42" Horizontal Railings On Galvanized Sill Pans - 25,000# Load \$ 77,900.00 Stamped Engineered Drawings 3,500.00 Installation - Site Preparation and Restoration 15,000.00 **Equipment Rental** 1,200.00 **Delivery Charges** 1,400.00 Total \$ 99,000.00 Above prices do not include sales tax or any necessary permits Bridge kit includes all steel I-beams and crossmembers, which are predrilled and have a red oxide primer finish, MCA Southern Yellow Pine treated lumber and all hardware. All Lumber is Pre-Stained **Bridge Kit Meets** WI DNR Guidelines PUB-CF-2017 25,000# Load

We are pleased to submit the above quotation for your consideration. Should you place an order, be assured it will receive our prompt attention. This quotation is valid for 30 days. Thereafter it is subject to change without notice.

BY: Tina Forrest	ACCEPTED:	DATE:
------------------	-----------	-------



111 Willow Street Colfax, WI 54730 (715) 962-2800 FAX: (715) 962-2801

PROPOSAL

July 13, 2023

To: Price County Snowmobile Trail Administrator

Re: Hay Creek Snowmobile Bridge Budget

1 - 60' x 12' (clear width) steel truss bridge

• Design Standards: AASHTO

• Diagonals per Panel: 1

Clear width: Inside face structural elements at deck level

End Vertical: Square

Bearings: Equal Elevations

Steel Grade: A588/A847 (Unpainted self-weathering)

• Deck: #1 Southern Yellow Pine (.40 MCA)

• Safety Rails: Horizontal (4" opening)

Installation: Steel piling abutments

Loads: 85 psf live load - 35 psf wind load - 25,000 lbs. vehicle load

FOB: Price County, WI

Engineered Drawings State Seal: Wisconsin

Price	በበበ
-------	-----

•	Structure (Steel Truss)	\$63,000
•	Engineering	\$4,000
•	Soil Testing	\$0
•	Site Prep	\$5,000
•	Abutments	\$10,000
•	Labor	\$5,000
•	Rip Rap	\$2,000

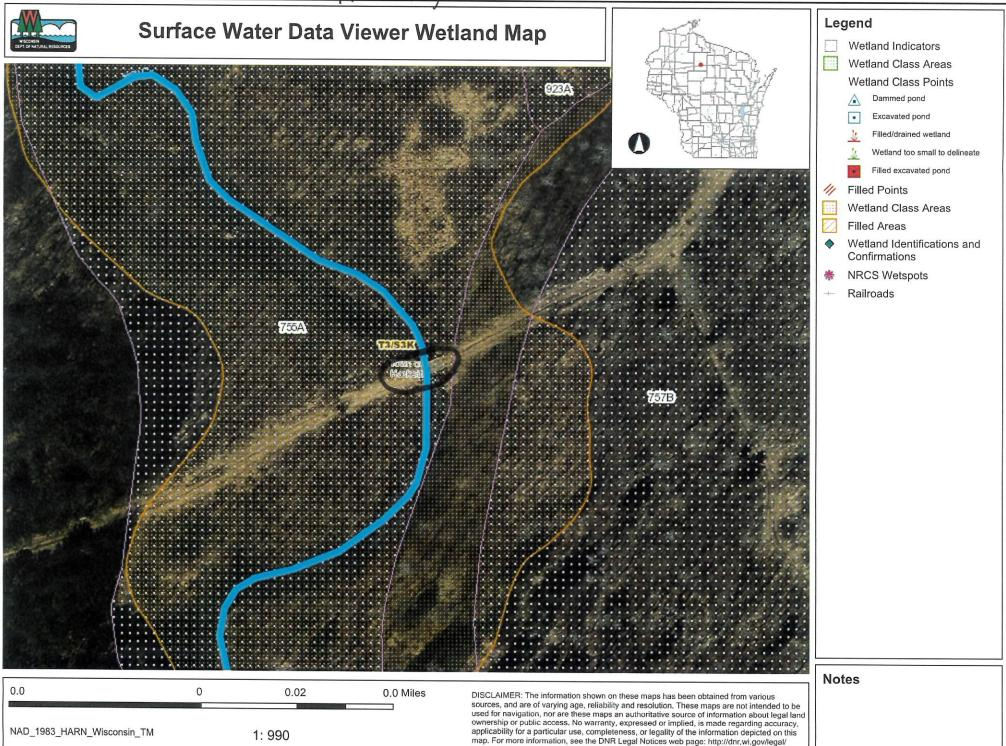
*******This price is for budgetary purposes only*******

Please call with any questions.

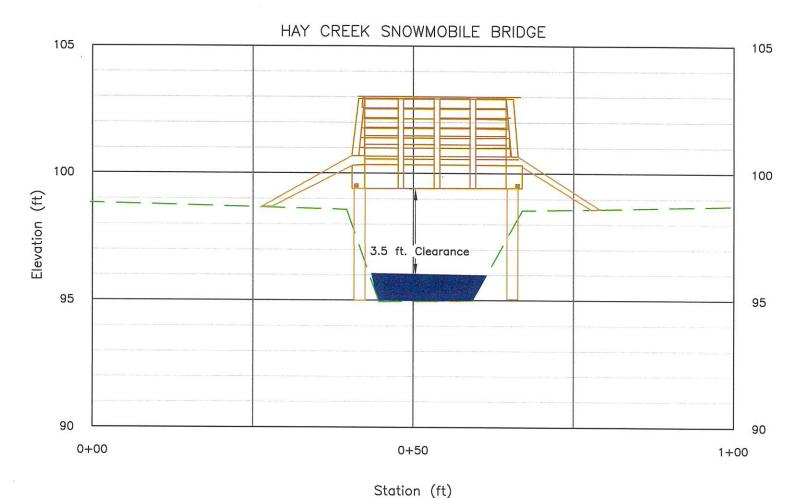
Thank you,

Kory S. Weathers

Miller Hay Creek



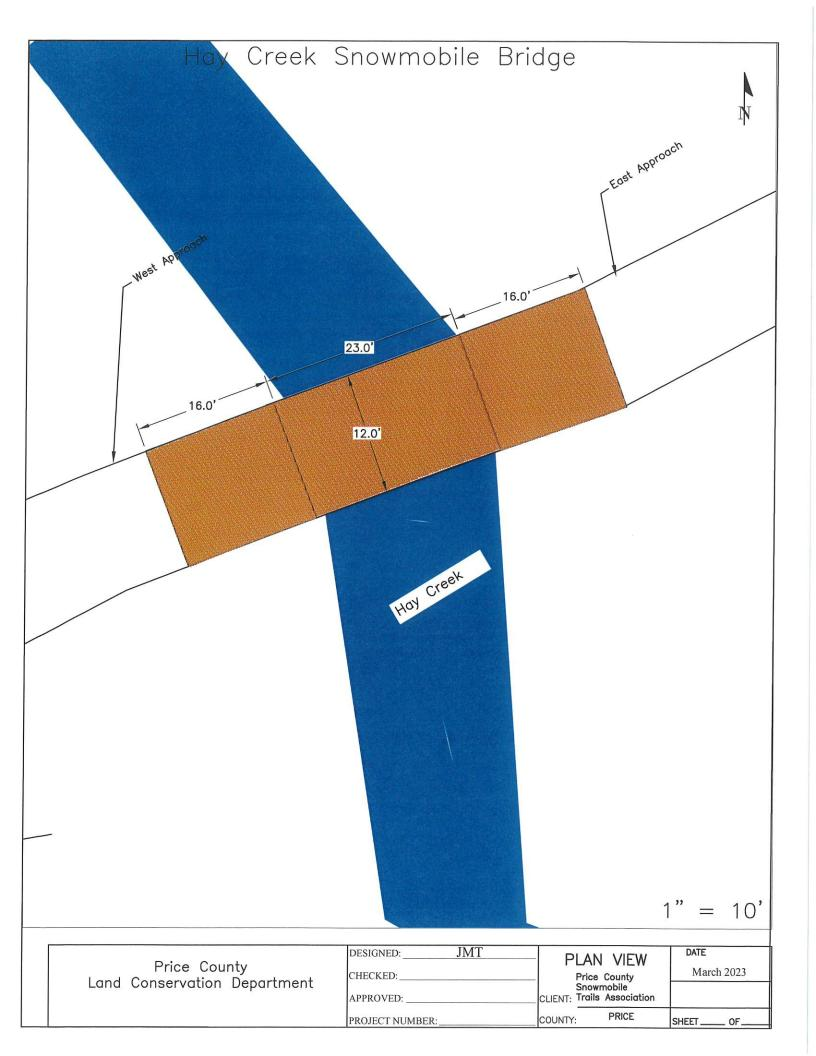
8	Land Conservation Department	Price County	60
PROJECT NUMBER:	APPROVED:	CHECKED:	DESIGNED: JMT
COUNTY: PRICE	Price County Snowmobile CLIENT: Trails Association		BROEII E VIEW
SHEET OF		March 2023	DATE



*Bridge structure dimensions shown in engineering drawing (see attached)

** Vertical Scale exaggerated 1:5.

Conceptual sketch— for DNR permitting purposes only. Placement of bridge does not take include a detailed hydrological study. The plan preparer is not responsible for design or safety of bridge structure.



Real Estate Price County Property Listing

Today's Date: 4/12/2023

Property Status: Current Created On: 2/22/2006 9:00:42 AM

Description	Updated: 1/3/2022
Tax ID:	9775
PIN:	50-016-4-36-01-34-2 01-000-10000
Legacy PIN:	016104507000
Map ID:	343
Municipality:	(016) TOWN OF HACKETT
STR:	S34 T36N R01E
Description:	34-36-1E NE-NW
Recorded Acres:	40.000
Calculated Acres:	0.000
Lottery Claims:	0
First Dollar:	No
Waterbody:	Hay Creek - 016
Zoning:	(RF1) Rural Residential-Forestry District
ESN:	512

Updated: 2/22/2006
STATE OF WISCONSIN
PRICE COUNTY
TOWN OF HACKETT
SCHL-PRENTICE
TECHNICAL COLLEGE

Recorded Documents	Updated: 1/25/2010
QUIT CLAIM DEED	
Date Recorded: 4/21/1993	266163 341R-310
WARRANTY DEED	
Date Recorded: 11/14/1991	259879 324R-415

Ownership	Updated: 1/3/2022
GAIL A & MARY M MILLER fmly Iv trst	PRENTICE WI

Billing Address:	Mailing Address:
GAIL A & MARY M MILLER	GAIL A & MARY M MILLER
fmly lv trst	fmly lv trst
PO BOX 118	PO BOX 118
PRENTICE WI 54556	PRENTICE WI 54556

Site Address	* indicates Private Road
N/A	

Property Assessment		Updated: 8/3/2016		
2023 Assessment Detail				
Code	Acres	Land	Imp.	
G5-UNDEVELOPED	13.000	2,800	0	
G6-PRODUCTIVE FOREST	27.000	35,100	0	
2-Year Comparison	2022	2023	Change	
Land:	37,900	37,900	0.0%	
Improved:	0	0	0.0%	
Total:	37,900	37,900	0.0%	

Property History	
N/A	

Haz Creek Bridge



Photos Taken
7/11/23



