#21 Jackson Northfield Bridge Relocation

State of Wisconsin **Motorized Recreation Grant Application** Department of Natural Resources **For:** (choose all that apply) Form 8700-159 (R 04/22) dnr.wi.gov Page 1 of 5 ☐ ATV/UTV Trail Aid Due Date: April 15 Snowmobile Trail Aid Notice: Completion of this form is required under Wisconsin Statutes 23.09(26) and 23.33. Failure to complete this form will result in denial of financial assistance. Personally identifiable information found on this form is not intended to be used for any other purpose. The Department of Natural Resources (DNR) may provide this information to requesters as required by Wisconsin's Public Records law (ss. 19.31 - 19.39, Wis. Stats.). **DNR Use Only** Instructions: Applications may combine more than one source of funds. They may be submitted for consideration of traditional ATV, UTV, Snowmobile and Motorized Number Category Stewardship funding. Submit one copy of all forms and attachments. See Page 2 for necessary attachments. Send applications to your Community Services Specialist. Section 1: Applicant Information Applicant / Organization Name Check Recipient: Individual other than authorized individual to act on behalf of the applicant. X Select if the same as applicant. Jackson County Forestry and Parks Individual Authorized to Act on Behalf of Applicant per Resolution Check Recipient Name (Name to Appear on Check) Jim Zahasky Jim Zahasky Title Title Jackson County Forestry and Parks Admin. Jackson County Forestry and Parks Admin. Address Address W9790 Airport Rd W9790 Airport Rd ZIP Code City State ZIP Code City State 54615 Black River Falls WI 54615 Black River Falls WI

(715) 284-8475	J	im.Zah	asky2	@Jackso	ncount	ywi.gov				
Section 2: Project Information	Required t	for all P	roject	S						
Project Title						Current	Funded	Miles	New Miles (if applicable)	
Clipper Bridge Relocation						310				
County	Township	Range	OE	Section	1/4 1/4	1/4	GPS Coo	ordinates 44.44556		
Jackson	23 N	6	⊚ W	28	SE	NE	Long	-91 1076	608	

Email Address

Project Description Summary

Telephone Number

Jackson County Forestry and Parks Department proposes to re-locate the Clipper Bridge to a different land owner 300 yards down stream. The current land owner is demanding that this structure and trail be removed from his property. The trail has already been moved off the landowners property. The bridge also appears to be sinking on the far side which may be do to the change in the creeks bed. The new location is a straighter section with a more defined creek bed which will prevent the bridge from sinking. The bridge needs to be disassembled move to the new location and reassembled. It is a Custom Manufactured bridge and they are willing to move the bridge. The cost will be mostly labor with possibly a few new boards and new fasteners.

I certify that all maintenance land use agreements are on file.

Estimated Co	st							
Maintenance	Acquisition	Insurance	Development	Bridge Rehab.	Trail Rehab.	Total Estimated Cost		
				\$21,900.00		\$21,900.00		
			Leave Blank - DN	R Use Only				
Applicant Cer	tification							
Printed Name of	of Authorized Officia	al	0	fficial's Title		6		
Jim Zahasky			Ja	ackson County Fore	stry and Parks	Admin.		

As the applicant's authorized official, I certify that, to the best of my knowledge, the information in this application is true and correct.

Signature of Authorized Official

12, 2023

Motorized Recreation Grant Application

Form 8700-159 (R 04/22)

Page 3 of 5

Appendix A – Required for	Bridge Reha	b/Replace	e, New, or	Reroute	e with New B	ridge	
⊠ Bridge Rehab/Replace	☐ New Brid	ge [Reroute	with new	bridge		
County	Township Range	Sec	ction 1/4 1/4	1/4	GPS Coordinate		
Y-1	22.31	OE OW	, OF	NIE	Lat. 44.445		
Jackson	23 N 6	⊙ W 2	28 SE	NE	Long91.10		nton (Number
Water Body Name			Bridge Nan			County inve	ntory Number
Sands Creek			Clipper B				
Funded Trail Name or Number (SN	IARS if applicable	<u>e)</u>	and comment of the co			elopment or rehab	
Trail 26			in the past?	Yes	s O No Y	ear:_2020_ \$	57,600.00
Bridge is located on: Private	property		Old Bridge	Culvert Siz	ze 12' x 30' wi	th two 20 foot ra	amps
O Public I	property		New Bridge	e/Culvert S	ize 12' x 30' wi	th two 20 foot ra	amps
Landowner Where Bridge is Locate	ed		Telephone	Number	Length of T	rail Use Agreeme	
Vaughn Pieters			(714) 299	-4167	10		minimum)
Current maximum load 25	5,000 lbs.	Age of Brid	dge Brid	ge Materia	I		
Proposed maximum load 25	5,000 lbs.	3 years	stee	el beams v	vith wood deck		
Sponsoring Club Name		C	lub Contact			Telephone Numb	per
Jackson Trempealeau Ridgerun	ners	Л	R Knutson			(715) 890	5-3903
Do you have your trail bridges post	ed as to maximur					ridges on the syst	em if
	O Yes	No	roomed with	this bridge	?		
What is the weight of your puller &	drag/grading equi	ipment?					
16,786 lbs							
What other recreational trail uses a	re planned for this	s bridge?					
None							
If there are other Recreational uses	s planned, how me	uch of the bi	ridge cost wi	ll be paid fo	or by non-snown	nobile or non-ATV	users?
none				2			
● Yes ○ No Have you contact	cted your local DN	IR Water Ma	anagement S	Specialist (WMS) regarding	a permit?	
● Yes ○ No Is a permit need	ed? (Please prov	ide any writ	ten correspo	ndence fro	m WMS.)		
Yes No Have you contact	ted your County	Zoning Dept	. regarding a	a floodplain	determination?		
Yes No Will an H & H (h	ydrologic and hyd	draulic) stud	y be require	d?			

Bridge Project Detailed Description

Disassemble current bridge 30 foot bridge with 2) 20 foot approaches. Move the material down stream 300 yards and reassemble the bridge. The abutments are just a large galvanized pad that sits on the banks of the creek. A couple loads of rock maybe needed for a spillway allowing the creek to over flow the banks and not effecting the bridge.

Form 8700-159 (R 04/22)

Page 4 of 5

Appendix A (continued)

Summarize	Costs	in /	appropriate	Categories:
-----------	-------	------	-------------	-------------

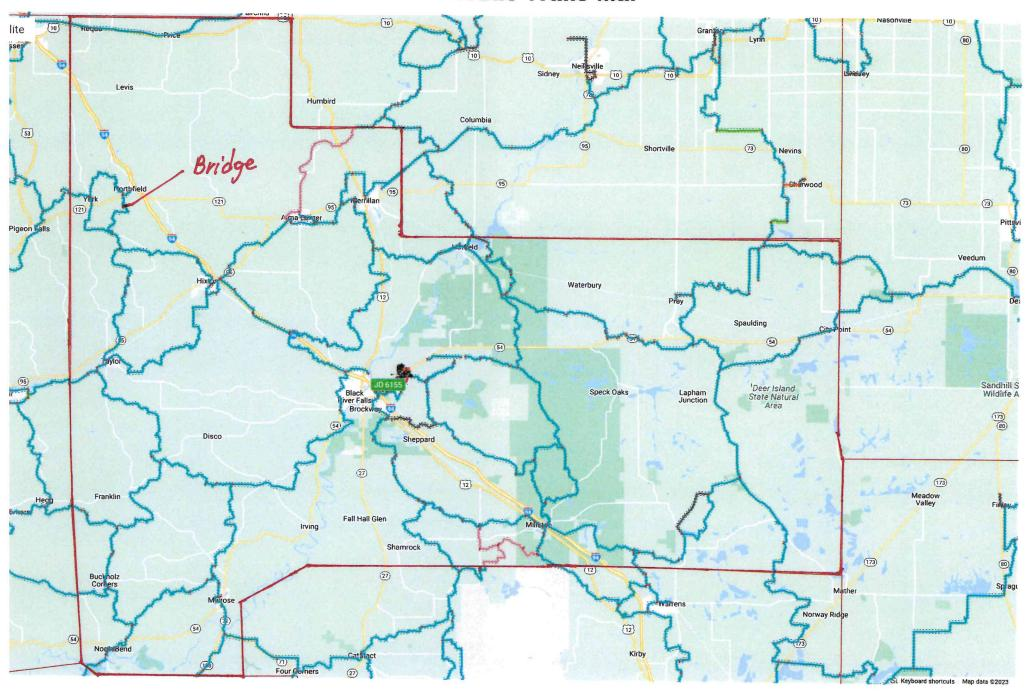
			Bridge Structure	
			Quote 1	Quote 2
			Steel	
Bridge	Dimensions:		12' x 30'	
Bridge	Manufacturer:			
Design	Weight Load		Ibs.	lbs.
Cost o	f Structure:	1. Engineerin	g \$	\$
		2. Structure	\$	\$
		Su	btotal \$	\$
			Quote 1	Quote 2
			Contractor or Sponsor	○ Contractor or ○ Sponso
nstalla	ation Costs:		Estimate	Estimate
1.	Engineering		\$	\$
2.	Site Preparatio	on	\$	\$
3.	Abutments		\$	\$
4.	Pilings/Piers		\$	\$
5.	Approaches		\$	\$
6.	Riprap		\$	\$
7.	Labor		\$	\$
8.	Equipment Re	ntal	\$	\$
9.	Culverts		\$	\$
10. I	H & H Study		\$	\$
11. \	Wetland Deline	eation	\$	\$
12. (Other Quote fr	om contractor	\$ 21,900	\$
		Sı	ubtotal \$21,900	\$
			Il Cost \$ 21,900	\$

En	tire Deck and Railing Projects		Contractor	○ Sponsor	O Club	
Bridge Dimensions:		12' x 30' w/2	-20' ram_			
De	sign Weight Load	2	<u>5,000</u> lbs.			
1.	Materials	\$				
2.	Labor	\$ <u>21,900</u>				
	Tot	al \$21,900				





Snowmobile Trails Map



SNARS Airphoto



Clipper Bridge Relocation

Aerial Photo Map T 23 N, R 06 W, Section 28, Town of Northfield



Drafted by: JCFP 4/10/23

Clipper Bridge Relocation Wetland Map Old Location

0.1 Miles

DISCLAIMER: The information shown on these maps has been obtained from various sources, and are of varying age, reliability and resolution. These maps are not intended to be used for navigation, nor are these maps an authoritative source of information about legal land ownership or public access. No warranty, expressed or implied, is made regarding accuracy, applicability for a particular use, completeness, or legality of the information depicted on this map. For more information, see the DNR Legal Notices web page. http://dnr.wi.gov/legal/

Legend Wetland Class Areas Wetland Class Points Dammed pond Excavated pond Filled/drained wetland Wetland too small to delineate Filled excavated pond Filled Points Wetland Class Areas Filled Areas Wetland Class Areas Wetland Class Points Dammed pond Excavated pond Filled/drained wetland Wetland too small to delineate Filled excavated pond Filled Points Wetland Class Areas Filled Areas Wetland Identifications and Confirmations Municipality State Boundaries County Boundaries Major Roads Interstate Highway State Highway US Highway County and Local Roads County HWY ___ Local Road Railroads

Notes

Tribal Lands

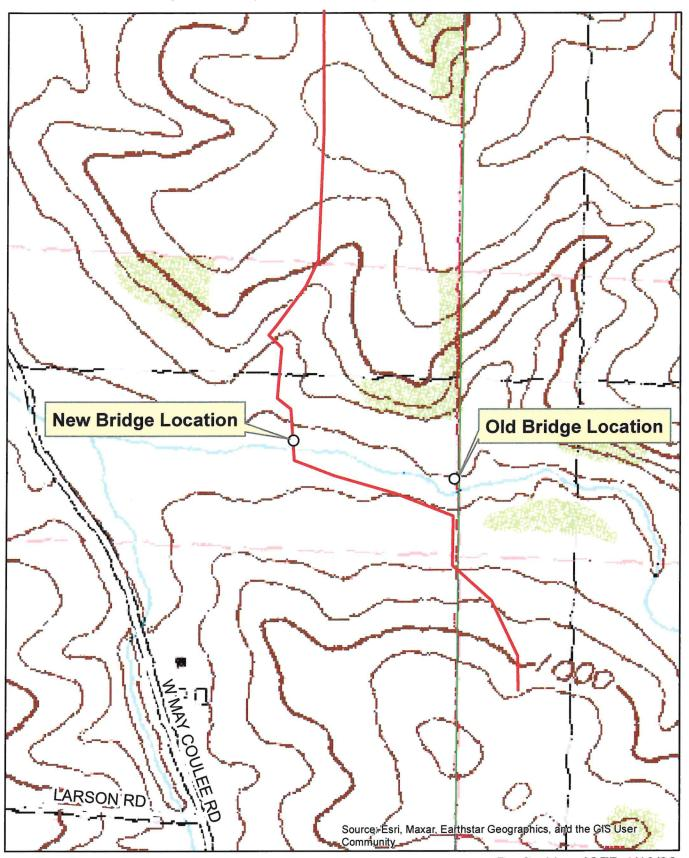
NAD_1983_HARN_Wisconsin_TM

1: 3,960

0.06


Clipper Bridge Relocation

Topo Map T 23 N, R 06 W, Section 28, Town of Northfield



Drafted by: JCFP 4/10/23

Today, 4-H serves youth in rural, urban, and suburban communities in every state across the nation. 4-H'ers are tackling the nation's top issues, from global food security, climate change and sustainable energy to childhood obesity and food safety, 4-H out-of-school programming, in-school enrichment programs, clubs and camps also offer a wide variety of STEM opportunities - from agricultural and animal sciences to rocketry, robotics, environmental protection and computer science - to improve the nation's ability to compete in key scientific fields and take on the leading challenges of the 21st century



5

SEE PAGE



Custom Manufacturing, Inc.

606 Delco Drive, P.O. Box 279 Clinton, WI 53525

608-676-2282 Fax: 608-676-2283

Please Indicate The Above Number When Ordering

tina@custommfginc.com

Date: April 7, 2023	Salesperson: Tina Forrest
Inquiry Date:	Inquiry Number

To: Jackson County Forestry & Parks W9790 Airport Road Black River Falls, WI 54615

Estimated Ship Date 8 – 12 weeks	6	Shipped VIA Best way	F.O.B Clinton, WI	Terms Net 30	
	Description 2023 GRANT APPLICATION ESTIMATE Northfield Bridge			Price	Total
1	30 E	elocate 2020 Northfield Yards Down Stream xisting Bridge 30' w/ Disassemble – Reloca Replace Railing and abor - Equipment Relivery Charges	m 2 – 20' Approaches ate – Re Assemble Some Decking		
	T	otal			\$ 21,900.00
	ne	ecessary permits.	clude sales tax or any		
	re Pi		are predrilled and have a MCA Southern Yellow all hardware.	l .	
		ridge Kit Meets - WI 5,000# Load	DNR Guidelines –		

		Should you place an order, be assured it will	receive our
prompt attention. This quotation is valid	for 30 days. Thereafter	it is subject to change without notice.	

BY: Tine	Forrest	ACCEPTED:	DATE:	
BY: /inc	Forrest	ACCEPTED:	DATE:	