Clear Data Print... Save...

#2 Monroe Co Farmers Valley Bridge

State of Wisconsin Department of Natural Resources dnr.wi.gov

Motorized Recreation Grant Application For: (choose all that apply)

Form 8700-159 (R 04/22)

Page 1 of 5

					TV/UT	V Trail Aid			, ago , or o
Due Date: April 15				⋉S	nowmo	obile Trail Aid			
Notice: Completion of this form is required financial assistance. Personally identifiable Natural Resources (DNR) may provide this	e informat	ion found or	n this form	is not inten	ded to be	s used for any other 's Public Records la	w {ss. 19	9.31 – 1	repartment of
Instructions: Applications may combi	ne more	than one s	ource of fo	unds. They	/ may	D	NR Us	e Only	
be submitted for consideration of tradit Stewardship funding. Submit one copy necessary attachments. Send application	ional AT\ of all for	/, UTV, Sn ms and atta	owmobile achments.	and Motor . See Page	rized e 2 for	Category			Number
Section 1: Applicant Information									1 1
Applicant / Organization Name				Check Red on behalf of		ndividual other that			
Monroe County									e as applicant.
Individual Authorized to Act on Behalf	of Applica	ant per Res	solution		-	Name (Name to A	ppear o	n Chec	ж)
Chad Ziegler					County	Treasurer			
Title				Title					
Snowmobile Coordinator									
Address				Address					
14345 County Hwy B, Suite 5				14345 County Hwy B, Suite 5					
City	Sta	ate ZIP Co	ode	City					ZIP Code
Sparta	V	VI 54	1656	Sparta				WI	54656
Telephone Number	Em	nail Addres	s						
608-269-8635	ch	ad.ziegler	@co.mo	nroe.wi.u	S				
Section 2: Project Information Rec	uired fo	r all Proje	cts		-			115 /15	
Project Title					Curren	t Funded Miles	New M	liles (if	applicable)
Farmers Valley Creek Bridge						322.1			
County	wnship F	Range	Section	ו 1/4 1/4	1/4	GPS Coordinate Lat. 43.936			
Monroe	17 N	3 •	1 40	SW▼	N₩▼	Long90.787			
Project Description Summary									
Replace the ties, decking and railing	ng on an	old railro	ad bridg	e located	on prop	erty owned by the	he WD	NR. F	Estimated age
of the deck is 50 years.									
-									

 $\overline{\times}$ I certify that all maintenance land use agreements are on file.

Estimated Cos	st							
Maintenance	Acquisition	Insurance	Development	Bridge Rehab.	Trail Rehab,	Total Estimated Cost \$68,000		
			Leave Blank - DNF	Use Only				
Applicant Cer	tification							
Printed Name of Authorized Official			Of	Official's Title				
Chad Ziegler			Sı	Snowmobile Coordinator				

As the applicant's authorized official, I certify that, to the best of my knowledge, the information in this application is true and correct.

Motorized Recreation Grant Application

Form 8700-159 (R 04/22)

Page 3 of 5

Appendix A – Required for Bridge Rehab/Replac	ce, New, or Reroute with New Bridge				
⊠ Bridge Rehab/Replace	Reroute with new bridge				
County Township Range Se	ection 1/4 1/4 GPS Coordinates:				
Monroe $\boxed{}$ 17 N 3 \bigcirc W	19 Lat. 43.936155 Long90.787490				
Water Body Name	Bridge Name County Inventory Number				
Farmers Valley Creek	Farmers Valley Creek Bridge WDNR Bridge				
Funded Trail Name or Number (SNARS if applicable)	Has this bridge site ever received development or rehabilitation funds				
Corridor 27	in the past? Yes No Year:\$				
Bridge is located on: Private property	Old Bridge/Culvert Size 12' x 123'				
Public property	New Bridge/Culvert Size 12' x 123'				
Landowner Where Bridge is Located	Telephone Number Length of Trail Use Agreement (5 year minimum)				
WDNR	608-337-4775				
Current maximum load 25000 lbs. Age of Bri	idge Bridge Material				
Proposed maximum load 25000 lbs. 50+	Steel I'beams, wood ties, deck, railing				
Sponsoring Club Name	Club Contact Telephone Number				
Sparta Trail Blazers	Scott Lakowski 608-387-0793				
	What is the maximum load of the other bridges on the system if groomed with this bridge?				
What is the weight of your puller & drag/grading equipment?	25000				
20000 -					
What other recreational trail uses are planned for this bridge?					
none					
If there are other Recreational uses planned, how much of the bridge cost will be paid for by non-snowmobile or non-ATV users?					
n/a					
Yes No Have you contacted your local <u>DNR Water Management Specialist (WMS)</u> regarding a permit?					
Yes No Is a permit needed? (Please provide any written correspondence from WMS.)					
Yes No Have you contacted your County Zoning Dep	pt. regarding a floodplain determination?				
Yes No Will an H & H (hydrologic and hydraulic) study be required?					

Bridge Project Detailed Description

This bridge is 12' wide by 123' long. It has concrete abutments and is constructed with 2, 1' x 4' steel I-beams, approximate spacing is 60" on center. The ties that span the I-beams, the deck and railing are wood. The ties used on this 12' wide bridge are only 9' long, there is a 3' wide "catwalk" along the north side of the bridge that is supported by 14' ties spaced 6' apart. The decking and railing need to be replaced. The decking is deteriorated to the point where it is a safety hazard for the grooming equipment. If the groomer were to accidentially be operated off center of the bridge, it could fall through the decking and potentially fall off the bridge and drop 30' to the valley floor.

The proposal is to remove the existing ties, deck and railing and replace to WDNR specifications. The new deck will have a 12' wide deck supported full width with ties.

Motorized Recreation Grant Application Form 8700-159 (R 04/22) Page 4 of 5

	Brid	ge Structure			
	Quo	te 1		Qı	iote 2
		'ooden	C) Steel	○ Wooden
Bridge Dimensions:			_		
Bridge Manufacturer:					
Design Weight Load		Ibs.	_		lbs.
Cost of Structure: 1. Eng	neering \$		\$		
2. Stru	cture \$		\$		
	Subtotal \$		\$		
	Quo	te 1		Qu	iote 2
	○ Contractor	or O Sponsor	○ Co	ntractor	or O Sponso
Installation Costs:	Estir	nate		Es	timate
1. Engineering			\$		
2. Site Preparation			\$)(*))	
3. Abutments			\$		
4. Pilings/Piers	\$		\$		
5. Approaches			\$		
6. Riprap	\$		\$		
7. Labor			\$		
8. Equipment Rental			\$		
9. Culverts			\$		
10. H & H Study	\$		\$		
11. Wetland Delineation			\$		
12. Other	\$		\$		
	Subtotal \$		\$		
	Total Cost \$		\$		
For the application (t of the two	quote	S.
Entire Deck and Railing F		Contractor	○ Sponsor	O Club	
Bridge Dimensions:	12'x1	23'			
Design Weight Load	25,000				
1. Materials	\$ 48.0	00.00			
2. Labor	\$ 20,00	0.00			
	Total \$ 68 0	00.00			

Appendix A (continued)

Summarize Costs in Appropriate Categories:

					Br	idge Structure	;				
					Q	uote 1				Q	uote 2
				0	Steel	○ Wooden			С	Steel	○ Wooden
Bridge	e Dimensions:										
Bridge	e Manufacturer	:	DP Schroe	der	Const	ruction		Eby's			
Desig	n Weight Load					lbs.			_		lbs.
Cost	of Structure:	1.	Engineering	\$_					\$		
		2.	Structure	\$_					\$,	
			Subtotal	\$_					\$		
					Q	uote 1				Q	uote 2
			0	Con	itractor	or O Sponsor	r		O Co	ntractor	or O Sponsor
Instal	lation Costs:				Es	stimate				Es	stimate
1.	Engineering			\$					\$		
2.	Site Preparation	on		\$					\$		
3.	Abutments			\$					\$		
4.	Pilings/Piers			\$,			\$,
5.	Approaches			\$					\$	-	
6.	Riprap			\$					\$	-	
7.	Labor			\$	20,000)			\$		
8.	Equipment Re	nta	I	\$					\$		
9.	Culverts			\$					\$		
10.	H & H Study			\$					\$		
11.	Wetland Delin	eati	on	\$					\$		
12.	Other Materia	ls		\$ 4	48, <mark>00</mark> 0)			\$	88,000	
			Subtota	1 \$6	88,000				\$	88,000	
			Total Cos	t \$ 6	88,000				\$	88,000	
F	the englis	_4:				taka tha law		of the	4		

For the application grant, you must take the lowest of the two quotes.

Entire Deck and Railing Projects	Contractor	Sponsor	O Club
Bridge Dimensions:	12' x 123'		
Design Weight Load	15,000 lbs.		
1. Materials	\$ 48,000		
2. Labor	\$ <u>20,000</u>		
7	otal \$68,000		

Hi Chad,

The Total bridge cost that I came up with is -\$88,000.00

I Did a bridge rehab for Polk County In 2020, (Cattail)140 foot bridge, costed me around 95,900.00

Below this email I have attached pics of that cattail bridge

If you need a description written out on supplies, or how I actually built it, please let me know!!! or if you want me to give you a call and explain how I did the rehab, If I was doing this rehab I would do the Farmers Valley Bridge very similar to Cattail bridge.

If you have any questions or would like too see more pics feel free to contact me. I would be happy to help as best I can

EBYS PORTABLE WELDING & FABRICATION

JEFFERY A EBY
N5188 COUNTY ROAD B
GLEN FLORA, WI 54526
715-415-2247
EBYSWELDING@YAHOO.COM

On Wednesday, April 5, 2023, 01:22:46 PM CDT, Chad Ziegler < chad.ziegler@co.monroe.wi.us > wrote:

Jeff,

The bridge dimensions are 123' x 12'. If replacing ties with 12' wood ties, there would be 115, 12' timbers and 17, 14' timbers (to attach the railing). In my application, I'm proposing to lengthen all the ties to 12' wide. If you have any questions, or if you would like to look at the bridge, let me know.

Thank you.

Chad Ziegler

Monroe County

Forest & Parks Administrator

14345 County Hwy B, Suite 5

Sparta, WI 54656

608-269-8635

Fax: 608-366-1809

http://www.co.monroe.wi.us/departments/parks-forestry/

Contractor Proposal

Page No. 1 of 1

DP Schroeder Construction LLC

1115 Depot Street - Sparta, WI 54656

Phone: 608-269-3005

Proposal Date:	11-30-2022	Proposal #	2022-0036
Submitted To	Snow Mobile Trails of Monroe County	Job Name:	Large Bridge Tie Replacement
Street		Job Location:	
City, State, Zip		Architect:	
Phone:	l l	Date of Plans:	

We propose to furnish labor and material to:

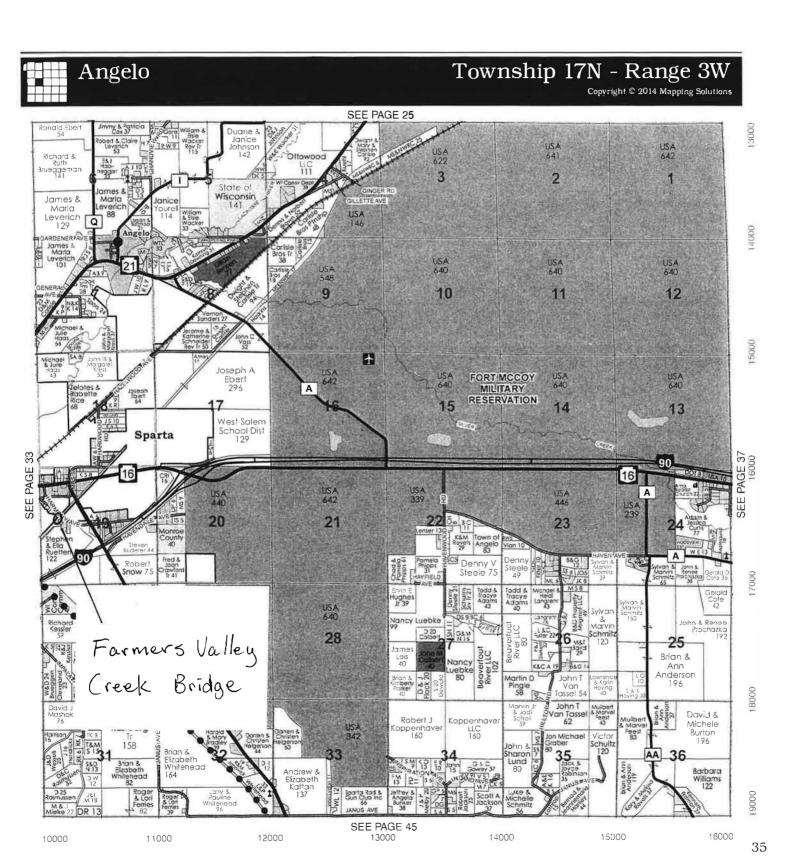
Remove existing ties.

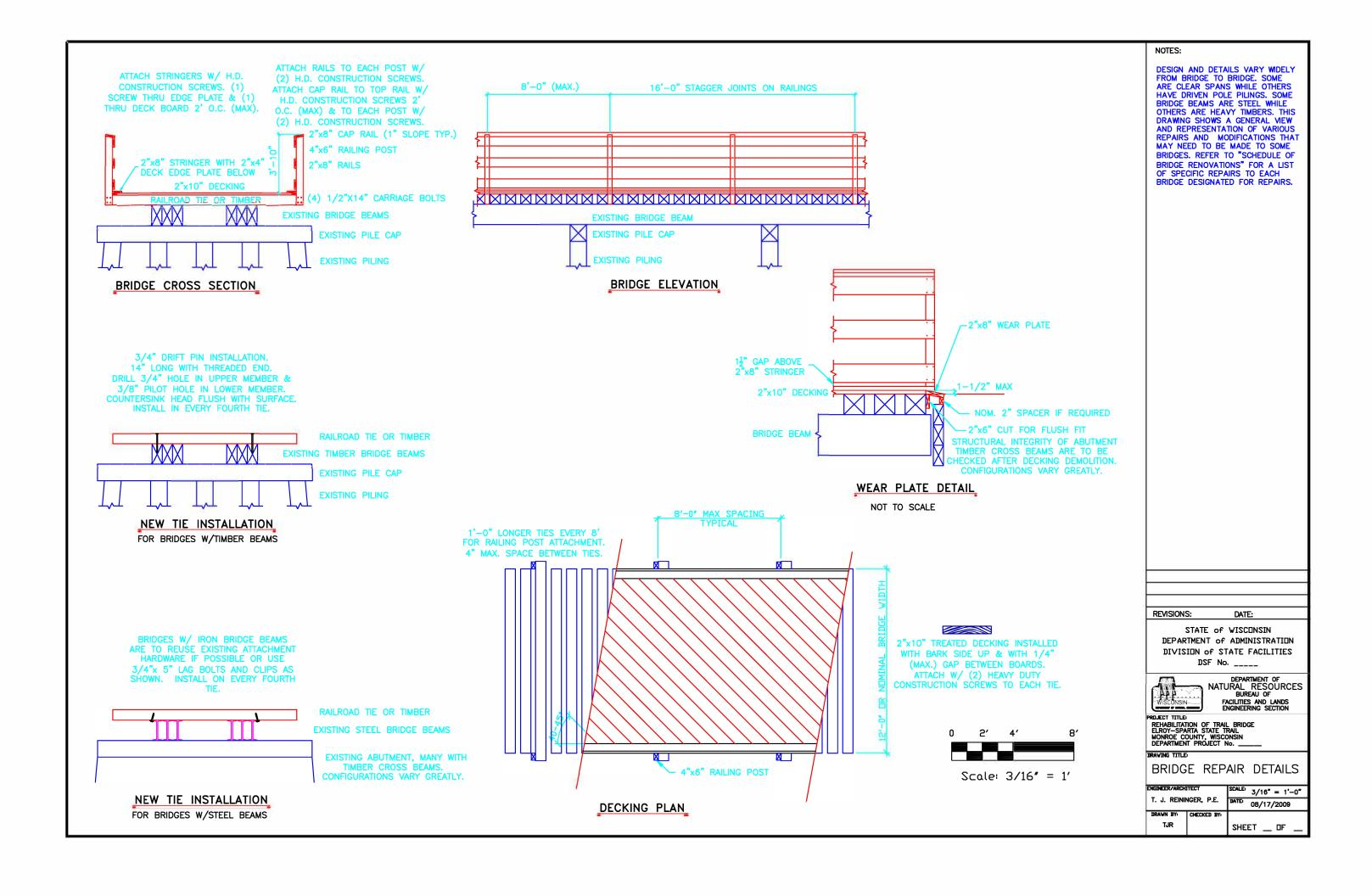
Install new 8" by 8" creo treated ties. To be bolted to existing bridge beams. 114 ties 12' long 17 ties 14' long

Estimate \$68,000.00

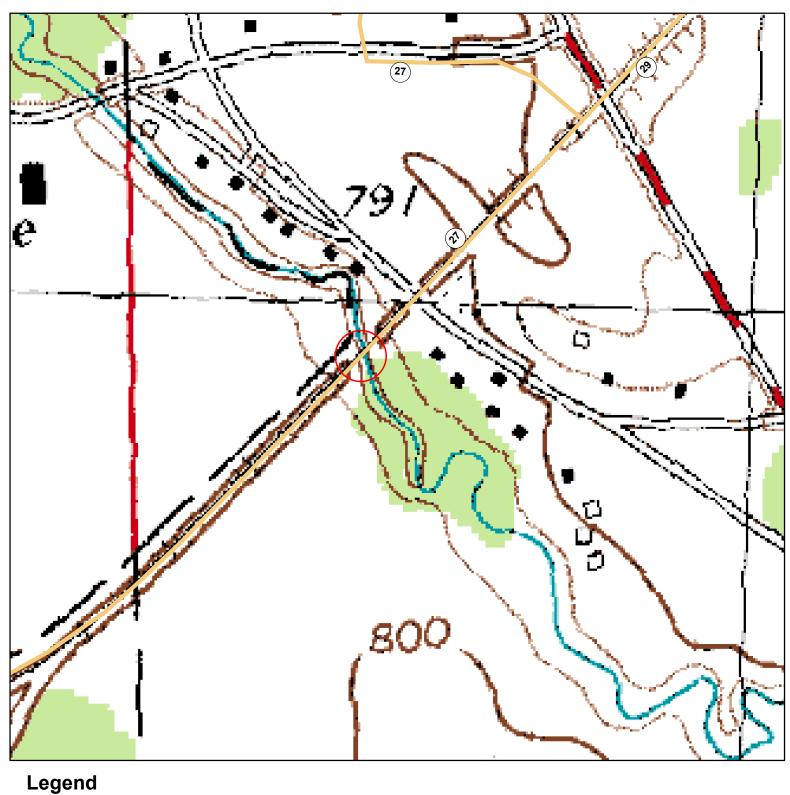
We Propose to furnish material and labor - complete in accord	lance with above specifications, for the sum of:
1 and 1/2 percent per month (18% per year) Service Charge v	vill be applied after 30 days.
Authorized Signature:	Worrsell A Schroede
This proposal may be withdrawn by us if not accepted within	30 days.
Acceptance of Proposal The above prices, specifications, as as specified. Payment will be made as outlined above.	nd conditions are satisfactory and are hereby accepted. You are authorized to do the work
Date of Acceptance	
Signature	

Monroe County Snowmobile Trails Farmers Valley Creek Bridge - Plat Map



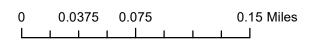


Monroe County Snowmobile Trails Farmers Valley Creek Bridge - Topo Map

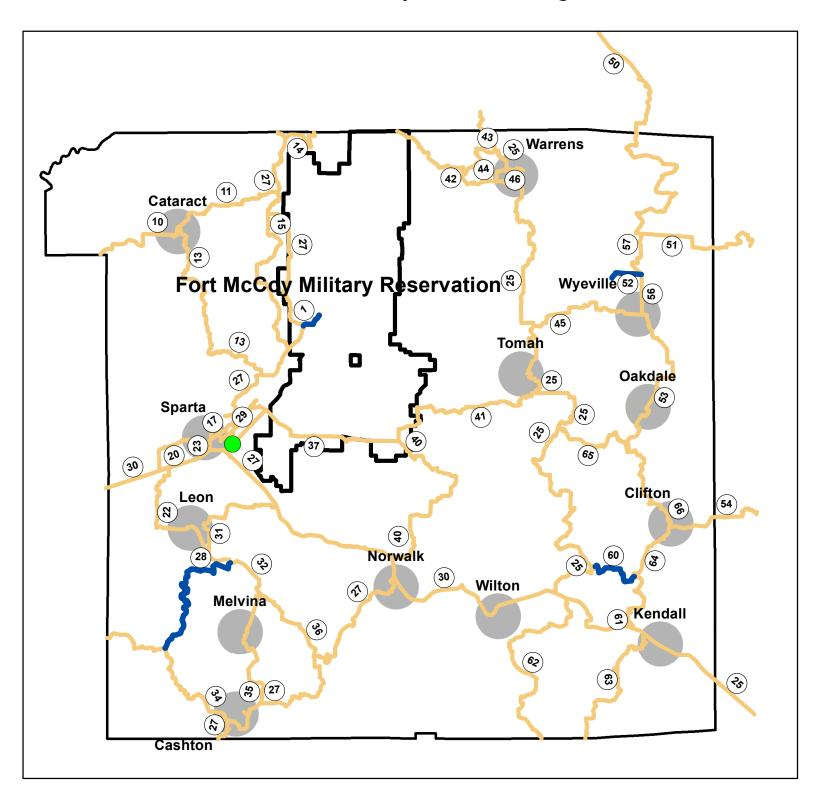


Non_funded_trails Farmers Valley Creek Bridge MonroeGIS.GIS.SnowmobileTrail







Monroe County Snowmobile Trails Farmers Valley Creek Bridge



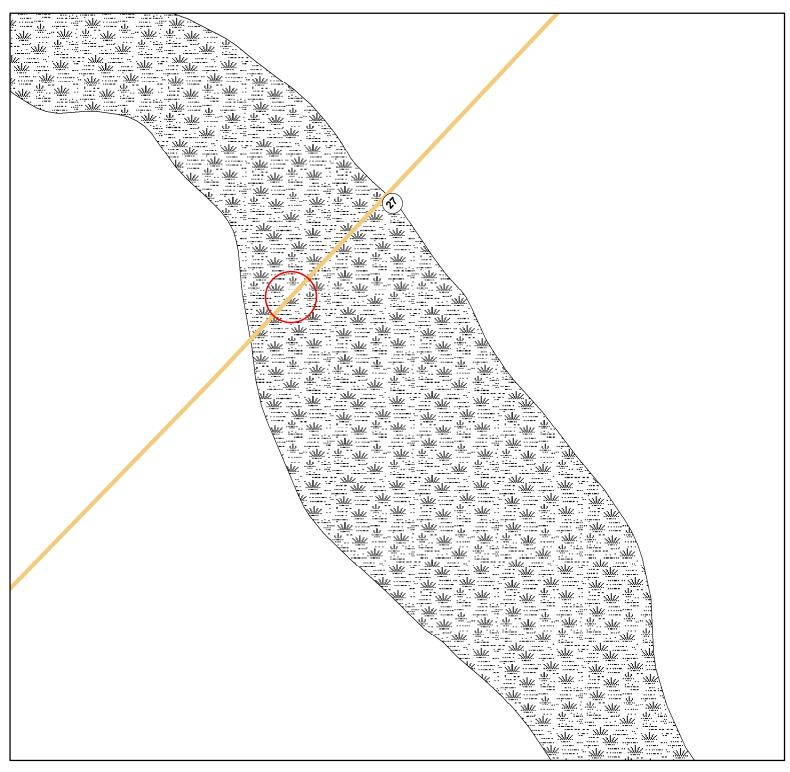
Legend







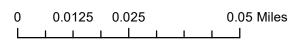
Monroe County Snowmobile Trails Farmers Valley Creek Bridge - Wetland Map



Legend







Monroe County Snowmobile Trails Farmers Valley Creek Bridge



Legend

Non_funded_trails

Farmers Valley Creek Bridge

MonroeGIS.GIS.SnowmobileTrail



