#76 Polk Co	Storm Damage			
State of Wisconsin Department of Natural Resources dnr.wi.govMotorized Recreation Grant Application For: (choose all that apply)Due Date: April 15Form 8700-159 (R 04. Page 1Due Date: April 15Snowmobile Trail Aid				
Notice: Completion of this form is required under Wiscon financial assistance. Personally identifiable information fo Natural Resources (DNR) may provide this information to	und on this form is not intended to be	e used for any other p	urpose. The Department of	
Instructions: Applications may combine more than be submitted for consideration of traditional ATV, UT Stewardship funding. Submit one copy of all forms ar necessary attachments. Send applications to your Co	V, Snowmobile and Motorized nd attachments. See Page 2 for	DN Category	IR Use Only Number	
Section 1: Applicant Information				

Applicant / Organization Name					Check Recipient: Individual other than authorized individual to act					
Polk County			1	on behalf	of the app	olicant. 🗌 S	elect if th	e sam	e as applicant.	
Individual Authorized to Act on Bel	nalf of App	plicant	per Resc	olution	Check Re	ecipient l	Name (Name to A	Appear or	n Cheo	ck)
Brent Sisko										
Title				-	Title					
Forest Administrator/Parks Ass	sistant									
Address				/	Address					
100 Polk County Plaza										
City		State	ZIP Cod	le (City			1	State	ZIP Code
Balsam Lake		WI	548	310						
Telephone Number		Email A	Address							
(715) 554-0248 brent.sisko@polkcom			olkcour	ntywi.go	v					
Section 2: Project Information	Required	for all	Project	s						
Project Title					Current	Funded Miles	New Mil	les (if a	applicable)	
Cattail Trail Washout 2023										
County	Township	Rang	e Oe	Section	1/4 1/4	1⁄4	GPS Coordinate Lat.	es:		

Project Description Summary

Polk

After some major rain events in the spring/summer of 2023, a portion of the Cattail trail experienced a large fill failure threatening closure of the trail and safety concerns for trail riders. Emergency work to fix this fill failure includes pulling back fill material, placing fabric over the fill and installing 4 loads of large rip rap to stabilize the fill slope. The Cattail is a Summer/Winter ATV trail, and is shared in the Winter with Snowmobiles. Failure to stabilize the fill slope could result in greater damage to the trail and put it further at risk for closure.

Long.

3

33 N 15 OW

X I certify that all maintenance land use agreements are on file.

Estimated Cost						
Maintenance	Acquisition	Insurance	Development	Bridge Rehab.	Trail Rehab.	Total Estimated Cost
					\$6,730.00	\$6,730.00
		Lea	ave Blank – DNR	Use Only	1	
						1 ¹¹
Applicant Certif	fication					
Printed Name of Authorized Official Official's Title						
Brent Sisko Forest Administrator/Parks Assistant						
As the applicant's authorized official, I certify that, to the best of my knowledge, the information in this application is true and correct.						
Signature of	Authorized Official			Da	ate Prepared	

Polk County

Motorized Recreation Grant Application

					Form 870	00-159 (R 04/22)	Page 5 of 8
Appendix B – Rec	quired for Trai	l/Qualifie	d Troute I	Rehab, Re	eroute,	or Development	
🗙 Trail Rehab	Qualifie	ed Troute		w Trail	🗌 Tr	ail Reroute (Manda	tory or Discretionary)
County	Town	ship Range	OE Sec	ion 1⁄4 1⁄4	1⁄4	GPS Coordinates: Lat.	
Polk		3 N 15	OW 3			Long.	
Funded Trail Name or	<u>Number (SNARS i</u>	f applicable))				r rehabilitation funds in the
Cattail				past?	• Ye	0	2015 \$ 60,698.48
Trail is located on:	y 💿 Public prop		U	sement or L OU with W		r Use Agreement perpetuity years	Expiration Date
Landowner Where Trai	l is Located		IVI	00 1111 11	Diacin	Telephone Number	
State of Wisconsin							
What other recreationa	l trail uses are plar	nned for this	s trail?				
Snowmobile, hiking, If there are other Recre	U	ied, how mu	ich of the tra	il developme	ent/rehab	. cost will be paid for l	by other users?
No							
How many miles would	be affected if this	project is no	ot funded?	Will this re	esult in cl	osure of a trail?	0.11
	11.7					() Y	es () No
Is this a critical section	to the overall trail	system?	and the second	easonable a	Iternative	?	
	Ye	s 🔿 No	No				
				1 1 199 19			
Does any section of this contain a bridge?			dge require r xt few years	ehabilitation ?	~		eight of your puller & drag/ ment?
							lbs.
• Yes O No Have	e you contacted yo	our local <u>DN</u>	R Water Ma	nagement S	pecialist ((WMS) regarding a pe	ermit?
OYes ONo Isa	permit needed? (I	Please provi	ide any writte	en correspor	ndence fro	om WMS.)	
OYes ● No Will							Water Data Viewer
Yes O No Will this project be located near or cross any wetland?							
 Yes No Will this project involve land disturbance – including clearing and grubbing – of 1 acre or more of land? (Less than 4/10th mile for a typical trail) <u>DNR Storm Water Contact List</u> 					more of land?		

Trail Project Detailed Description

After some major rain events in the spring/summer of 2023, a portion of the Cattail trail experienced a large fill failure threatening closure of the trail and safety concerns for trail riders. Emergency work to fix this fill failure includes pulling back fill material, placing fabric over the fill and installing 4 loads of large rip rap to stabilize the fill slope. The Cattail is a Summer/Winter ATV trail, and is shared in the Winter with Snowmobiles. Failure to stabilize the fill slope could result in greater damage to the trail and put it further at risk for closure.

WMS was contacted almost 2 months ago, and has also performed a site visit. Permit in consultation with WMS.

S	a١	P
0	a	10

Clear Data

Note: In order to save or calculate this form, this file must be opened in Adobe Reader or Acrobat. Save a copy of the file, open Adobe Reader, select File > Open and browse for the file you saved.

State of Wisconsin Department of Natural Resources PO Box 7921, Madison WI 53707-7921 dnr.wi.gov

Print...

Recreation Grant Project Cost Estimate Worksheet

Page 1 of 2

For use with Recreation Grant Application Forms

Form 8700-014 (R 07/14)

Project Name:		Prepared By:	Date
Cattail Trail Washout	2023	Brent Sisko	07/31/2023
County	Project Applicant:	Landowner Name	Public
Polk	Polk County	Wisconsin DNR (State Owned Trail)	⊖ Private

	- Indicate - (C) Contract , (F) Force Acct., (D) Donated				
Ļ	DEVELOPMENT PROJECT ITEMS List by individual item or break down by Use Areas (See Item List On Back Of This Form)	Quantity	Unit of Measure	Component Costs	Estimated Total Item Cost
С	Rip Rap	4	EA	\$650.00	\$2,600.00
С	Fabric	1	EA	\$500.00	\$500.00
С	Backhoe	1	EA	\$960.00	\$960.00
С	Trucking	1	EA	\$2,670.00	\$2,670.00
				TOTAL\$	\$6,730.00

NOTE: For acquisition projects, complete the Acquisition Project Cost Estimate Section

Paragon Excavating LLC

2290 240th Ave Cushing WI 54006

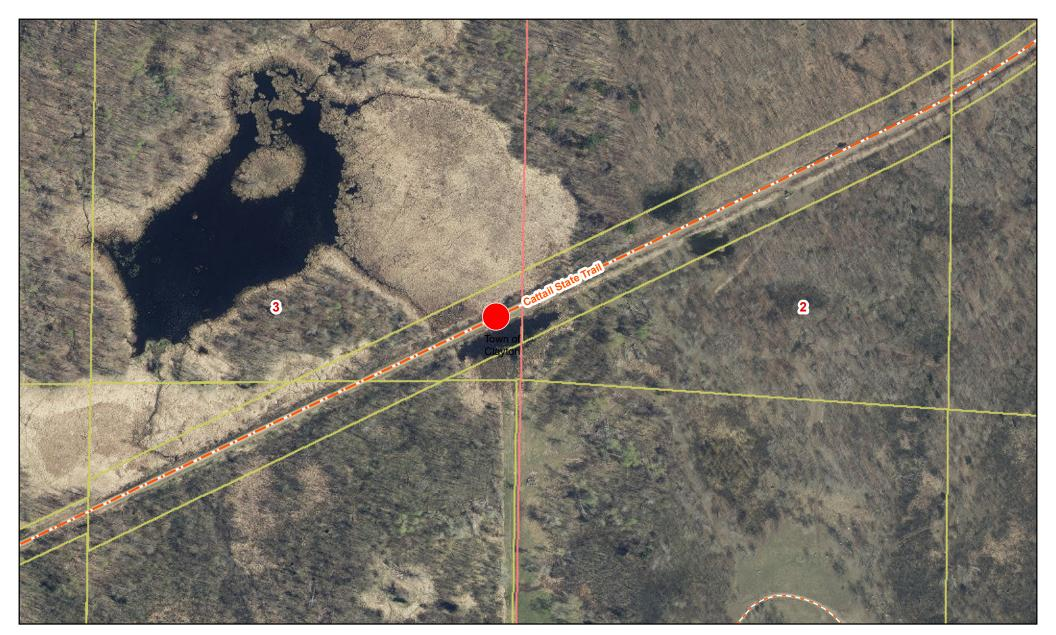
Estimate

Date	Estimate
7/25/2023	1025

Name / Address

Polk County Parks and Trailes 100 Polk County Plaza Suite 40 Balsam Lake, WI 54810

Description	Qty	Rate	Total
This estimate is for fixing a wash out on the Cattail Trail. This includes pulling up dirt to fill up wash out, placing fabric over dirt and placing 4 loads of rip rap over fabric.	1	6,730.00	6,730.00
Sales Tax		5.50%	0.00
Inchase			
Thank you for your business.		Total	\$6,730.00



Cattail State Trail - Washout Area

Lat: 45 22' 19" N Long: 92 11' 54" E PIN: 016-00063-0000 S3-T33N-15W



Division of Environmental Services Department of Land Information 100 Polk County Plaza, Suite 130 Balsam Lake, WI 54810 (715) 485-9279

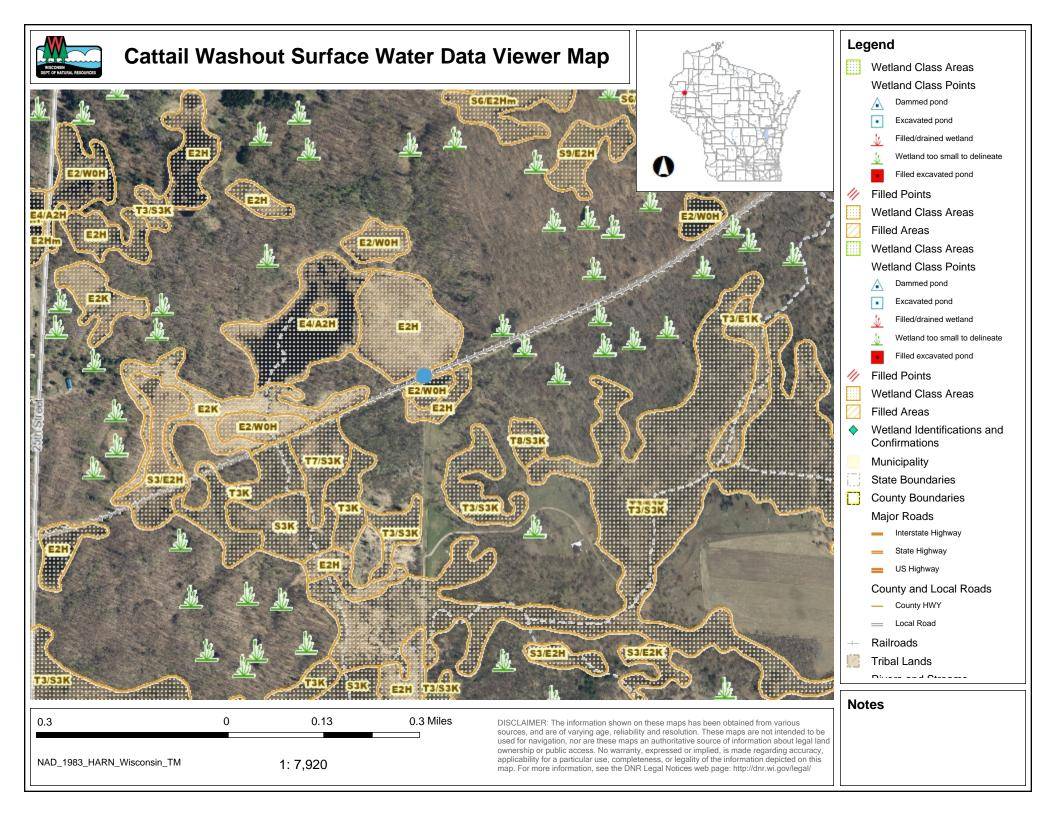
Trails	Parcels
	i ui cetti

NORTH Feet 0 125 250 500

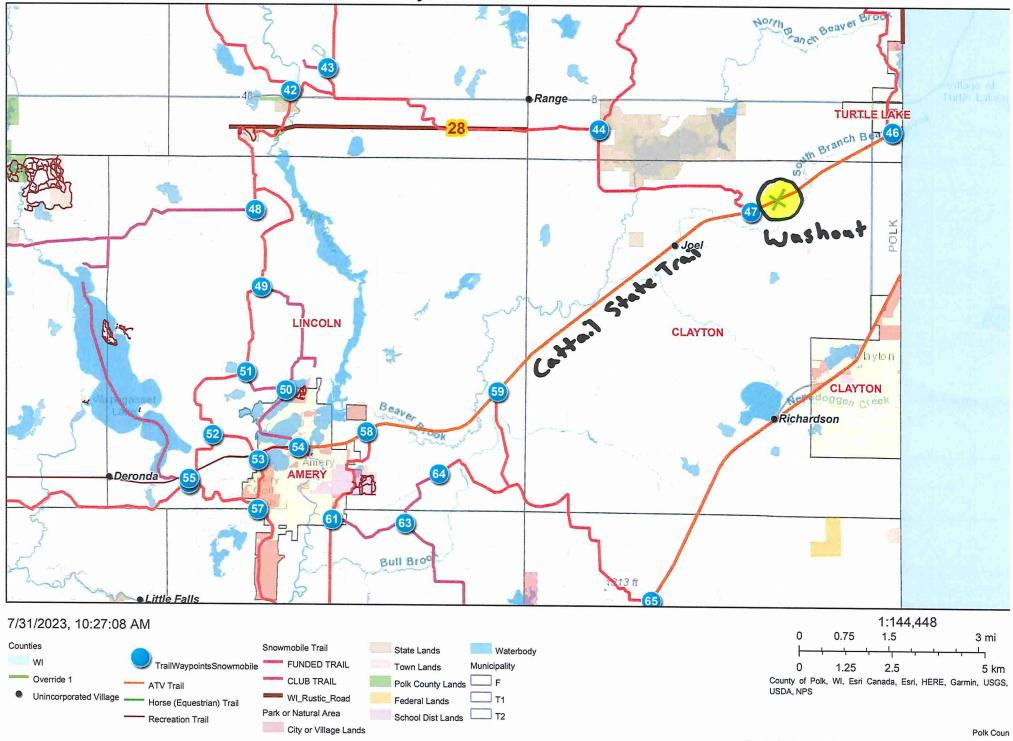
This drawing is the result of a compilation and reproduction of land records as they appear in various Polk County Offices. The drawing should be used for reference purposes only. Polk County is not responsible for any inaccuracies herein contained. Date: 6/5/2023

2020 Aerial Imagery

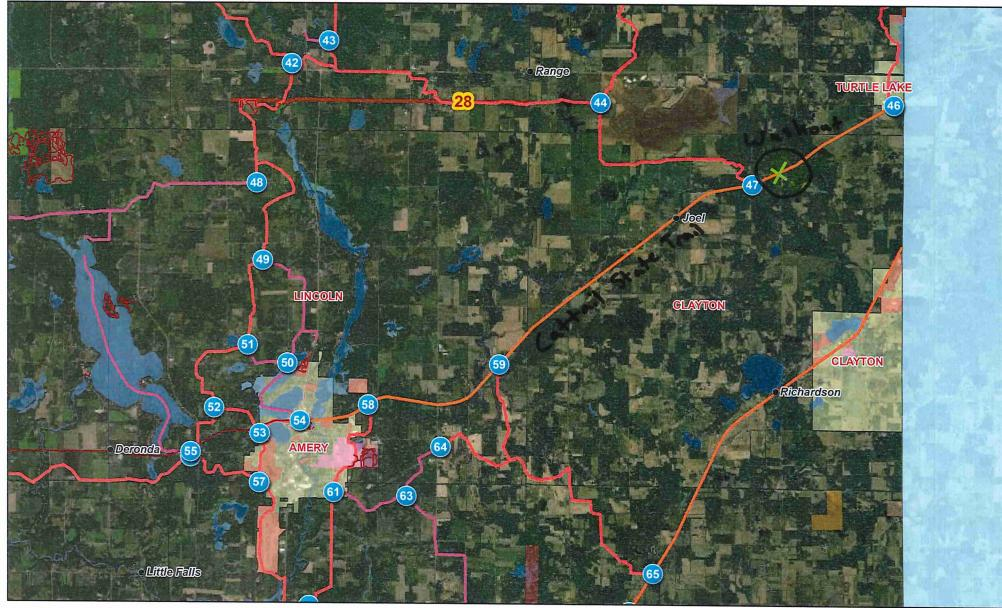
PLSS Sections



Polk County, Wisconsin Recreation Viewer



Polk County, Wisconsin Recreation Viewer



7/31/2023, 10:25:12 AM



