State of Wisconsin Department of Natural Resources dnr.wi.gov

Due Date: April 15

**Motorized Recreation Grant Application** 

For: (choose all that apply)

Form 8700-159 (R 02/2024)

Page 1 of 5

X	ΑT	V/U	TV	Т	rail	Aid
_	_					

Snowmobile Trail Aid

**Notice:** Completion of this form is required under Wisconsin Statutes 23.09(26) and 23.33. Failure to complete this form will result in denial of financial assistance. Personally identifiable information found on this form is not intended to be used for any other purpose. The Department of Natural Resources (DNR) may provide this information to requesters as required by Wisconsin's Public Records law (ss. 19.31 – 19.39, Wis. Stats.).

Matural Resources (DMR) may provide this kilo	mauon	to requesters as r	equired by wisc	consins Public Records	iaw (55. i	9.51 -	19.59, wis. Stats.}.	
<b>Instructions:</b> Applications may combine more than one source of be submitted for consideration of traditional ATV, UTV, Snowmobi Stewardship funding. Submit one copy of all forms and attachment necessary attachments. Send applications to your <u>Community Ser</u>			le and Motorized ts. See Page 2 for Number					
Section 1: Applicant Information			ran <sub>sal</sub> endi	the state of the state of	1 2 2			
Applicant / Organization Name			Check Recip	ient: Individual other t	han autho	rized in	ndividual to act	
Oconto County			on behalf of t	he applicant.	Select if the	he sam	ne as applicant.	
Individual Authorized to Act on Behalf of A	pplicant	per Resolution	Check Recip	pient Name (Name to	Appear o	on Che	ck)	
Monty Brink			Oconto County Treasurer					
Title			Title					
Forestry, Parks, Recreation Administra	ıtor		Treasurer					
Address			Address					
301 Washington Street			301 Washington Street					
City	State	ZIP Code	City			State	ZIP Code	
Oconto	WI	54153	Oconto			WI	54153	
Telephone Number Email Address			<u> </u>					
(920) 834-6995 monty.brink@co.oc			onto.wi.us					
Section 2: Project Information Require	d for a	II Projects						
Project Title			C	urrent Funded Miles	New M	liles (if	applicable)	
Oconto County ATV Campground De	velonm	ient	ĺ					

**Project Description Summary** 

County

Oconto

Oconto County has plans to construct a new ATV designated Campground. PHASE 2 the following development will be up to Featherbird Lane to include an Office, Playground, 5 Bathroom buildings with one having showers, 10 cabins, 14 campsites, 41 back in RV sites, Fire Rings, Picnic Tables, Electrical, Water, Sanitation, Street Lightning. PHASE 3 will be development of the 37 pull thru sites, Bathroom/Shower Building, Electrical, Water, Sanitation, street lightning, picnic tables, fire rings. PHASE 4 will be Campfire Circle and Milkway loop consisting of 21 campsites or cabins, electrical, water, sanitation, Bathroom, fire rings, and picnic tables for each site. PHASE 5 will be Trails and Disc golf course.

Section

28

(●) E

OW

16

1/4 1/4

SE

1/4

SE

Nicolet State Trail open to ATVs is about 0.6 miles west of this development site.

Township Range

32 N

Oconto County is also applying for Stewardship funding through ADLP

Oconto County has ear marked \$400,000 ARPA Funding to the project. About \$50,000 has been spent to date.

I certify that all maintenance land use agreements are on file.

<b>Estimated Cost</b>						
Maintenance	Acquisition	Insurance	Development	Bridge Rehab.	Trail Rehab.	Total Estimated Cost
			\$2,396,658.00			\$2,396,658.00
		Lea	ave Blank - DNR	Use Only	The state of the state of	
						80% = \$1,917,326
<b>Applicant Certif</b>	ication					
Printed Name of A	Authorized Official		Offi	cial's Title		
Monty Brink			For	est, Parks, Recrea	tion Administrate	or

As the applicant's authorized official, I certify that, to the best of my knowledge, the information in this application is true and correct.

Signature of Authorized Official

Dáte Prepared

GPS Coordinates:

Long. -88.49609

45.21847

Lat.

Clear Data Print... Save...

**Note:** In order to fill and save this form electronically, it must be opened using Adobe Reader or Acrobat software. Save a copy of the file, open Adobe Reader, select File > Open and browse for the file you saved.

State of Wisconsin Department of Natural Resources PO Box 7921, Madison WI 53707-7921 dnr.wi.gov

## **Recreation Grant Project Cost Estimate Worksheet**

Form 8700-014 (R 02/23)

Page 1 of 2

For use with Recreation Grant Application Forms

Project Name:		Prepared By:	Date
Oconto County ATV (	Campground Development Phase 2	Monty Brink	04/15/2024
County	Project Applicant:	Landowner Name	Public
Oconto	Oconto County	Oconto County	O Private

$\downarrow$	DEVELOPMENT PROJECT ITEMS  List by individual item or break down by Use Areas  (See Item List On Back Of This Form)	Quantity	Unit of Measure	Component Costs	Estimated Total Item Cost
С	Clear and Grub	10	acre	\$3,500.00	35,000.00
С	Crushed Aggregate	1,987	cy	\$42.00	83,454.00
С	Pit Run	993	cy	\$30.00	29,790.00
С	Water Lines	4,294	1f	\$30.00	128,820.00
С	Well	1	each	\$15,000.00	15,000.00
С	Electric Service to Transformers	2,700	1f	\$30.00	81,000.00
С	Electric Lines to Site	4,294	1f	\$15.00	64,410.00
С	Electrical Pedestals	65	ea	\$300.00	19,500.00
С	Light Poles	31	ea	\$120.00	3,720.00
С	Cabins	10	ea	\$15,000.00	150,000.00
С	Shower/Bathroom Building	1	ea	\$150,000.00	150,000.00
С	Vault Toilet	4	ea	\$65,000.00	260,000.00
С	Septic	2	ea	\$15,000.00	30,000.00
С	Fire Ring	65	ea	\$125.00	8,125.00
С	Picnic Tables	65	ea	\$350.00	22,750.00
С	Playground	1	ea	\$30,000.00	30,000.00
С	Office	1	ea	\$100,000.00	100,000.00
С	Engineering	1	ea	\$57,190.00	57,190.00

NOTE:

\$1,268,759.00 80% = \$1,015,007

- For development projects, contingency and indirect costs are not eligible expenses.
- For acquisition projects, complete the Acquisition Project Cost Estimate Section of this form.



**Note:** In order to fill and save this form electronically, it must be opened using Adobe Reader or Acrobat software. Save a copy of the file, open Adobe Reader, select File > Open and browse for the file you saved.

State of Wisconsin Department of Natural Resources PO Box 7921, Madison WI 53707-7921 dnr.wi.gov

# **Recreation Grant Project Cost Estimate Worksheet**

Form 8700-014 (R 02/23)

Page 1 of 2

For use with Recreation Grant Application Forms

Project Name:		Prepared By:	Date
Oconto County ATV (	Campground Development Phase 3	Monty Brink	04/15/2024
County	Project Applicant:	Landowner Name	Public
Oconto	Oconto County	Oconto County	O Private

	- Indicate - (C) Contract , (F) Force Acct., (D) Donated				
$\downarrow$	DEVELOPMENT PROJECT ITEMS  List by individual item or break down by Use Areas  (See Item List On Back Of This Form)	Quantity	Unit of Measure	Component Costs	Estimated Total Item Cost
С	Crushed Aggregate	1,736	cy	\$42.00	72,912.00
С	Pit Run	868	cy	\$30.00	26,040.00
С	Water Lines	1,896	1f	\$30.00	56,880.00
С	Well	1	ea	\$15,000.00	15,000.00
С	Electric Service to Transformers	725	1f	\$30.00	21,750.00
С	Electric Service to Sites	1,896	1f	\$15.00	28,440.00
С	Electrical Pedestals	37	ea	\$300.00	11,100.00
С	Light Poles	30	ea	\$120.00	3,600.00
С	Shower/Bathroom	1	ea	\$150,000.00	150,000.00
С	Septic	1	ea	\$15,000.00	15,000.00
С	Fire Rings	37	ea	\$125.00	4,625.00
С	Picnic Tables	37	ea	\$350.00	12,950.00

NOTE:

80% = \$334,638

\$418,297.00

- For development projects, contingency and indirect costs are not eligible expenses.
- For acquisition projects, complete the Acquisition Project Cost Estimate Section of this form.



**Note:** In order to fill and save this form electronically, it must be opened using Adobe Reader or Acrobat software. Save a copy of the file, open Adobe Reader, select File > Open and browse for the file you saved.

State of Wisconsin Department of Natural Resources PO Box 7921, Madison WI 53707-7921 dnr.wi.gov

## **Recreation Grant Project Cost Estimate Worksheet**

Form 8700-014 (R 02/23)

Page 1 of 2

For use with Recreation Grant Application Forms

Project Name:		Prepared By:	Date
Oconto County ATV (	Campground Development Phase 4	Monty Brink	04/15/2024
County	Project Applicant:	Landowner Name	Public
Oconto	Oconto County	Oconto County	O Private

	DEVELOPMENT PROJECT ITEMS  List by individual item or break down by Use Areas  (See Item List On Back Of This Form)	Quantity	Unit of Measure	Component Costs	Estimated Total Item Cost
7)	Crushed Aggregate	654	cy	\$42.00	27,468.00
7)	Pit Run	327	cy	\$30.00	9,810.00
7)	Water Lines	2,401	1f	\$30.00	72,030.00
7)	Electrical Service to Transformers	150	1f	\$30.00	4,500.00
7)	Electrical Lines to Site	2,401	1f	\$15.00	36,015.0
7)	Electrical Pedstals	21	ea	\$300.00	6,300.0
	Cabins	21	ea	\$15,000.00	315,000.0
7	Shower/Bathroom	1	ea	\$150,000.00	150,000.0
7	Septic	1	ea	\$15,000.00	15,000.0
•	Fire Ring	21	ea	\$125.00	2,625.0
7	Picnic Tables	21	ea	\$350.00	7,350.0
,	Playground	1	ea	\$30,000.00	30,000.0

NOTE:

\$676,098.00 80% = \$540,878

- For development projects, contingency and indirect costs are <u>not</u> eligible expenses.
- For acquisition projects, complete the Acquisition Project Cost Estimate Section of this form.

Clear Data Print... Save...

**Note:** In order to fill and save this form electronically, it must be opened using Adobe Reader or Acrobat software. Save a copy of the file, open Adobe Reader, select File > Open and browse for the file you saved.

State of Wisconsin Department of Natural Resources PO Box 7921, Madison WI 53707-7921 dnr.wi.gov

#### **Recreation Grant Project Cost Estimate Worksheet**

Form 8700-014 (R 02/23)

Page 1 of 2

For use with Recreation Grant Application Forms

Project Name:		Prepared By:	Date
Oconto County ATV (	Campground Development Phase 5	Monty Brink	04/15/2024
County	Project Applicant:	Landowner Name	Public
Oconto	Oconto County	Oconto County	O Private

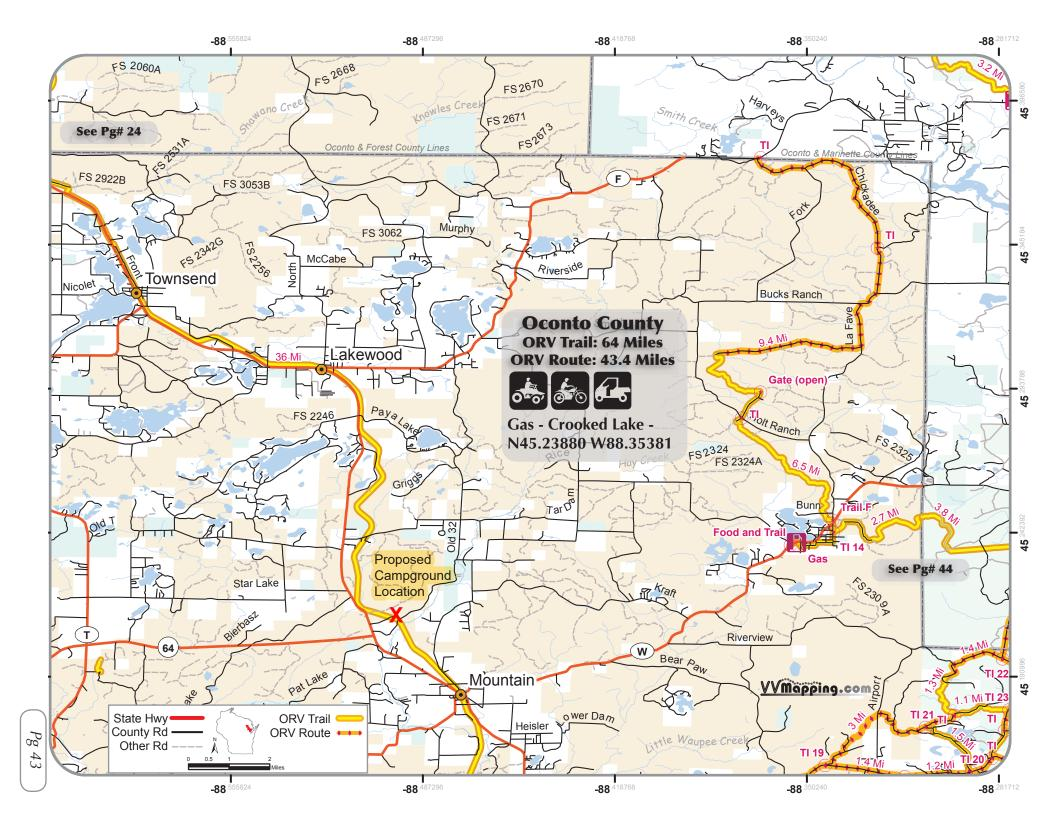
Г	Indicate - (C) Contract , (F) Force Acct., (D) Donated				
ļ	DEVELOPMENT PROJECT ITEMS  List by individual item or break down by Use Areas  (See Item List On Back Of This Form)	Quantity	Unit of Measure	Component Costs	Estimated Total Item Cost
С	Crushed Aggregate - trails	562	cy	\$42.00	23,604.00
С	Disc Golf Course	9	ea	\$1,100.00	9,900.00

NOTE:

80% = 25,803

\$33,504.00

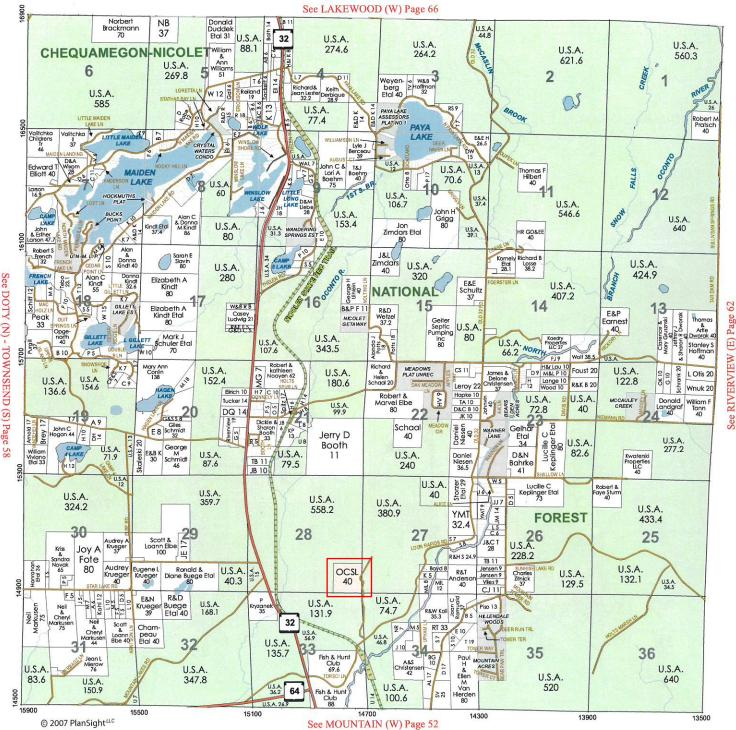
- For development projects, contingency and indirect costs are not eligible expenses.
- For acquisition projects, complete the Acquisition Project Cost Estimate Section of this form.





# RIVERVIEW (W)





"UP NORTH" REAL ESTATE, INC.


14140 Hwy. 32 • P.O. Box 219 • Mountain, WI 54149

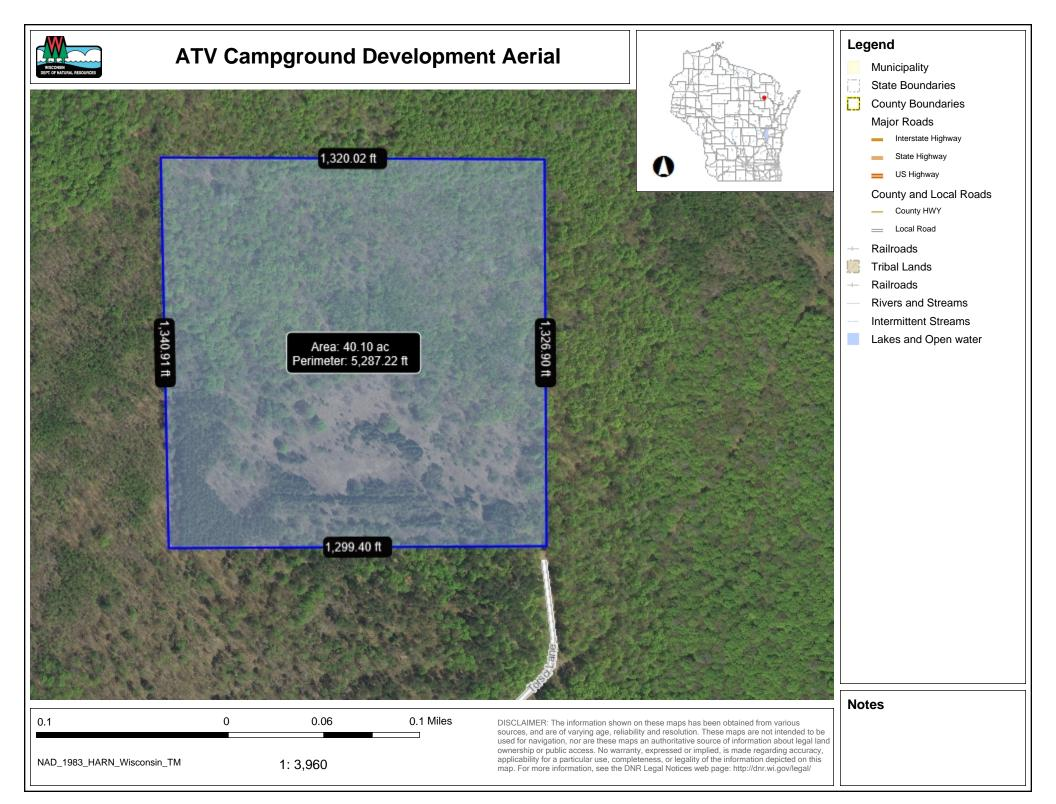
Phone: (715) 276-6528

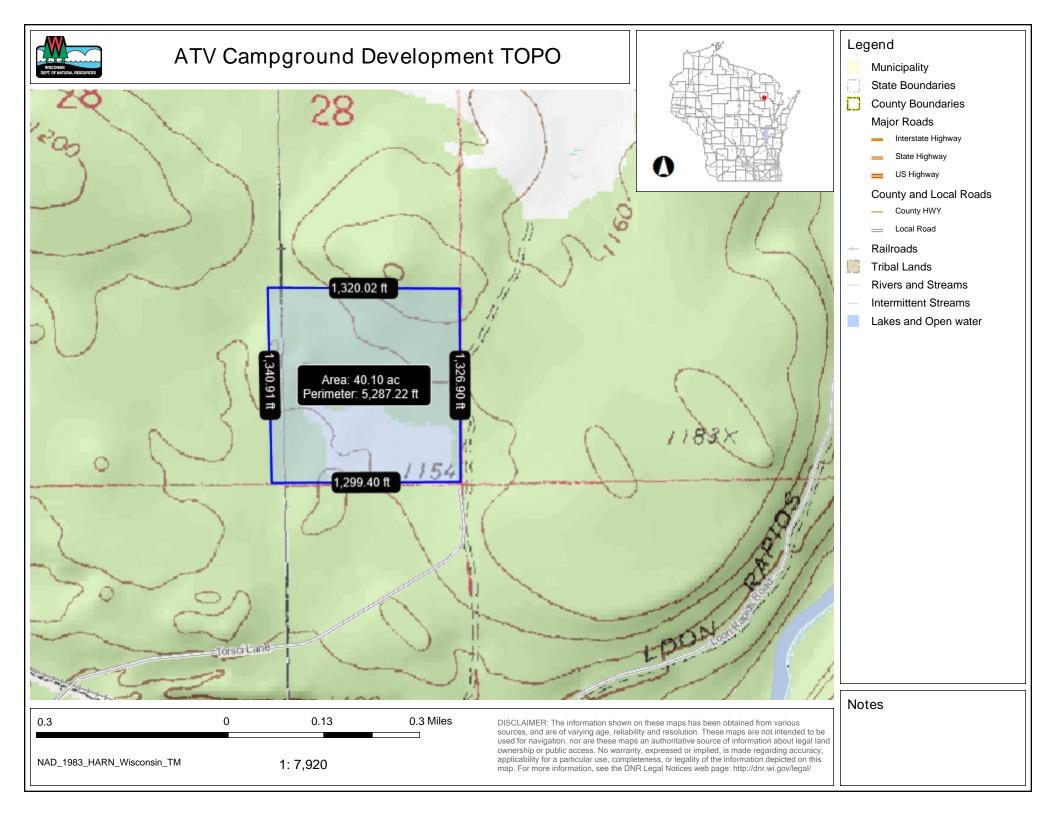
Cell: (715) 850-0897 • Fax: (715) 276-1573

www.upnorthrealestate.com erickson@upnorthrealestate.com

Your "UP NORTH" Real Estate Connection









# ATV Campground Development Wetland



1,320.02 ft Area: 40.10 ac Perimeter: 5,287.22 ft 1,299.40 ft

Legend Wetland Indicators Lake Class Areas Riverine/ditch Class Areas Wetland Class Areas Wetland Class Points Dammed pond Excavated pond Filled/drained wetland

Filled Points

Wetland Class Areas

Filled Areas

Lake Class Areas

Riverine/ditch Class Areas

Wetland too small to delineate Filled excavated pond

Wetland Class Areas

Wetland Class Points

Dammed pond

Excavated pond

Filled/drained wetland

Wetland too small to delineate

Filled excavated pond

Filled Points

Wetland Class Areas

Filled Areas

Waterway and Wetland Alterations

Formal/Informal Actions

**Exemption Determinations** 

Ordinary High Water Mark Determinations

Wetland Identifications and Confirmations

**Navigability Determinations** 

Notes

0.1 Miles 0.1 0 0.06 NAD\_1983\_HARN\_Wisconsin\_TM 1: 3,960

DISCLAIMER: The information shown on these maps has been obtained from various sources, and are of varying age, reliability and resolution. These maps are not intended to be used for navigation, nor are these maps an authoritative source of information about legal land ownership or public access. No warranty, expressed or implied, is made regarding accuracy, applicability for a particular use, completeness, or legality of the information depicted on this map. For more information, see the DNR Legal Notices web page: http://dnr.wi.gov/legal/