State of Wisconsin Department of Natural Resources dnr.wi.gov

Due Date: April 15

Motorized Recreation Grant Application

For: (choose all that apply)

Form 8700-159 (R 02/2024)

Page 1 of 5

Snowmobile	Trail	Δid
 OHOMAHIODHE	Han	Alu

**Notice:** Completion of this form is required under Wisconsin Statutes 23.09(26) and 23.33. Failure to complete this form will result in denial of financial assistance. Personally identifiable information found on this form is not intended to be used for any other purpose. The Department of Natural Resources (DNR) may provide this information to requesters as required by Wisconsin's Public Records law (ss. 19.31 – 19.39. Wis. Stats.)

matural Resources (DINR) may provide this info	mation	to requesters as r	equired by Wisconsin	i's Public Reco	ords law {ss. 19.31 – 1	19.39, Wis. Stats.}
Instructions: Applications may combine m	ore tha	in one source of	funds. They may		DNR Use Only	
be submitted for consideration of traditional Stewardship funding. Submit one copy of a necessary attachments. Send applications	I forms	and attachment	s. See Page 2 for	Category		Number
Section 1: Applicant Information						
Applicant / Organization Name			Check Recipient: I	ndividual oth	er than authorized in	dividual to act
Oconto County			on behalf of the ap	plicant. [	Select if the sam	
Individual Authorized to Act on Behalf of Ap	plicant	per Resolution	Check Recipient	Name (Name	e to Appear on Che	ck)
Monty Brink			Oconto County	Treasurer		
Title			Title			
Forestry, Parks, Recreation Administra	tor		Treasurer			
Address			Address			
301 Washington Street			301 Washington	Street		
City	State	ZIP Code	City		State	ZIP Code
Oconto	WI	54153	Oconto		WI	54153
Telephone Number	Email	Address				
(920) 834-6995	monty	.brink@co.oco	onto.wi.us			

Section 2: Project Information	Required	for all P	roject	s				
Project Title						Currer	nt Funded Miles	New Miles (if applicable)
Oconto County Riverview Tra	il Head De	velopn	nent					
County	Township	Range	<b>⊙</b> E	Section	1/4 1/4	1/4	GPS Coordinate	
Oconto	32 N	16	ŎW	28	SE	SE	Long88.49	

**Project Description Summary** 

Oconto County has plans to construct a Park and Ride Trail-head Parking Lot with Security lighting, bathroom, pavilion, playground, ATV wash station and day use area to include grills, picnic tables, garbage cans.

I certify that all maintenance land use agreements are on file.

equisition	Insurance Lea	Development \$539,320.00 ave Blank – DNR U	Bridge Rehab.	Trail Rehab.	Total Estimated Cost \$539,320.00
equisition		\$539,320.00		Trail Rehab.	
	Lea	,	se Only		\$539,320.00
	Lea	ve Blank - DNR U	se Only	<u> </u>	
e Miller (f. 1886)			oo only		
tion		V			
Horized Official	<u> </u>	For	ial's Title rest, Parks	Recoentra	n Administrati
thorized official	, I certify that, to the	best of my knowle	dge, the informatio	h in this application 15/24	is true and correct.
	Brink horized official	Brink horized official, I pertify that, to the	horized official, I pertify that, to the best of my knowle	Brink  Forest, Parks  horized official, I certify that, to the best of my knowledge, the information	brink horized official, I pertify that, to the best of my knowledge, the information in this application    Compared   Compared

Clear Data Print... Save...

**Note:** In order to fill and save this form electronically, it must be opened using Adobe Reader or Acrobat software. Save a copy of the file, open Adobe Reader, select File > Open and browse for the file you saved.

State of Wisconsin Department of Natural Resources PO Box 7921, Madison WI 53707-7921 dnr.wi.gov

## **Recreation Grant Project Cost Estimate Worksheet**

Form 8700-014 (R 02/23)

Page 1 of 2

For use with Recreation Grant Application Forms

Project Name:		Prepared By:	Date
Oconto County Rivery	iew Trail Head Development	Monty Brink	04/11/2024
County	Project Applicant:	Landowner Name	Public
Oconto	Oconto County	Oconto County	O Private

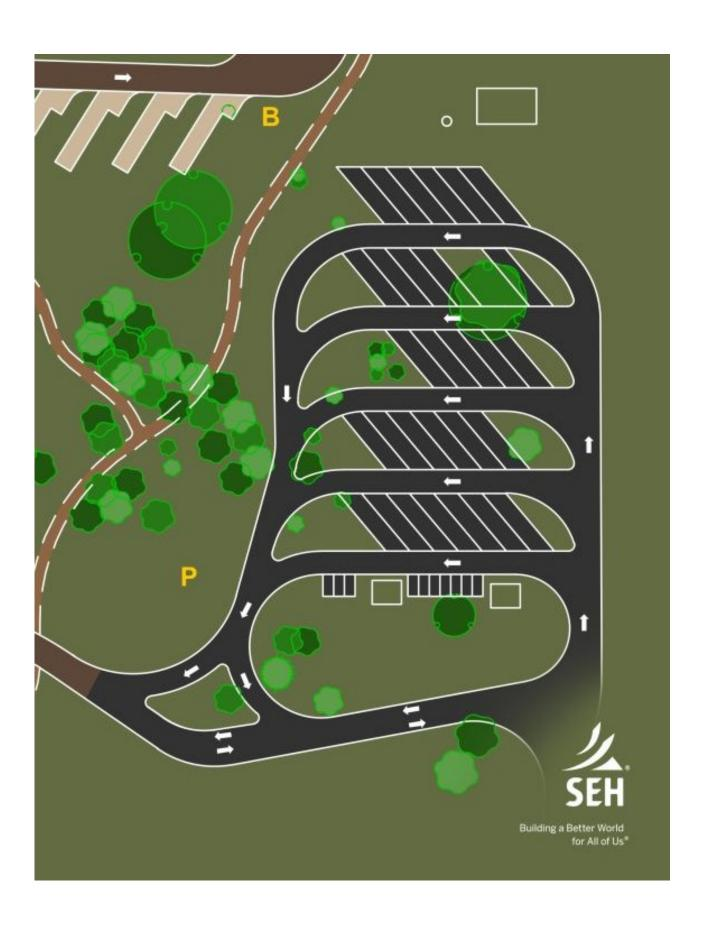
	Indicate - (C) Contract , (F) Force Acct., (D) Donated				
$\downarrow$	DEVELOPMENT PROJECT ITEMS  List by individual item or break down by Use Areas  (See Item List On Back Of This Form)	Quantity	Unit of Measure	Component Costs	Estimated Total Item Cost
С	Clear and Grub	5	acre	\$3,500.00	17,500.00
С	WPS Electrical Service to site	4,755	1f	\$30.00	142,650.00
С	Crushed Aggregate	1,165	cy	\$42.00	48,930.00
С	Pit Run	582	cy	\$30.00	17,460.00
С	Water Lines	300	1f	\$30.00	9,000.00
С	Well	1	ea	\$17,000.00	17,000.00
С	Underground Electric runs	300	1f	\$15.00	4,500.00
С	Light Poles	5	ea	\$120.00	600.00
С	ATV Wash Station	1	ea	\$5,000.00	5,000.00
С	Dump Station	1	ea	\$20,000.00	20,000.00
С	Privy Toilet	1	ea	\$60,000.00	60,000.00
С	Picnic Tables	8	ea	\$350.00	2,800.00
С	Playground	1	ea	\$30,000.00	30,000.00
С	Pavilion	1	ea	\$100,000.00	100,000.00
С	Grills	5	ea	\$250.00	1,250.00
С	Engineering	1	ea	\$62,630.00	62,630.00

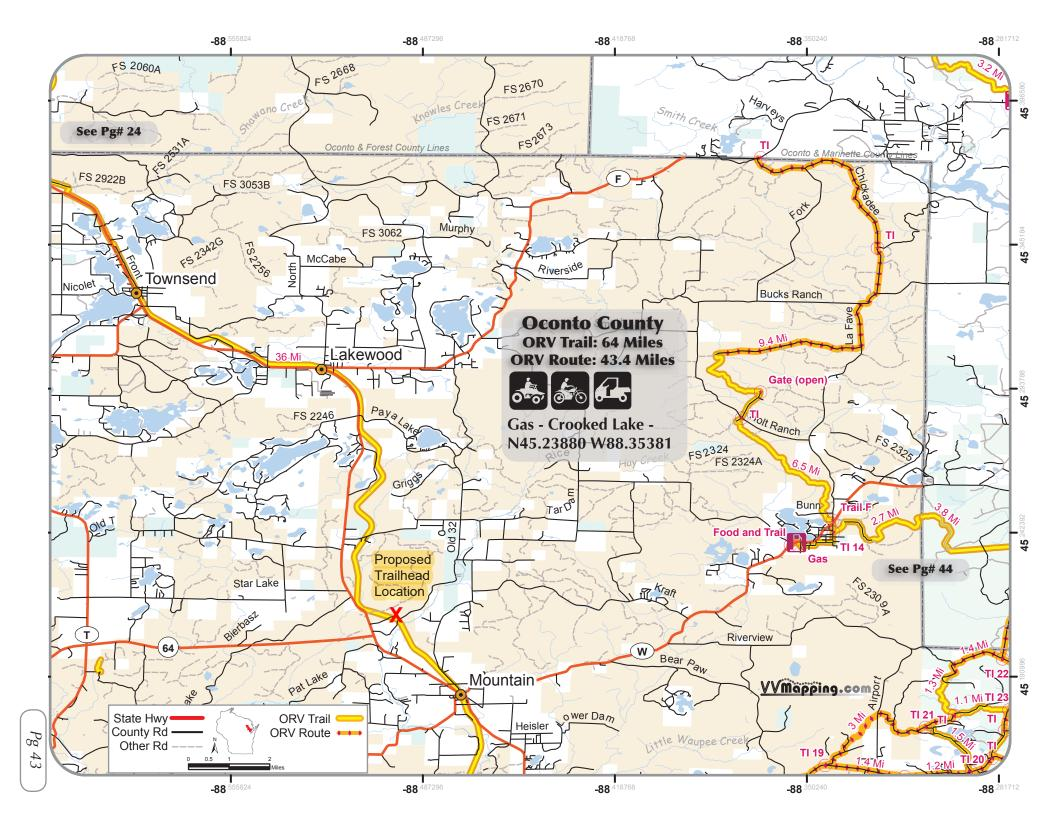
## NOTE:

- For development projects, contingency and indirect costs are not eligible expenses.
- For acquisition projects, complete the Acquisition Project Cost Estimate Section of this form.

TOTAL \$

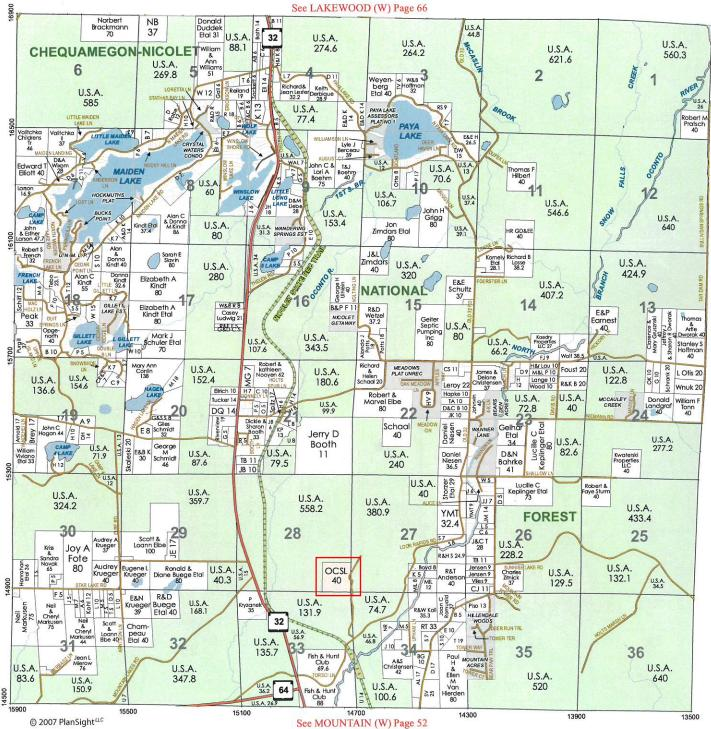
\$539,320.00





## RIVERVIEW (W)





"UP NORTH" REAL ESTATE, INC.


14140 Hwy. 32 • P.O. Box 219 • Mountain, WI 54149

Phone: (715) 276-6528

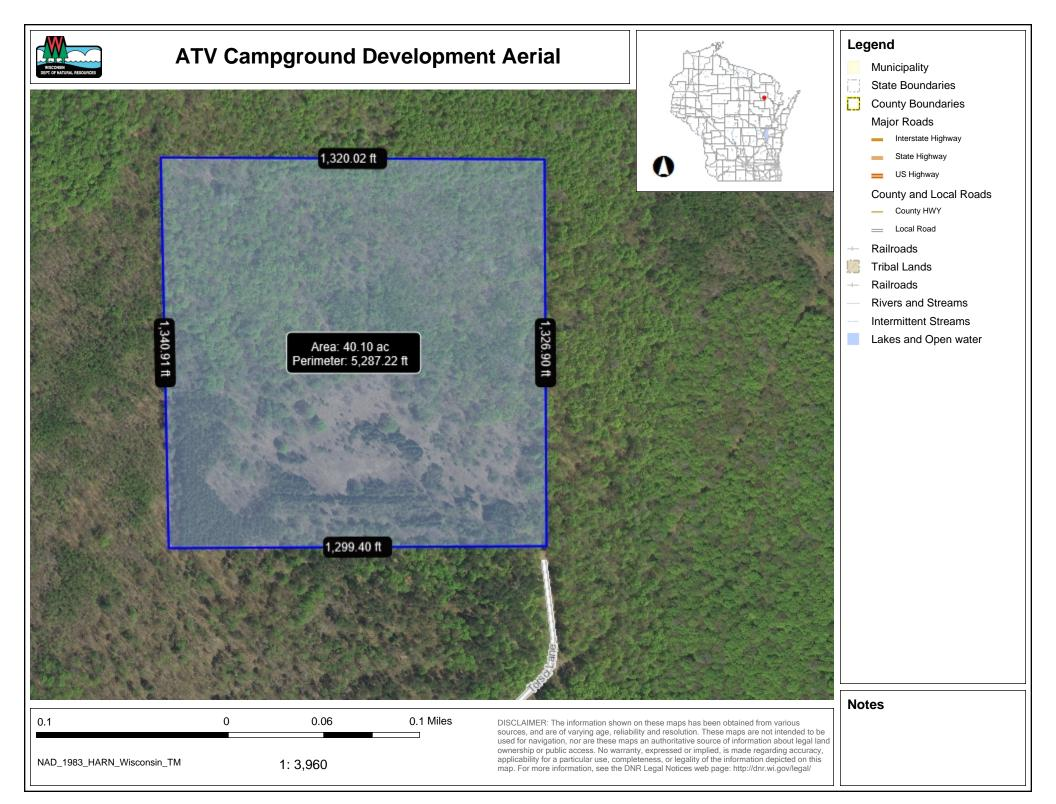
Cell: (715) 850-0897 • Fax: (715) 276-1573

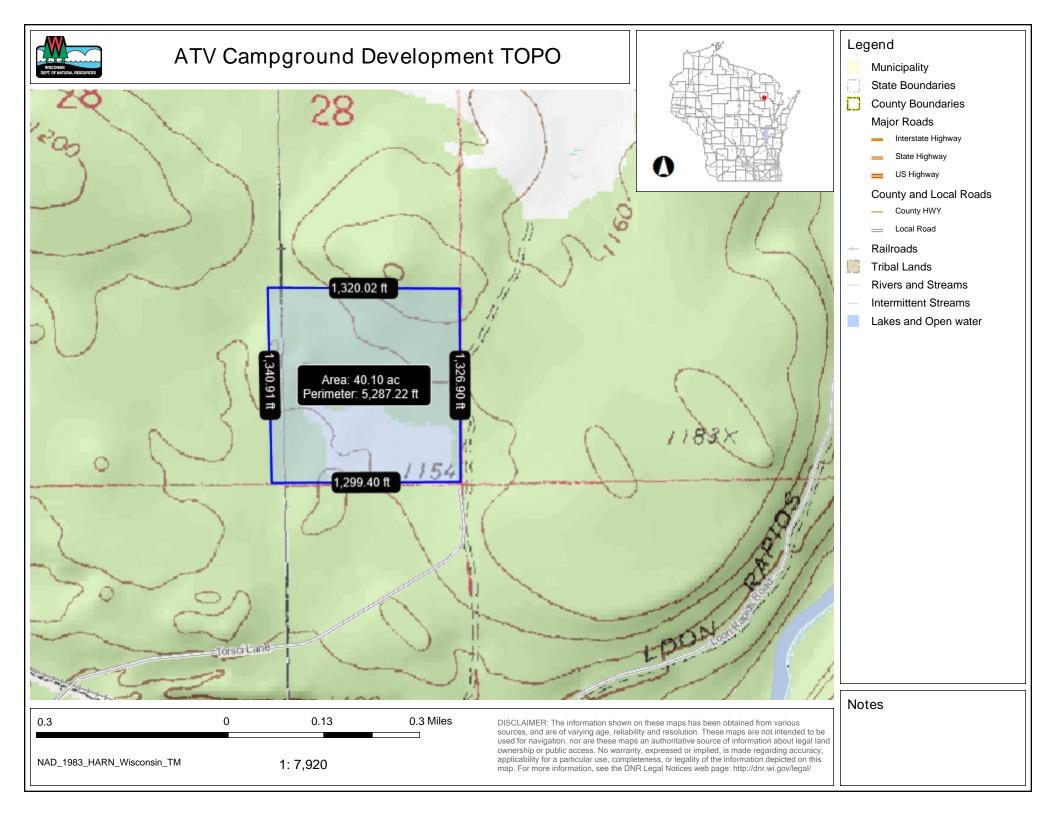
www.upnorthrealestate.com erickson@upnorthrealestate.com

Your "UP NORTH" Real Estate Connection



See DOTY (N) - TOWNSEND (S) Page 58

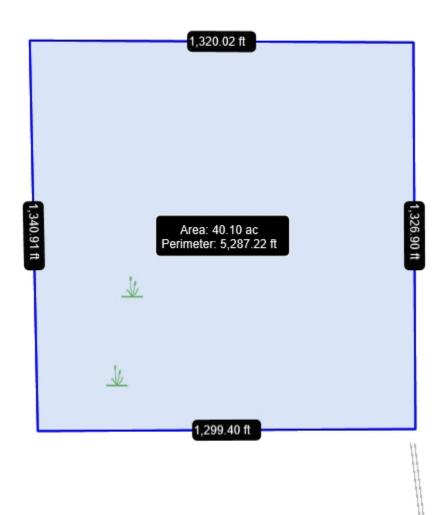






## ATV Campground Development Wetland





Wetland Class Points Dammed pond Excavated pond Filled/drained wetland Wetland too small to delineate Filled excavated pond Filled Points Wetland Class Areas Filled Areas Lake Class Areas Riverine/ditch Class Areas Wetland Class Areas Wetland Class Points Dammed pond Excavated pond Filled/drained wetland Wetland too small to delineate Filled excavated pond Filled Points Wetland Class Areas Filled Areas Waterway and Wetland

Legend

Wetland Indicators Lake Class Areas

Riverine/ditch Class Areas Wetland Class Areas

Alterations

Formal/Informal Actions

▲ Exemption Determinations

 Ordinary High Water Mark Determinations

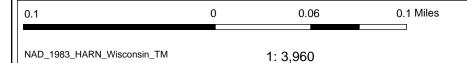
 Wetland Identifications and Confirmations

Navigability Determinations

•

Notes

Yes



DISCLAIMER: The information shown on these maps has been obtained from various sources, and are of varying age, reliability and resolution. These maps are not intended to be used for navigation, nor are these maps an authoritative source of information about legal land ownership or public access. No warranty, expressed or implied, is made regarding accuracy, applicability for a particular use, completeness, or legality of the information depicted on this map. For more information, see the DNR Legal Notices web page: http://dnr.wi.gov/legal/