#68 Marinette Co - ATV/UTV Trail Rehab - Homestead Lake Rd to FR 1514 State of Wisconsin **Motorized Recreation Grant Application** Department of Natural Resources For: (choose all that apply) Form 8700-159 (R 04/22) dnr.wi.gov Page 1 of 5 □ ATV/UTV Trail Aid Due Date: April 15 ☐ Snowmobile Trail Aid Notice: Completion of this form is required under Wisconsin Statutes 23.09(26) and 23.33. Failure to complete this form will result in denial of financial assistance. Personally identifiable information found on this form is not intended to be used for any other purpose. The Department of Natural Resources (DNR) may provide this information to requesters as required by Wisconsin's Public Records law {ss. 19.31 – 19.39, Wis. Stats.}. Instructions: Applications may combine more than one source of funds. They may **DNR Use Only** be submitted for consideration of traditional ATV, UTV, Snowmobile and Motorized Category Number Stewardship funding. Submit one copy of all forms and attachments. See Page 2 for necessary attachments. Send applications to your Community Services Specialist. Section 1: Applicant Information Applicant / Organization Name Check Recipient: Individual other than authorized individual to act on behalf of the applicant. Marinette County Select if the same as applicant. Individual Authorized to Act on Behalf of Applicant per Resolution Check Recipient Name (Name to Appear on Check) Ryan Bourassa Ryan Bourassa Title Title Forestry Administrator Forestry Administrator Address Address 1926 Hall Ave 1926 Hall Ave City ZIP Code State City State ZIP Code Marinette WI 54143 Marinette WI 54143 Telephone Number Email Address (715) 732-7526 ryan.bourassa@marinettecountywi.gov Section 2: Project Information Required for all Projects **Project Title Current Funded Miles** New Miles (if applicable) Trail Rehabilitation Homestead Lake Road Project County Township Range GPS Coordinates: Section 1/4 1/4 1/4 Lat. 45.46625 Marinette 35 N 17 OW 36 NW SW Long. -88.3213 **Project Description Summary** Marinette County proposes to complete a trail rehabilitation on the year round ATV/UTV Trail starting on the trail one (1) mile south of Homestead Lake Road where the trail leaves the powerline and travels northwest to Forest Road 1514. The trail is in an area has considerable elevation change which results in numerous curves to traverse those hills. There are a couple minor wetland pockets in the area however none are immediately adjacent to the trail. From the years of use, the trail has become washed out and lower than the surrounding terrain which causes the water to run down the trail causing additional washouts, exposing rocks and other hazards. The plan is to build up the trail bed using the adjacent on site soils. The goal is to slope the trail to disperse the water in a fashion which build up the trail to washouts. If it is determined that a more concentrated volume of water is going to occur some additional stone may be needed to control erosion. After the trail bed has been graded 6" gravel will be placed over the trail bed on major areas and 4" gravel on minor areas. These improvements should result in less trail maintenance for a safer and more enjoyable ride. 3.25 mi I certify that all maintenance land use agreements are on file. **Estimated Cost** Maintenance Acquisition Insurance Development Bridge Rehab. Trail Rehab. **Total Estimated Cost** \$86,793.00 \$86,793.00 Leave Blank - DNR Use Only Applicant Certification Printed Name of Authorized Official Official's Title

As the applicant's authorized official, I certify that, to the best of my knowledge, the information in this application is true and correct.

Forestry Administrator

Signature of Authorized Official

Ryan Bourassa

4 - 13 - 2023 Date Prepared

Motorized Recreation Grant Application

Form 8700-159 (R 04/22) Page 5 of 5

| Appendix B – | Required for | Trail/Qual | ified Tro | ute Rel | nab, Re | route, d | or Develop | ment | |
|------------------------------------|--|--|----------------------------|------------|------------------------|----------------|------------------------|-----------------------|---------------------------------------|
| | | ıte [| ☐ New Trail | | ☐ Trail Reroute (Manda | | | ory or Discretionary) | |
| County | | Township Ra | ⊕E | Section | 1/4 1/4 | 1/4 | GPS Coordi Lat. 45. | nates: 46625 | |
| Marinette | | 35 N | 17 Ow | 36 | NW | SW | Long88 | .3213 | |
| Funded Trail Nam | <u>e or Number (SN</u> | IARS if applic | able) | Ha pas | | ever rec | | ment or Year: | rehabilitation funds in the |
| Trail is located on Private pro | _ | lic property | Length | of Easer | | andowne N/A | r Use Agreem | nent years | Expiration Date |
| Landowner Where | Trail is Located | | | | | | Telephone N | | |
| Marinette Count | у | | | | | | (715) 732-7526 | | |
| What other recrea | tional trail uses a | are planned fo | r this trail? | | | - | | | |
| Currently a snow | | s planned, hov | w much of t | he trail d | evelopme | nt/rehab. | cost will be p | aid for b | by other users? |
| None | | | | | | | | | |
| How many miles v | vould be affected | l if this project | is not fund | ed? | Will this re | esult in cl | osure of a tra | il? | |
| | 3.2 | 5 | | | | | | O Y | es No |
| Is this a critical se | | all trail system | NT. | | onable a le alterna | | ? rail needs so | me atte | ntion. |
| Does any section contain a bridge? | of this trail Yes | lan in th | s bridge red e next few | | abilitation Y | _ | | is the we | eight of your puller & drag/ ment? |
| | | | | | | | | | lbs. |
| ◯ Yes ⊙ No | Have you conta | cted your loca | I DNR Wat | er Manag | ement S | pecialist (| WMS) regard | ding a pe | ermit? |
| ◯ Yes ● No | Is a permit need | s a permit needed? (Please provide any written correspondence from WMS.) | | | | | | | |
| ◯ Yes ⊙ No | Will this project | Will this project be located near or cross any intermittent or perennial waterway? Surface Water Data Viewer | | | | | | | |
| ◯ Yes 	● No | Will this project | Will this project be located near or cross any wetland? | | | | | | | |
| ◯ Yes ⊙ No | Will this project involve land disturbance – including clearing and grubbing – of 1 acre or more of land? (Less than 4/10th mile for a typical trail) DNR Storm Water Contact List | | | | | | | | |

Trail Project Detailed Description

Marinette County proposes to complete a trail rehabilitation on the year round ATV/UTV Trail starting on the trail one (1) mile south of Homestead Lake Road where the trail leaves the powerline and travels northwest to Forest Road 1514. The trail is in an area has considerable elevation change which results in numerous curves to traverse those hills. There are a couple minor wetland pockets in the area however none are immediately adjacent to the trail. From the years of use, the trail has become washed out and lower than the surrounding terrain which causes the water to run down the trail causing additional washouts, exposing rocks and other hazards. The plan is to build up the trail bed using the adjacent on site soils. The goal is to slope the trail to disperse the water in a fashion which does not result in washouts. If it is determined that a more concentrated volume of water is going to occur some additional stone may be needed to control erosion. After the trail bed has been graded 6" gravel will be placed over the trail bed on major areas and 4" gravel on minor areas. These improvements should result in less trail maintenance for a safer and more enjoyable ride.

At the present time the plan is to obtain gravel for the project from a non-metallic mine located off County C just west of the Village of Wausaukee limits.

Trail is a Summer/Winter ATV/UTV and snowmobile trail.

Pictures will be taken and sent once snow melts.

State of Wisconsin Department of Natural Resources PO Box 7921, Madison WI 53707-7921 dnr.wi.gov

Recreation Grant Project Cost Estimate Worksheet

Form 8700-014 (R 02/23)

Page 1 of 2

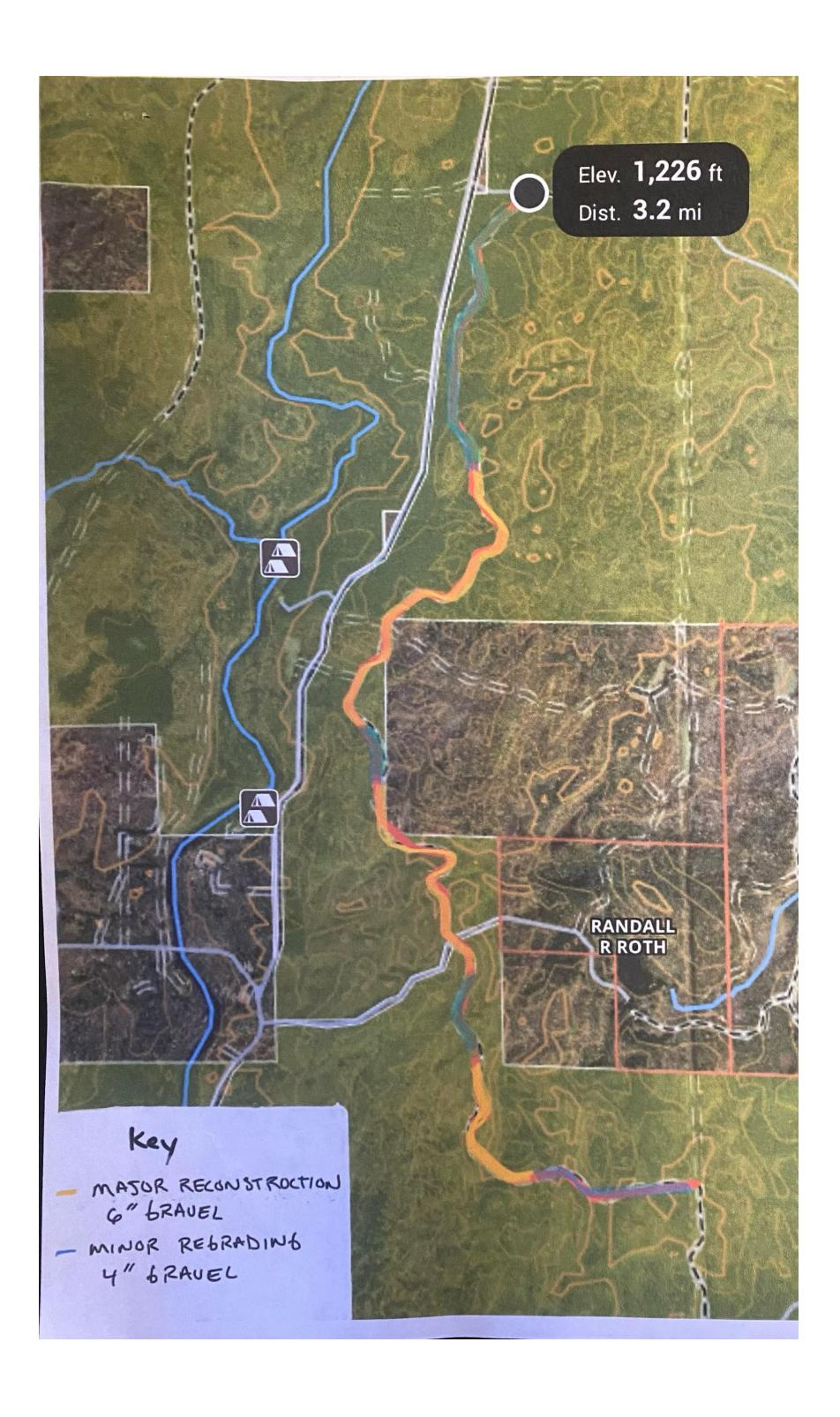
For use with Recreation Grant Application Forms

| Project Name: | | Prepared By: | Date | |
|--|--------------------|------------------|------------|--|
| Trail Rehabilitation Homestead Lake Road Project | | Ryan Bourassa | 04/13/2023 | |
| County | Project Applicant: | Landowner Name | Public | |
| Marinette | Marinette County | Marinette County | O Private | |

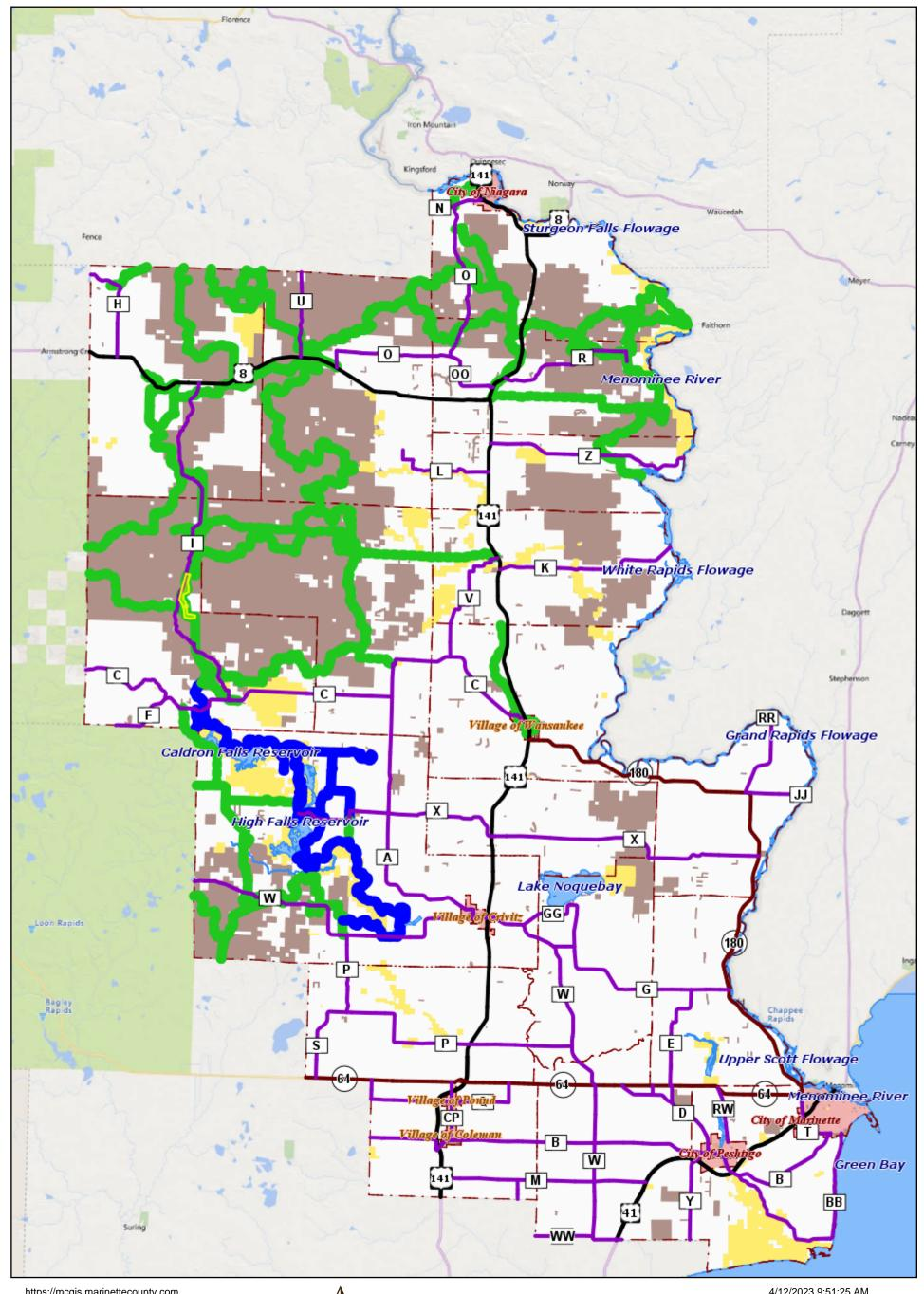
| | DEVELOPMENT PROJECT ITEMS List by individual item or break down by Use Areas (See Item List On Back Of This Form) | Quantity | Unit of Measure | Component Costs | Estimated Total Item Cost |
|---|---|----------|--------------------|--------------------|---------------------------|
| C | Buildup trail bed with onsite soils adjacent to trail | 1 | | \$11,200.00 | 11,200.00 |
| C | 3/4 inch Gravel - Purchase and Haul | 3,636 | су | \$19.25 | 69,993.00 |
| C | Spread and compact aggregate | 1 | | \$5,600.00 | 5,600.00 |
| | | | | | |
| | | | | | |
| | | | | | |
| | | | | | |
| | | | | | |
| | | | | | |
| | | | | | |
| | | | | | |
| | | | | | |
| | | | | | |

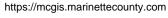
NOTE:

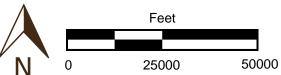
- For development projects, contingency and indirect costs are <u>not</u> eligible expenses.
- For acquisition projects, complete the Acquisition Project Cost Estimate Section of this form.



Trail Rehabilitation Homestead Lake Road Project





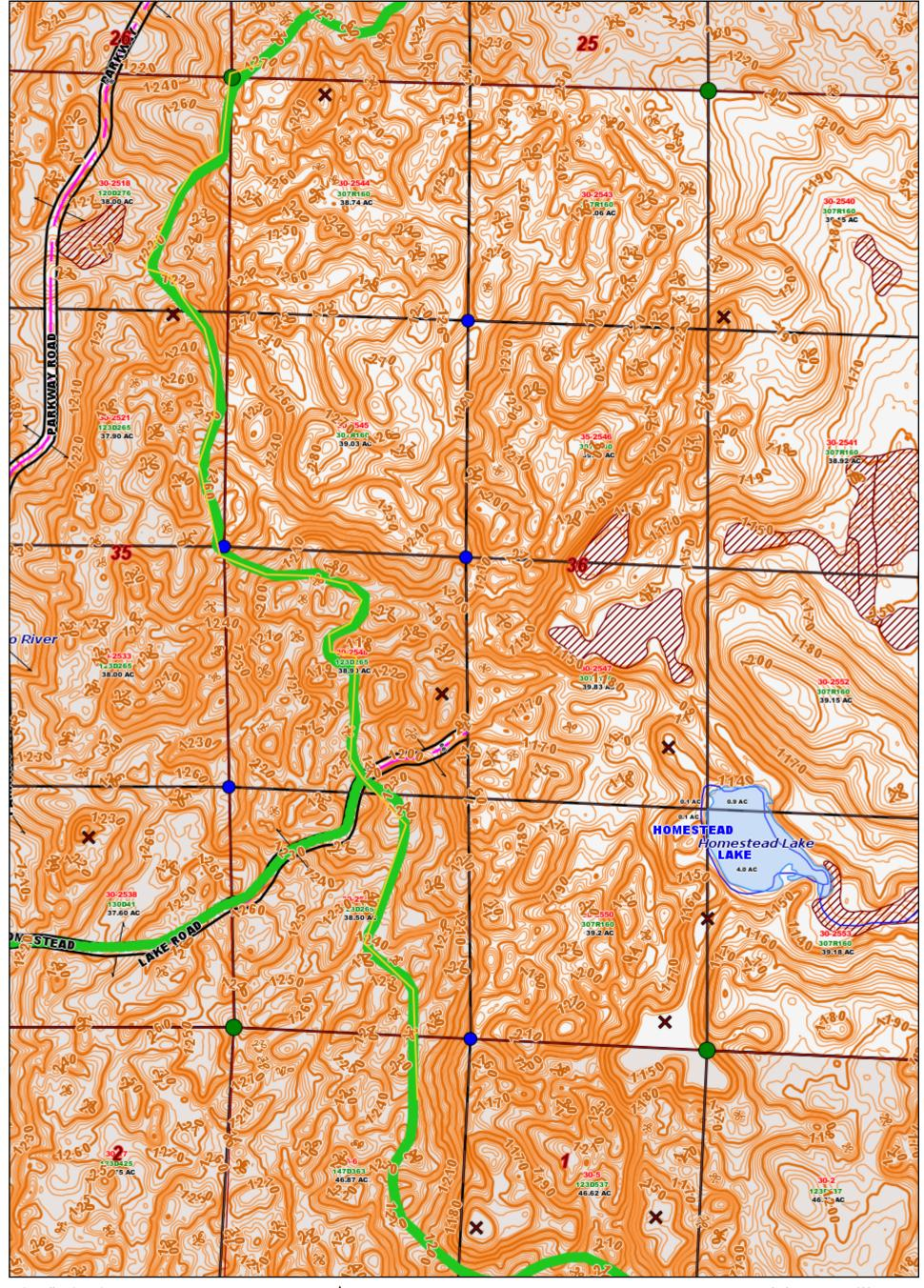


4/12/2023 9:51:25 AM



Notice/Disclaimer: The land records site is intended to be a general guide to property and land information, and does not represent a survey of real property nor should it be used or referenced to for conveyance of real property, guaranteeing title thereto or making official determinations of building development, permitting or other activity. Contact the appropriate County Department to obtain original source documents or for official determinations. This information has been developed from various sources and although efforts have been made to ensure accuracy and reliability; errors, omissions and variable conditions originating from compilation and sources used to develop the information may be reflected herein. In addition, land information is constantly changing and the most current or accurate data might not be represented. The information accessible through this site is represented "as its without warranty of any kind, either expressed or implied, or statutory, including, but not limited to, the implied warranties or merchantability and fitness for a particular purpose. No guarantee of accuracy, completeness or currentness is granted nor is any responsibility for reliance thereon assumed. The user assumes the entire risk as to the quality, use and reliability of the entire information. Marinette County does not accept any liability for damages or misrepresentation of any kind caused by inaccuracies in the information and in no event shall Marinette County, its elected or appointed officials or employees be liable for direct, incidental, consequential or special damages of any kind.

Homestead Lake Rd Trail Rehab Sec. 36 2ft contours/wetlands



https://mcgis.marinettecounty.com

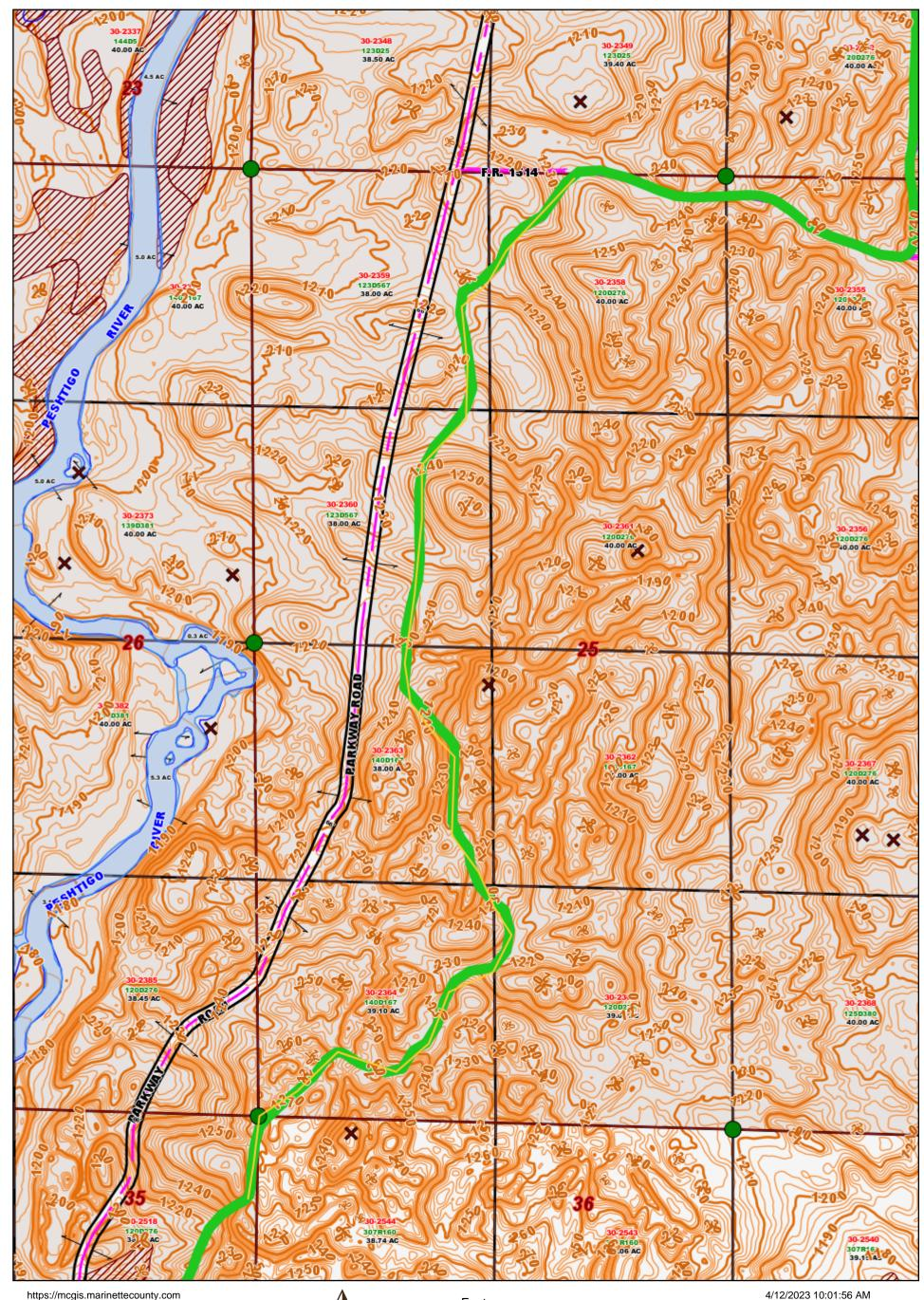


4/12/2023 10:07:08 AM

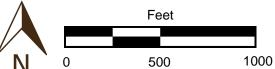


Notice/Disclaimer: The land records site is intended to be a general guide to property and land information, and does not represent a survey of real property nor should it be used or referenced to for conveyance of real property, guaranteeing title thereto or making official determinations of building development, permitting or other activity. Contact the appropriate County Department to obtain original source documents or for official determinations. This information has been developed from various sources and although efforts have been made to ensure accuracy and reliability; errors, omissions and variable conditions originating from compilation and sources used to develop the information may be reflected herein. In addition, land information is constantly changing and the most current or accurate data might not be represented. The information accessible through this site is represented "as its without warranty of any kind, either expressed or implied, or statutory, including, but not limited to, the implied warranties or merchantability and fitness for a particular purpose. No guarantee of accuracy, completeness or currentness is granted nor is any responsibility for reliance thereon assumed. The user assumes the entire risk as to the quality, use and reliability of the entire information. Marinette County does not accept any liability for damages or misrepresentation of any kind caused by inaccuracies in the information and in no event shall Marinette County, its elected or appointed officials or employees be liable for direct, incidental, consequential or special damages of any kind.

Homestead Lake Rd Trail Rehab Sec. 25 2ft contours/wetlands



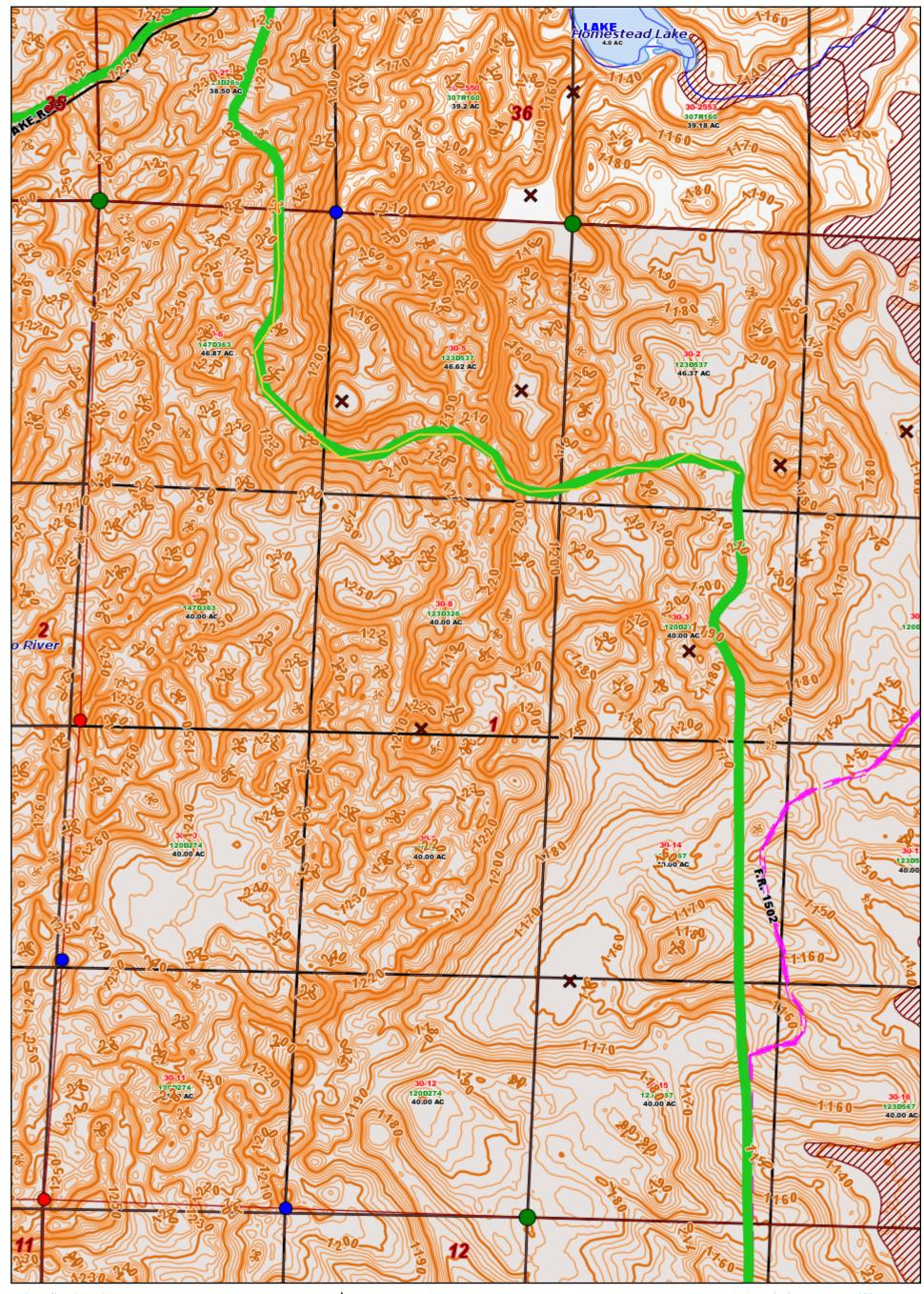
https://mcgis.marinettecounty.com



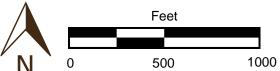


Notice/Disclaimer: The land records site is intended to be a general guide to property and land information, and does not represent a survey of real property nor should it be used or referenced to for conveyance of real property, guaranteeing title thereto or making official determinations of building development, permitting or other activity. Contact the appropriate County Department to obtain original source documents or for official determinations. This information has been developed from various sources and although efforts have been made to ensure accuracy and reliability; errors, omissions and variable conditions originating from compilation and sources used to develop the information may be reflected herein. In addition, land information is constantly changing and the most current or accurate data might not be represented. The information accessible through this site is represented "as is" without warranty of any kind, either expressed or implied, or statutory, including, but not limited to, the implied warranties or merchanbility and filmess for a particular purpose. No guarantee of accuracy, completeness is granted nor is any responsibility for reliance thereon assumed. The user assumes the entire risk as to the quality, use and reliability of the entire information. Marinette County does not accept any liability for damages or misrepresentation of any kind caused by inaccuracies in the information and in no event shall Marinette County, its elected or appointed officials or employees be liable for direct, incidental, consequential or special damages of any kind.

Homestead Lake Rd Trail Rehab Sec. 1 2ft contours/wetlands



https://mcgis.marinettecounty.com



4/12/2023 10:09:04 AM



Notice/Disclaimer: The land records site is intended to be a general guide to property and land information, and does not represent a survey of real property nor should it be used or referenced to for conveyance of real property, guaranteeing title thereto or making official determinations of building development, permitting or other activity. Contact the appropriate County Department to obtain original source documents or for official determinations. This information has been developed from various sources and although efforts have been made to ensure accuracy and reliability; errors, omissions and variable conditions originating from compilation and sources used to develop the information may be reflected herein. In addition, land information is constantly changing and the most current or accurate data might not be represented. The information accessible through this site is represented "as its without warranty of any kind, either expressed or implied, or statutory, including, but not limited to, the implied warranties or merchantability and fitness for a particular purpose. No guarantee of accuracy, completeness or currentness is granted nor is any responsibility for reliance thereon assumed. The user assumes the entire risk as to the quality, use and reliability of the entire information. Marinette County does not accept any liability for damages or misrepresentation of any kind caused by inaccuracies in the information and in no event shall Marinette County, its elected or appointed officials or employees be liable for direct, incidental, consequential or special damages of any kind.

