#43 Oneida - New Summer Trail - Schoepke Dump Rd

State of Wisconsin Department of Natural Resources dnr.wi.gov

Motorized Recreation Grant Application

For: (choose all that apply)

Form 8700-159 (R 04/22) Page 1 of 5

Due Date: April 15

☑ ATV/UTV Trail Aid☑ Snowmobile Trail Aid

Notice: Completion of this form is required under Wisconsin Statutes 23.09(26) and 23.33. Failure to complete this form will result in denial of financial assistance. Personally identifiable information found on this form is not intended to be used for any other purpose. The Department of Natural Resources (DNR) may provide this information to requesters as required by Wisconsin's Public Records law {ss. 19.31 – 19.39, Wis. Stats.}.

Instructions: Applications may combine more than one source of						runds. They may			DNR Use Only				
be submitted for of Stewardship fund necessary attach	ing. Submit one c	copy of all	forms	and attac	hments.	See Pa	age 2 f	or	Categor	У			Number
Section 1: Appl	licant Informatio	on			a marcha		Contract I	2853	The second	No 40 Marc			
Applicant / Organ	ization Name				C	Check F	Recipie	ent: In	ndividual	other tha	n autho	rized in	dividual to act
Oneida County	Forestry Depart	tment			C	n beha	alf of th	e app	olicant.	🗌 Se	elect if t	he sam	ne as applicant.
Individual Authori	zed to Act on Beh	nalf of App	licant	per Reso	lution C	Check	Recipi	ent N	Name (N	lame to A	ppear	on Che	ck)
Eric Rady					A	Attn: 1	Forest	rv D	epartm	ent			
Title						itle			T				
Assistant Forest	t Director												
Address					F	ddress	3						
PO Box 400- C	ourthouse												
City	ourthouse		State ZIP Code			City						State	ZIP Code
Rhinelander						,							
Telephone Numb	er		WI 54501 Email Address										1
			191		ido mi u								
(715) 369-6234 Section 2: Proje			-	aco.one		IS	Sec. 1	14.45	1		and the second		
Project Title	ectimoniation	Required	TOT at	reioject	3		Cu	rrent	Funde	d Miles	New N	Ailes (if	applicable)
Dump Rd ATV	Trail						46.	8			1.6	Ì	
County	Truit	Township	Range		Section	1/4 1/4	1/4	.0		oordinate			
Oneida		35 N		Í OV	6				Lat.				
$ \times $ I certify that a	all maintenance la	nd use ag	reeme	nts are o	n file.								
Estimated Cost			1 Cart			E.P.							
Maintenance	Acquisition	Insuran	се	Dev	elopmen	t I	Bridge	Reha	ab.	Trail Reha	ab.	Total	Estimated Cost
\$1,280.00					\$88.X	XXX							\$89,490,00
				Leave E	Blank – D		se Onl	у					
					\$87,91	0.00							\$89,190.00
Applicant Certif	ication			Company Sing	CT COLLEGE	No.				No. of Lot	1000		<i>40,</i> 1 <i>)0.00</i>
Printed Name of		l				Officia	al's Titl	е					
Eric Rady						Assis	tant F	orest	t Direct	tor			
As the applicant's	authorized officia	had	that, t	o the bes	t of my k				rmation				

Oneida County Forestry Department

Motorized Recreation Grant Application

Form 8700-159 (R 04/22) Page 5 of 5

Appendix B – Required for Trail/Qualified Troute Rehab, Rerout	e, or Development					
☐ Trail Rehab ☐ Qualified Troute ⊠ New Trail ☐	Trail Reroute (Mandatory or Discretionary)					
County Township Range • E Section 1/4 1/4 1/4	GPS Coordinates: Lat.					
Oneida 35 N 11 OW 6	Long.					
	received development or rehabilitation funds in the Yes No Year: \$					
Trail is located on: Length of Easement or Landow Private property Public property	vner Use Agreement Expiration Date years					
Landowner Where Trail is Located	Telephone Number					
Town of Schoepke						
What other recreational trail uses are planned for this trail?						
Current Snowmobile Club Trail (un-funded) If there are other Recreational uses planned, how much of the trail development/ref	nab. cost will be paid for by other users?					
How many miles would be affected if this project is not funded? Will this result i 1.6	n closure of a trail? O Yes					
	tive? n in our system. This will connect Monico to County to Oneida County to Langlade County					
Does any section of this trail contain a bridge?Will this bridge require rehabilitation now or in the next few years?YesNo	No What is the weight of your puller & drag/ grading equipment?					
Yes O No Have you contacted your local <u>DNR Water Management Specia</u>						
○ Yes ● No Is a permit needed? (Please provide any written correspondence from WMS.)						
Yes No Will this project be located near or cross any intermittent or perennial waterway? Surface Water Data Viewer						
Yes O No Will this project be located near or cross any wetland?						
Yes No Will this project involve land disturbance – including clearing and grubbing – of 1 acre or more of land? (Less than 4/10th mile for a typical trail) <u>DNR Storm Water Contact List</u>						

Trail Project Detailed Description

See attached narrative for project details. Project will require stormwater permit since disturbance will be over 1 acre. No wetland fill permits needed per Jared Seidl (DNR water regs).

Recreation Grant Project Cost Estimate Worksheet Page 1 of 2

Form 8700-014 (R 07/14) For use with Recreation Grant Application Forms

Project Name:		Prepared By:	Date
Dump Rd ATV T	rail	Oneida County Forestry Dept	03/16/2023
County	Project Applicant:	Landowner Name	Public
Oneida	Oneida County Forestry Dept	Town of Schoepke	O Private

\downarrow	DEVELOPMENT PROJECT ITEMS List by individual item or break down by Use Areas (See Item List On Back Of This Form)	Quantity	Unit of Measure	Component Costs	Estimated Total Item Cost	
С	Pit-run fill	2,588	ton	\$3.00	\$7,764.00	
С	4"-6" rock	112	ton	\$33.00	\$3,696.00	
С	Medium riprap	20	ton	\$33.00	\$660.00	
С	Culverts	80	ft	\$17.00	\$1,360.00	
С	Geogrid	350	ft	\$3.00	\$1,050.00	
С	silt fence	37	roll	\$29.00	\$1,073.00	
С	Brush mowing	1	ea	\$4,500.00	\$4,500.00	
С	3/4" gravel	923	ton	\$9.00	\$8,307.00	
ХX	NXXXIXSIQNAQX	1	ea	XSXOOXOX	\$308.00	
С	ATV Gates	2	ea	\$1,000.00	\$2,000.00	
С	Stormwater permit	1	ea	\$4,000.00	\$4,000.00	
С	Equipment	1	ea	\$30,000.00	\$30,000.00	
С	Labor	1	ea	\$22,000.00	\$22,000.00	
С	OCFD Admin	1	ea	\$1,000.00	\$1,000.00	
С	Trail signage	1	ea	\$500.00	\$500.00	
	TOTAL\$					

NOTE: For acquisition projects, complete the Acquisition Project Cost Estimate Section \$87,910.00

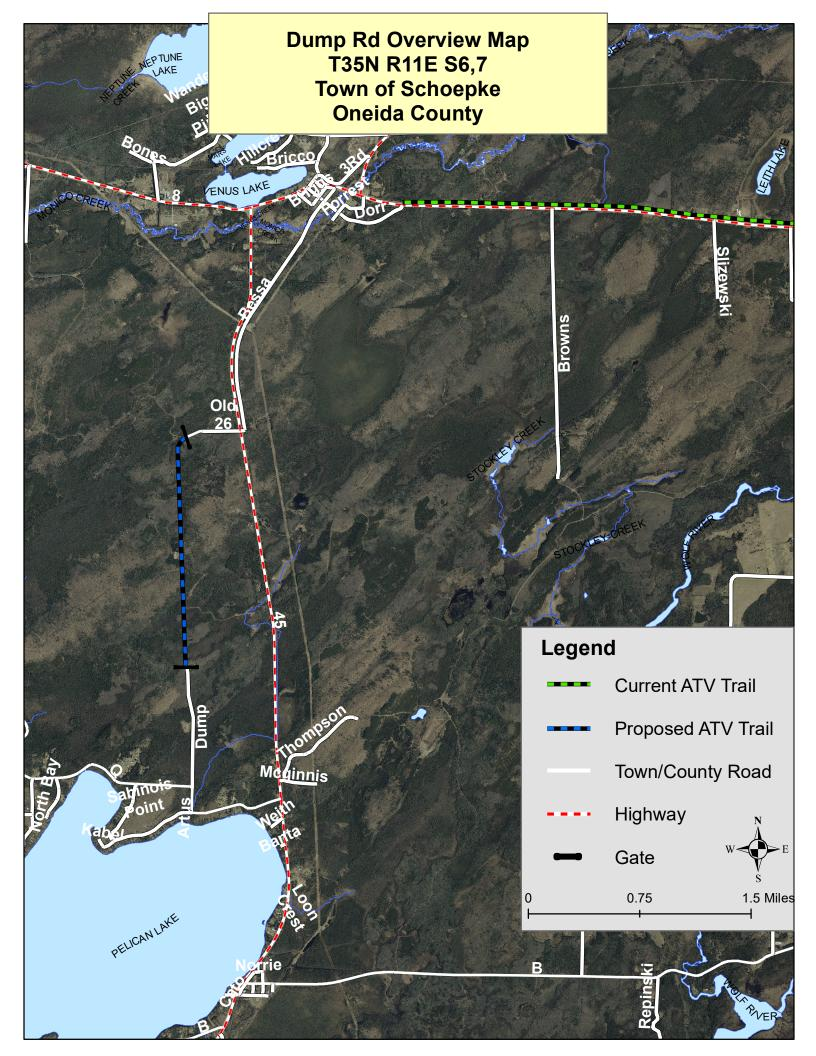
Dump Rd ATV Trail Development

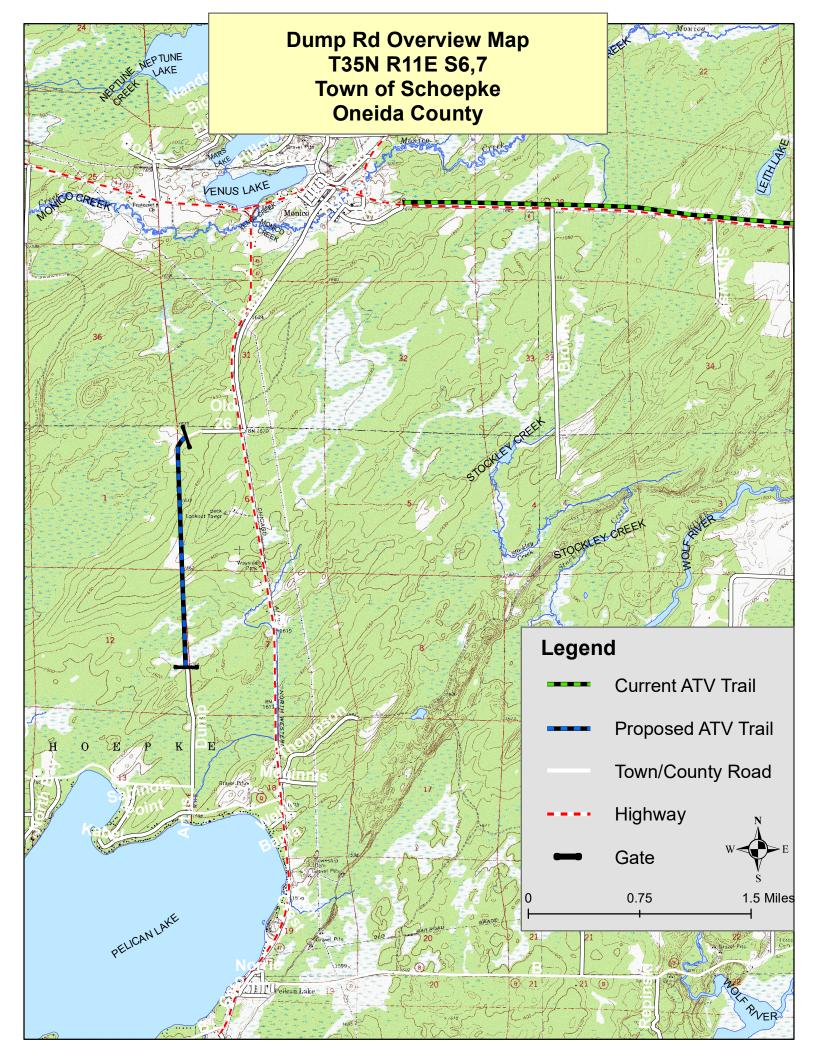
The Oneida County Forestry Department along with the Oneida County ATV Council would like to apply for a grant to develop approximately 1.6 miles of new ATV trail in the Town of Schoepke. This new trail segment is the next piece in the connection between Forest, Oneida, and Langlade Counties. With the development of the new trail along Highway 8 the Town of Monico (Oneida County) and Crandon (Forest County) are now connected. This new 1.6 miles of trail along with open Town roads will let riders go south to the Pelican Lake area and eventually into Langlade County.

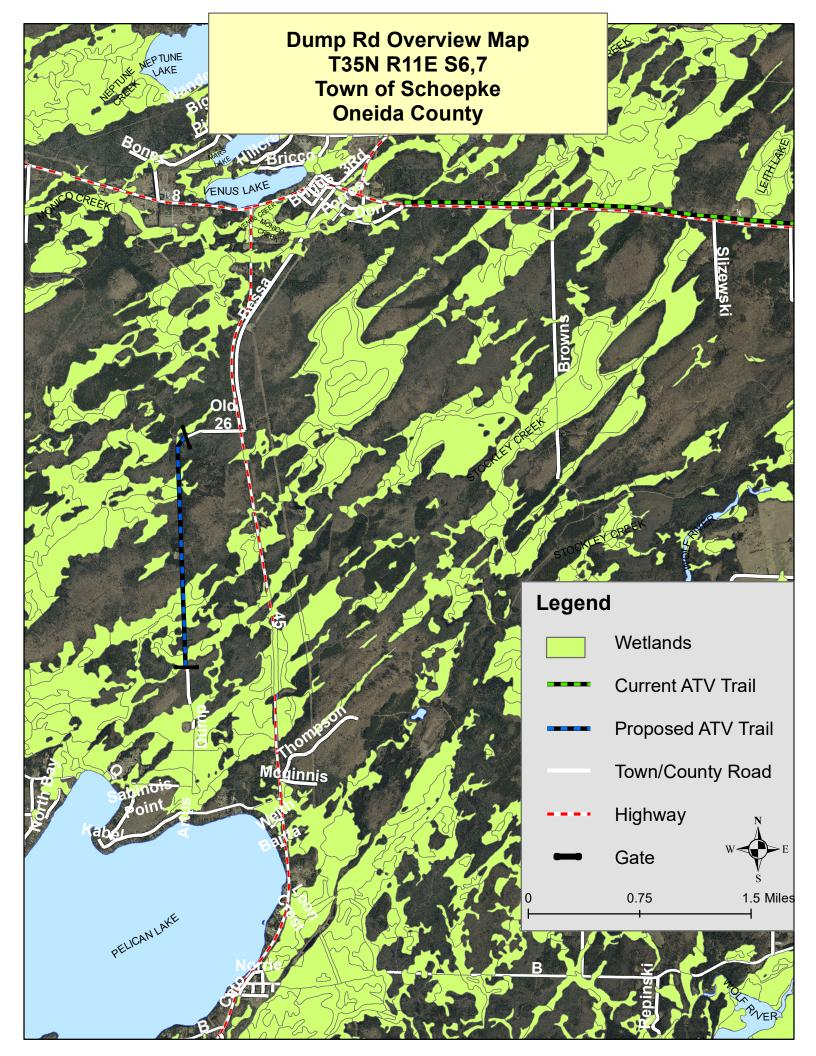
This trail will be on a Town of Schoepke unmaintained road which is gated to allow only ATV/UTV traffic during the spring/summer/fall season. This road doesn't receive gas tax and has not been maintained in many years. This trail is currently a Snowmobile "club" trail maintained by the Hodag Sno-trails club during the winter season.

The objective is to bring the trail back up to grade by filling in holes with pit-run fill and capping with gravel. Culverts will be installed at appropriate distances to facilitate cross drainage under the trail surface. This is all on an old roadbed so no wetland fill permits are needed. This was confirmed by Jared Seidl via a site visit in summer 2022. A stormwater permit will be required due to overall disturbance being over 1 acre.

Oneida County is an audited and certified county through the Sustainable Forestry Initiative (SFI) and Forest Stewardship Council (FSC). The SFI and FSC standards include forest roads and motorized recreational trails that must adhere to BMP's and protect water quality. These standards address the layout, construction and maintenance of roads, recreational trails and skid trails to protect waters to make sure the quality of the roads and surrounding areas are sustainable and degraded.







Dump Road ATV Trail Photo Log





Town of Schoepke Oneida County Pelican Lake, Wisconsin

Resolution #02-2023

Resolution to approve use of a segment of Town of Schoepke road extending from Dump Road on the south to Old 26 on the north.

Resolved, by the Town Board of the Town of Schoepke, Oneida County, Wisconsin

Whereas, the Pel-Cho Mud Nutz ATV/UTV Club proposes use of a gated segment of the Dump Road to Old 26 (attached map), and

Whereas, the trail would be used for ATV/UTV vehicles only, and

Whereas, all costs associated with the trail and all maintenance necessary as a result of ATV/UTV use would be the responsibility of the Pel-Cho Mud Nutz ATV/UTV Club, and

Whereas, a gate design which will follow Oneida County ATV/UTV standard design with a three post gate system will be installed and maintained by the club, and

Whereas, access through the gate will follow Oneida County ATV/UTV/snowmobile trail openings and closings schedule or by mutual agreement between the club and the town should the county schedule not be followed,

Therefore, be it resolved that the Town of Schoepke approves the requested use.

Adopted this 14th day of March 2023 by the Town Board of the Town of Schoepke, Oneida County, Wisconsin.

Edward Mas, Chairman

harles Moore

Charles Moore, Supervisor

Robert Mott, Supervisor

Attest: