Clear Data Print... Save...

**Note:** In order to fill and save this form electronically, it must be opened using Adobe Reader or Acrobat software. Save a copy of the file, open Adobe Reader, select File > Open and browse for the file you saved.

State of Wisconsin
Department of Natural Resources
dnr.wi.gov

#### **Motorized Recreation Grant Application**

**For:** (choose all that apply)

Form 8700-159 (R 04/22)

Page 1 of 5

Due Date: April 15 #38 FCPC Stone Lake North

☐ Snowmobile Trail Aid

⋈ ATV/UTV Trail Aid

**Notice:** Completion of this form is required under Wisconsin Statutes 23.09(26) and 23.33. Failure to complete this form will result in denial of financial assistance. Personally identifiable information found on this form is not intended to be used for any other purpose. The Department of Natural Resources (DNR) may provide this information to requesters as required by Wisconsin's Public Records law {ss. 19.31 – 19.39, Wis. Stats.}.

**Instructions:** Applications may combine more than one source of funds. They may be submitted for consideration of traditional ATV, UTV, Snowmobile and Motorized Stewardship funding. Submit one copy of all forms and attachments. See Page 2 for necessary attachments. Send applications to your <u>Community Services Specialist</u>.

DNR Use Only					
Category	Number				

Section 1: Applicant Information								
Applicant / Organization Name		Check Recipient: Individual other than authorized individual to act						
Forest County Potawatomi Community		on behalf of the applicant. Select if the same as applicant.						
Individual Authorized to Act on Behalf of Ap	per Resolution	Check Recipient Name (Name to Appear on Check)						
James A. Crawford		James A. Crawford						
Title		Title						
Tribal Chairman		Tribal Chairman						
Address			Address					
PO Box 340			PO Box 340					
City	State	ZIP Code	City	State	ZIP Code			
Crandon	WI	54520	Crandon	WI	54520			
Telephone Number	Email Address							
(715) 478-7200	James.Crawford@fcp-nsn.gov							
Section 2: Project Information Required	for all	Projects						

Section 2: Project Information Required for all Projects										
Project Title					Curren	t Funded Miles	New Miles (if applicable)			
FCPC Stone Lake North ATV Connection Project						0	10x43x 1.2			
County	Township	Range	⊙E	Section	1/4 1/4	1/4	GPS Coordina Lat. 45.57			
Forest	36 N	13	ΟW	27	SW	NE	Long88.84	l88152		

#### **Project Description Summary**

The Forest County Potawatomi Community (FCPC or Tribe) proposes the development of the FCPC Stone Lake North ATV Trail as an approach to increasing recreational opportunity, spurring economic development, and improving multimodal options in an auto-dependent community. The proposed trail will run from Mish ko swen Drive on the Stone Lake reservation, past the FCP Community Center at 5471 thayék éthë dnêkmëgzêk myéw (The Place Where Everyone Plays Road), to the intersection at Bug Lake Road in Forest County, WI, resulting in approximately .43 miles of new trail.

The Stone Lake North ATV Trail will not only benefit ATV enthusiasts, it will also be accessible for snowmobile usage. ATVs will also be permitted winter use of the trail, but appropriate restrictions will be in place for all users during spring or other weather-related conditions to minimize trail damage. FCPC will maintain the trail and intends to request future maintenance funds from the State for this purpose.

 $\boxed{\times}$  I certify that all maintenance land use agreements are on file.

### \*\* Project cost updated to \$64,180.00

indication and design of the control										
<b>Estimated Cos</b>	st									
Maintenance	Acquisition	Insurance	Development	Bridge Rehab.	Trail Rehab.	Total Estimated Cost				
			\$62,650.00			\$62,650 <u>,0</u> 0				
Leave Blank – DNR Use Only										
						\$64,180.00				
<b>Applicant Cer</b>	Applicant Certification									
Printed Name of Authorized Official Official's Title										
James A. Cra	wford or Heath	er VanZile	Trib	Tribal Chairman or Tribal Vice Chairwoman						

As the applicant's authorized official, I certify that, to the best of my knowledge, the information in this application is true and correct.

Signature of Authorized Official

4-12-2023

#### **Motorized Recreation Grant Application**

Form 8700-159 (R 04/22) Page 5 of 5

Appendix B - F	Required for	Trail/Qua	lified Tro	oute Rel	nab, Re	route, c	or Dev	elopment	
☐ Trail Reha	b 🔲 Q	ualified Tro	ute	New T	rail	☐ Trail Reroute (Ma			tory or Discretionary)
County		Township F	<b>⊙</b> E			1/4	GPS C Lat.	Coordinates: 45.571427	1
Forest		36 N	13 OV	27	SW	NE		ı88.848815	
Funded Trail Name or Number (SNARS if applicable)  Has this trail ever received development or rehabilitation funds in the past?  Yes No Year: \$									\$
Trail is located on:  Private pro	perty	lic property	Lengt	n of Easer	nent or La	andowner	Use Ag	reement years	Expiration Date
Landowner Where	Trail is Located		•				Telepho	one Number	
FCPC Trust Land	<u> </u>							(715)	) 478-7200
What other recreati	onal trail uses a	re planned fo	or this trail?						
In addition to AT If there are other Re	ecreational uses	s planned, ho						-	
The cost will not									
How many miles wo			t is not fund	ed?	Will this re	esult in cl	osure of	_	∕oo ♠ No
		1.2	<u> </u>						es No
Is this a critical section to the overall trail system?  Yes No  No  Yes No  No  Yes No  No  Yes No  No  No  No  No  No  No  No  Yes No									
Does any section of this trail  contain a bridge?  Yes  No  Will this bridge require rehabilitation now or in the next few years?  Yes  No  What is the weight of your puller & dra grading equipment?							ment?		
-									lbs.
Yes • No Have you contacted your local <u>DNR Water Management Specialist (WMS)</u> regarding a permit?									
Yes • No Is a permit needed? (Please provide any written correspondence from WMS.)									
Yes No	Yes (•) No Will this project be located near or cross any intermittent or perennial waterway? Surface Water Data Viewer								
Yes • No Will this project be located near or cross any wetland?									
Yes No Will this project involve land disturbance – including clearing and grubbing – of 1 acre or more of land?  (Less than 4/10th mile for a typical trail) DNR Storm Water Contact List									

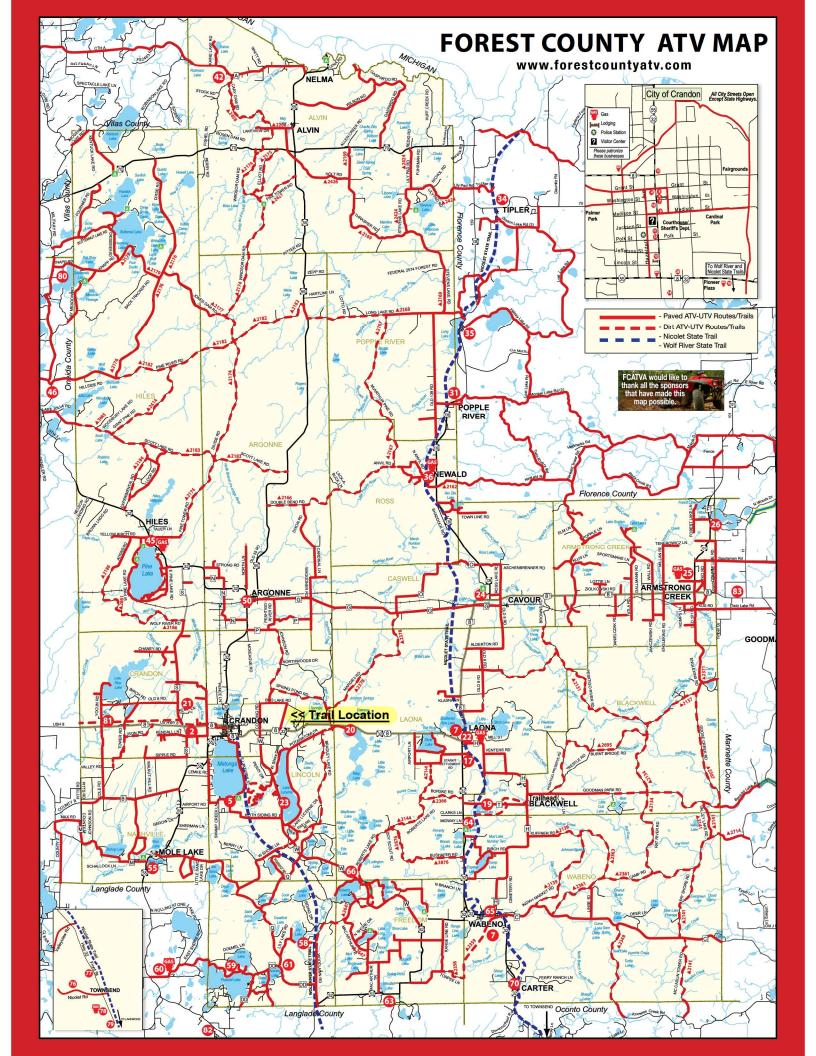
#### **Trail Project Detailed Description**

The FCPC Stone Lake North ATV Trail Project is part of a larger effort the Tribe is leading to establish multi-modal options in Forest County, WI. Doing so will improve safety, expand access to ATV recreationists, and promote economic development. While the existing "trail" that runs through the northern area of Stone Lake is marked as a route on the Forest County map, it is actually more of a clearing in the woods than a safe, passable trail. Large rocks, poor grading, deep ruts and water holes have formed along the entire route causing rough and slippery conditions which pose hazards to riders. In addition to the photos attached to this application, FCPC has produced a two-part video (ATV Trail Part 1 and ATV Trail Part 2) hat better illustrates the extent of just how poor and unsafe these conditions are. Developing a new trail is necessary to address the safety issues posed. With ATV accidents and the fatality rate on the rise since 2004, it is crucial to prevent injuries rather than react to them.

The project will also have a significant benefit on the local economy. The new trail will run in close proximity to the new FCP Community Center. This is not only an important feature for those utilizing the trail as a transportation route through the Stone Lake area, but for the whole county-wide trail system. The FCP Community Center is a 110,000 sq. ft. facility that features an aquatic center, turf field, sport courts, and other amenities. It has become a destination location for residents and visitors alike. Connecting the existing Forest County trails with the proposed Stone Lake North ATV Trail will draw ATV enthusiasts who are searching for additional amenities to complement their riding activities. With those enthusiasts come the tourism dollars that will positively impact the local economy as they also visit local businesses, gas stations, and restaurants. These businesses, in turn, support the trail system, creating a benefit for all.

Materials	Quantity		Cost		Total	
Pit run rock per yard		2100	\$	7.00	\$	14,700.00
Screened gravel per yard		1700	\$	8.00	\$	13,600.00
Rip rap per yard		200	\$	10.00	\$	2,000.00
15'"x24' culvert		1	\$	200.00	\$	200.00
Trucking by the hour		80	\$	200.00	\$	16,000.00
Skid steer		60	\$	53.40	\$	3,204.00
Roller		60	\$	45.08	\$	2,704.80
Dozer		80	\$	53.40	\$	4,272.00
Low Boy/ Semi hauling equipment		3	\$	500.00	\$	1,500.00
					\$	58,180.80
Work Hours						
Operator 1		80	\$	25.00	\$	2,000.00
Operator 2		80	\$	25.00	\$	2,000.00
Operator 3		80	\$	25.00	\$	2,000.00
					\$	6,000.00
Required Machinery	Time		Reason			
Bulldozer	2 weeks		Road buliding			
Roller	2 weeks		Road buliding			
Mini excavator	1 week		Culvert placement			
Plate compactor	1 week		<b>Culvert Instalation</b>			
Skid steer	1 week		Final Grading, touch	n up		
т	OTAL				\$	64,180.80

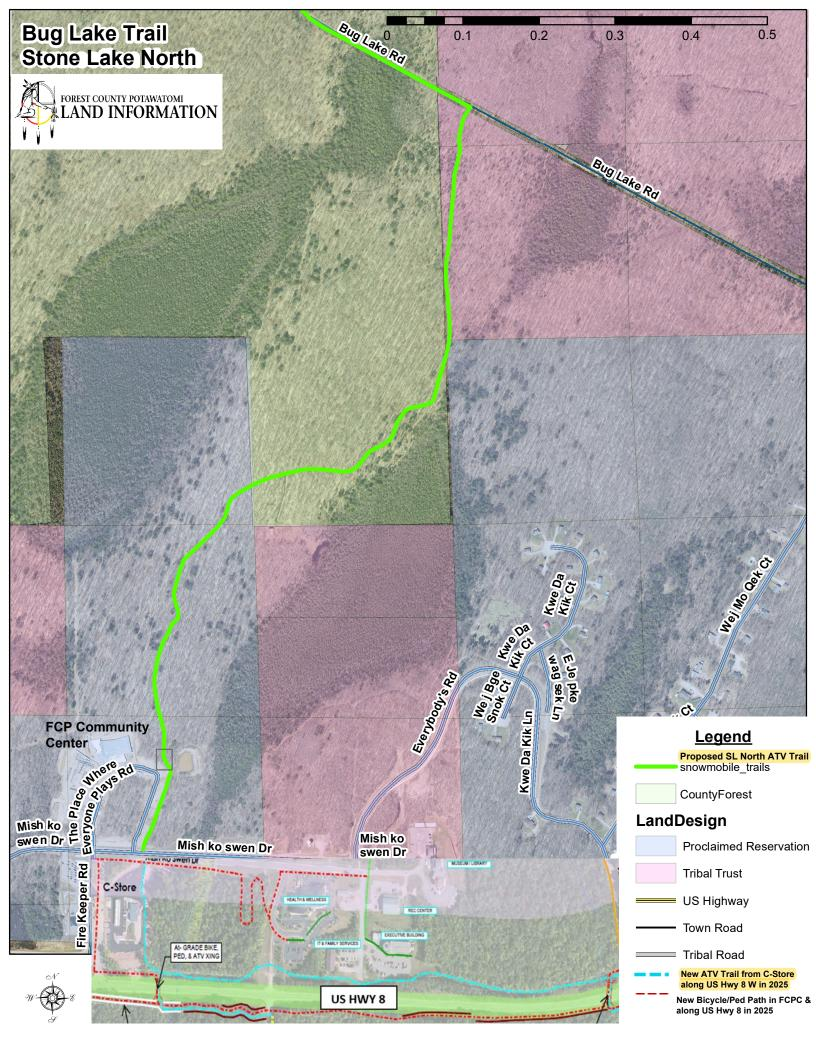
<sup>\*\*</sup> FCPC intends to use Force Account Labor and Equipment for this project.



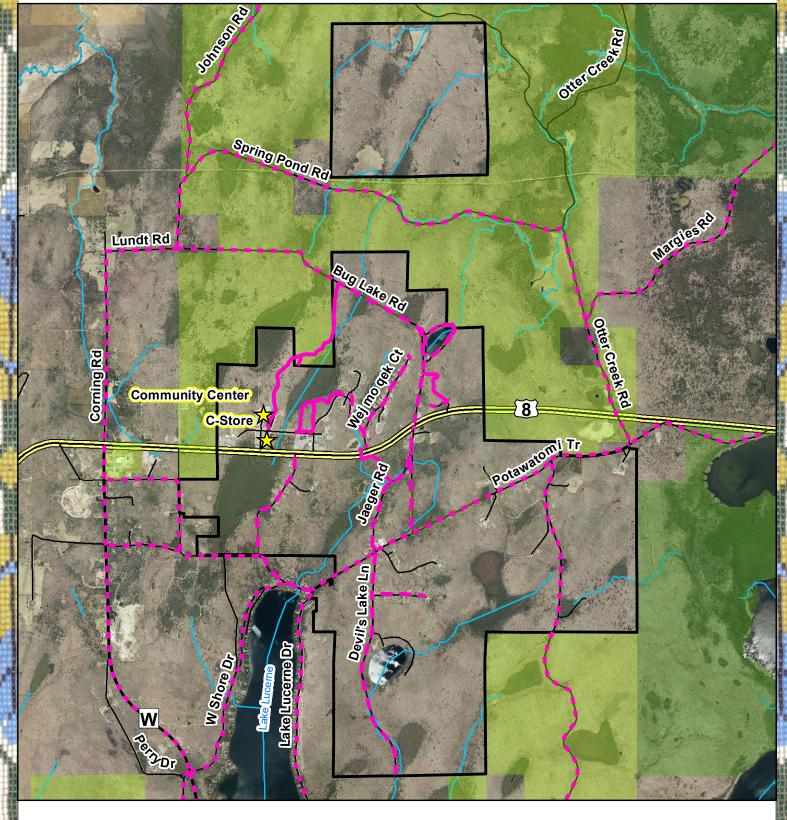
#### **FOREST COUNTY ATV MAP – EXCERPT**

As noted in the project description, a paved trail connecting US Hwy. 8 to Bug Lake Rd. in Forest County is indicated on the trail map; however, there is not a paved trail at this location.





## Forest County STONE LAKE- ATV ROUTES SCALE 1:40,000





and applications are provided as a resource. While every reasonable effort is made to ensure the accuracy and completeness of the data, Forest County Potawatomi Community makes no warranties, expressed or implied, concerning the accuracy, completeness or suitability of its data, and it should not be construed or used as field-verified information.

#### **Stone Lake North ATV Trail**

Photos are snippets taken from video footage captured in Fall 2022 by the FCPC Land & Natural Resources Department. The full videos can be viewed at the following links:

ATV Trail Part I <a href="https://www.youtube.com/watch?v=NNyzjKMWS\_c">https://www.youtube.com/watch?v=NNyzjKMWS\_c</a>

ATV Trail Part 2 https://www.youtube.com/watch?v=9Ynps8zL2D4





Standing water and erosion on the trail and at the edges may affect tree roots and cause trees to become unstable.





Large rocks and rough terrain can be damaging to machines as well as riders. Machines frequently must veer off the main trail to avoid ruts, water, and rocks. This further deteriorates the edges of the trail.



# Forest County Forestry and Recreation Department

200 E. Madison Street, Crandon WI 54520 Phone 715-478-3475 Fax 715-478-3815 Website https://forestcountywi.com

Travis Wollenberg
County Forest Administrator
travis@co.forest.wi.us

Jared Oemig Assistant County Forest Administrator

jared@co.forest.wi.us

Erin Lane
County Forestry Administrative Assistant
forestryadmin@co.forest.wi.us

March 6, 2023

Please consider this letter of support for funding the proposed route from the Potawatomi Convenience Store to Bug Lake Road.

The Forest County Forestry and Recreation Department is in full support of the Potawatomi's proposed trail route. We have been working with the Potawatomi Community in maintaining current trails that connect our properties and believe this would be a valuable route in connecting more of the combined trail systems.

Based on our Forest County Outdoor Recreation Plan, ATV/UTV sports ranks high as an outdoor enthusiast activity and we want tourists to come and enjoy the beautiful Northwoods. ATV and UTV trail use and the need for additional places for users to ride continues to increase. Regional development of routes and trails can connect communities to each other and provide a potential economic boost to Forest County. This trail will provide valuable access to the convenience store for gas and supplies.

Thank You,

Travis Wollenberg

County Forest Administrator

This hellen