#37	7 Forest	t Co I	New Ye	ar Ro	und Tra	il					
				Motorized Recreation Grant Application For: (choose all that apply) Form 8700-159 (R 04/22) ⊠ ATV/UTV Trail Aid Page 1 of 5 ☐ Snowmobile Trail Aid							
Notice: Completion of this form is req financial assistance. Personally identi Natural Resources (DNR) may provide	fiable inform	mation	found on	this form	is not inter	nded to be	e used for any othe	r purpose	. The [	Department of	
<b>Instructions:</b> Applications may combine more than one source of be submitted for consideration of traditional ATV, UTV, Snowmobile Stewardship funding. Submit one copy of all forms and attachments necessary attachments. Send applications to your <u>Community Serv</u>						rized e 2 for	Category	DNR Us	e Only	Number	
Section 1: Applicant Information	n				and the second					の言語に語るない。	
Applicant / Organization Name					Check Recipient: Individual other than authorized individual to act						
Forest County Forestry and Rec					on behalf of the applicant. Select if the same as applicant.						
Individual Authorized to Act on Beh	half of App	licant	per Reso	lution	Check Recipient Name (Name to Appear on Check)						
Travis Wollenberg					Forest County Forestry and Recreation Department						
Title					Title						
Forest Administrator											
Address					Address						
200 E Madison St					200 E Madison St.						
City		State	ZIP Cod	е	City State ZIP Co					ZIP Code	
Crandon		WI	545	20	Crandon WI 5452					54520	
Telephone Number	1	Email Address									
(715) 478-3475 travis@co.forest.wi.u					IS						
Section 2: Project Information I	Required	for al	Project	S	part of the state						
Project Title						Current Funded Miles New Miles (if applicable				applicable)	
8 Mile Loop Trail Expansion and Additions						62.1	5				
County	Township		ΘE	Sectior	n 1/4 1/4 GPS Coordinates: Lat.						
Forest	35 N	[ 13	S OW	9	Description Long.						
Project Description Summary Forest County is looking for Su	mmer an	d Wir	ter/ yea	r round	ATV/U	TV func	ling and trail m	aintenar	nce for	5.0 new miles	

Forest County is looking for Summer and Winter/ year round ATV/ UTV funding and trail maintenance for 5.0 new miles of trails within the "8 mile loop" area". The trail is on Forest County and Potawatomi Tribal Forest Land. This trail would be open for spring, summer, fall and winter. There is a new 5 year-land use contract between ATV Association and Forest County Potawatomi Tribe for use on the trail. This trail would connect the Wolf River State Trail to other trails that would help connect the western part of the county to the east.

5 Summer ATV/UTV Miles of new trail: \$800 x 5 miles= \$4000	$4.2 \ge 800 = 3,360$
5 Winter ATV/UTV only new miles: \$300x5miles= \$1500	3.5 x \$300 = \$1,050
Mileage measured at 4.2 new miles with 0.7mi shared with snow	$0.7 \ge 200 = 140$

## Mileage measured at 4.2 new miles, with 0.7mi shared with snow.

|X| I certify that all maintenance land use agreements are on file.

Estimated Cost								
Maintenance	Acquisition	Insurance	Development	Bridge	Rehab.	Trail Rehab.	Total Estimated Cost	
\$5,500.00							\$5,500.00	
		Lea	ve Blank – D	NR Use Only	1			
\$4,550.00							\$4,550.00	
Applicant Certifi	cation							
Printed Name of Authorized Official			Official's Title					
Travis Wollenbe	erg			Forest Adm	inistrator			

As the applicant's authorized official, I certify that, to the best of my knowledge, the information in this application is true and correct.

Signature of Authorized Official

4/12/23 Date Prepared

Forest County Forestry and Recreation Department

## **Motorized Recreation Grant Application**

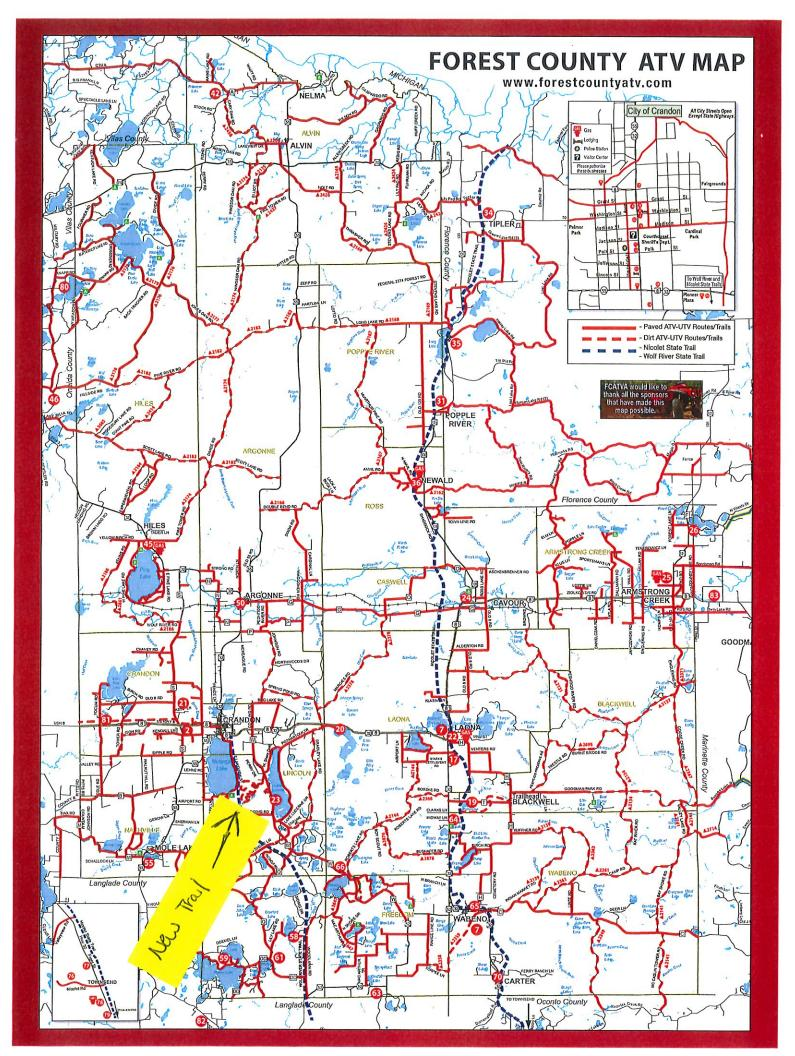
Form 8700-159 (R 04/22) Page 5 of 5

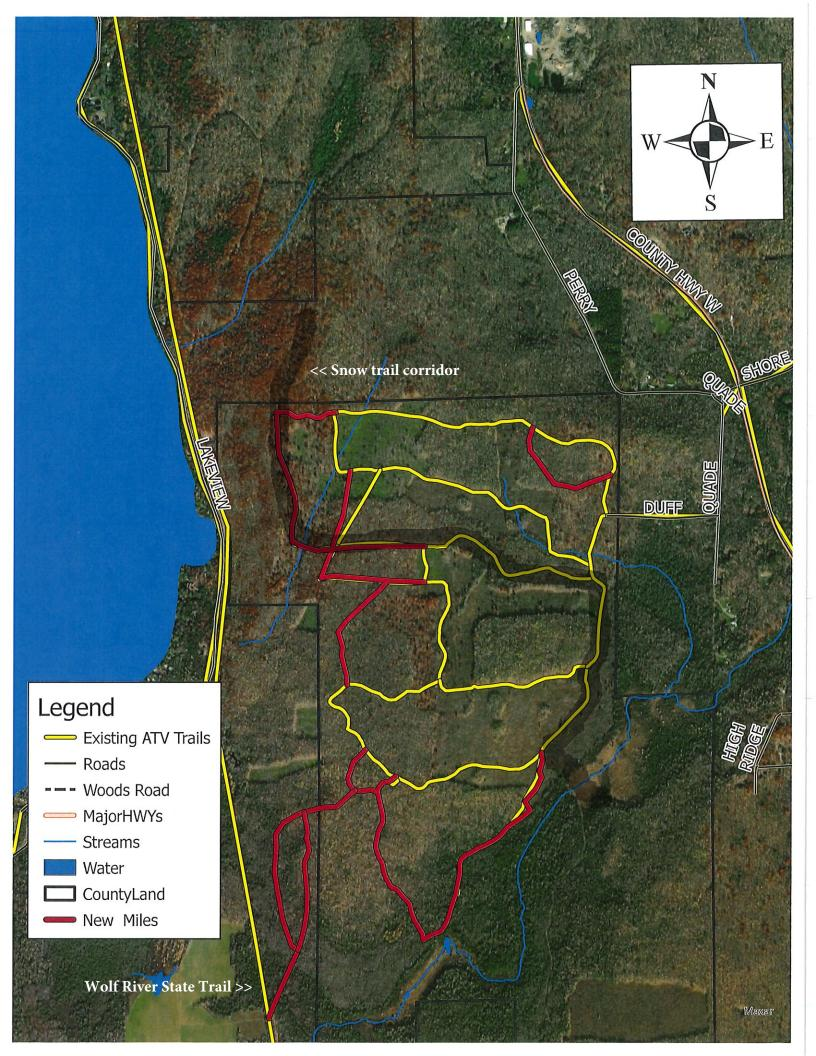
Appendix B –	Required fo	r Trail/Quali	ied Tro	ute Rel	nab, Re	eroute,	or Develo	oment	C. C. B. C.
🗌 Trail Reh					Trail Trail Reroute (Mandatory or Discretionary)				
County		Township Rar	ΘE	Section	1/4 1/4	1/4	GPS Coord Lat.	inates:	
Forest			3 OW	9			Long.		
Funded Trail Name or Number (SNARS if applicable)         Has this trail ever received development or rehabilitation funds in the									
8 Mile loop				pas	N	() Ye	0	Year:	<u> </u>
Trail is located on			Length	of Easer	nent or L	andowne	r Use Agreer	nent	Expiration Date
O Private pro		lic property						years	
Landowner Where	e Trail is Located	l					Telephone N	lumber	
Forest County								(715)	478-3475
What other recrea	tional trail uses a	are planned for	this trail?						
None									
If there are other I	Recreational use	s planned, how	much of th	ne trail de	evelopme	ent/rehab.	cost will be	paid for b	by other users?
0									
How many miles w		· · · · · · · · · · · · · · · · · · ·	s not funde	ed? ۱	Vill this re	esult in cl	osure of a tra		
X 4.2 O Yes (•) No									
Is this a critical se	ction to the over				onable a	Iternative	?		
		Yes O N	o None	;					
¥									
Does any section contain a bridge?	of this trail	and in the s	bridge req next few y		bilitation			is the we	eight of your puller & drag/ ment?
	00				0	Ŭ			lbs.
○ Yes									
○ Yes ● No Is a permit needed? (Please provide any written correspondence from WMS.)									
○ Yes ● No	Will this project be located near or cross any intermittent or perennial waterway? Surface Water Data Viewer								
🔿 Yes 💿 No	No Will this project be located near or cross any wetland?								
🔿 Yes 💿 No	es  No Will this project involve land disturbance – including clearing and grubbing – of 1 acre or more of land? (Less than 4/10th mile for a typical trail) <u>DNR Storm Water Contact List</u>								
Tuall Dualant Data									

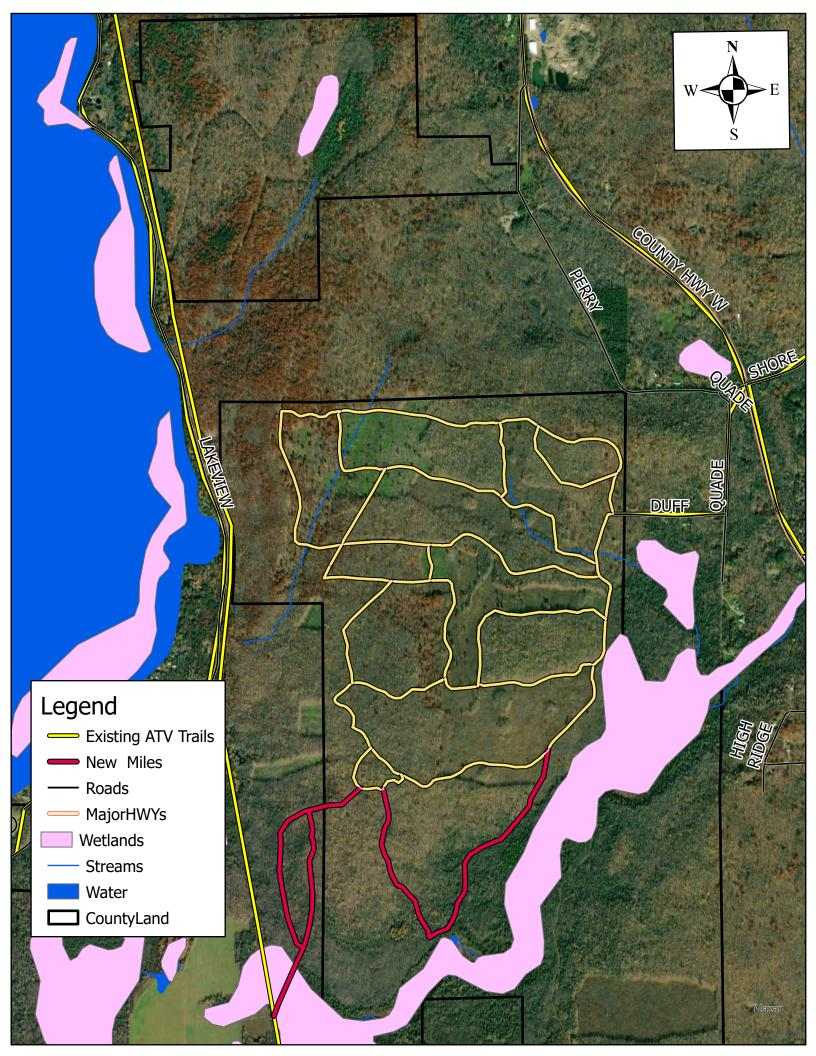
## Trail Project Detailed Description

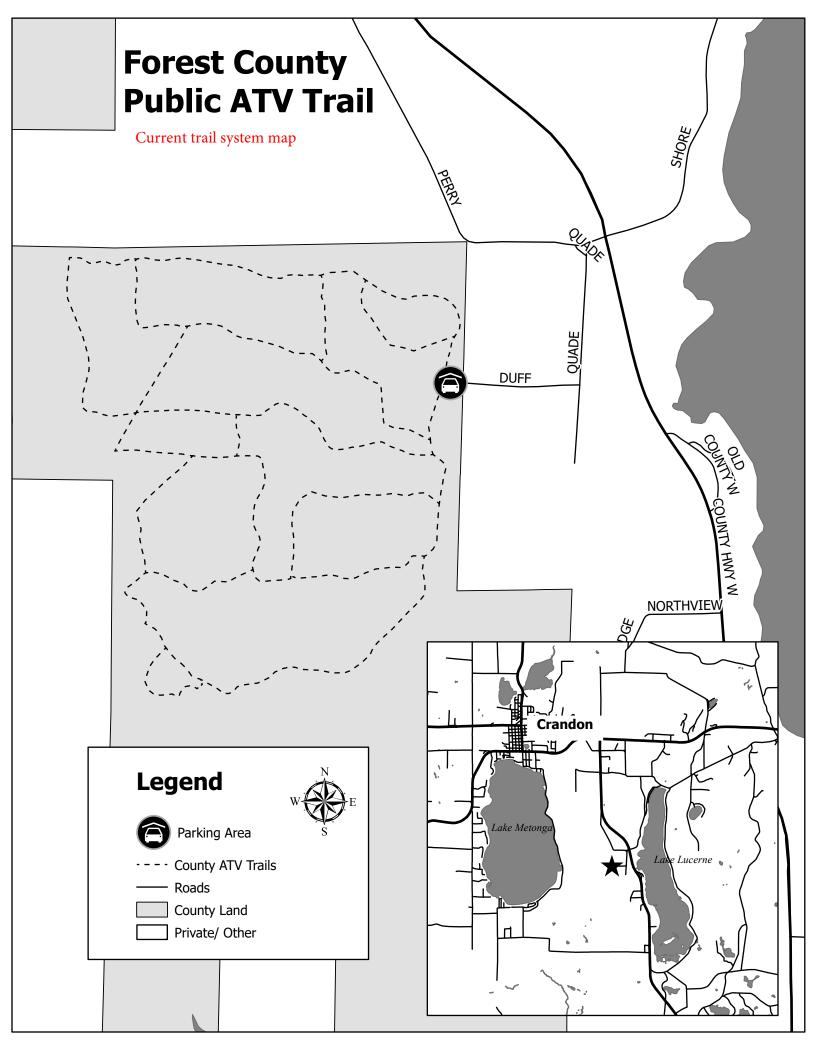
The 5 new miles that Forest County is requesting would connect Wolf River State Trail to the Forest County 8 mile Loop which already has 8 miles of funded atv/utv trails. These are trails that are already developed. 1 mile of the trail would cross Forest County Potawatomi and connect to 8 mile loop on Forest County public land. The other 4 miles are additional miles located in the 8 mile loop to enhance the experience of atv/utv riding experience and spread out the wear. This is a critical section as it will help connect western portion of Forest County to the eastern portion of Forest County. It will create easier travel for riders and limit the amount of riders of County Highways. Forest county ATV Association has a land use agreement with Forest County Potawatomi for 5 years and use to be only ATV/UTV on there segment. This would be a year round use trail.

Final mileage measured at 4.2 new miles

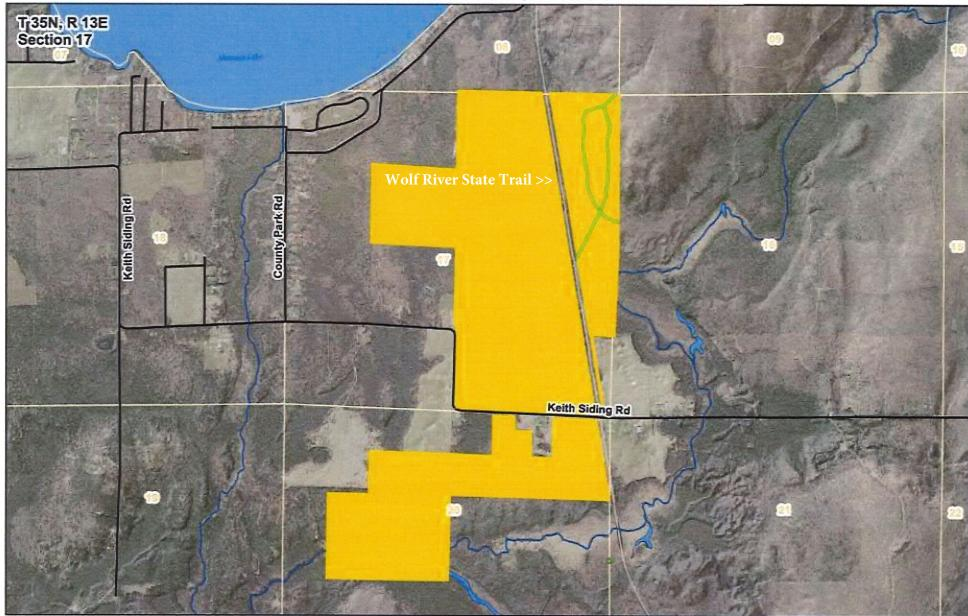








## EXHIBIT C Forest County ATV Association trails intersecting with FCPC Lands







W E County Highway N County Highway S Tribal Road

applications are provided as a resource. While every reservative after is made to ensure the accuracy and completeness of the data. Forest County Potawatersi Community makes no warranties, expressed or impled, concoming the accuracy, completeness sublishing in the data, and it should not be communed or wast at faid-writing information.

August 2022