#### #26 Barron Cattail State Trail Rehab

State of Wisconsin Department of Natural Resources dnr.wi.gov

Due Date: April 15

### **Motorized Recreation Grant Application**

Long.

For: (choose all that apply)

Form 8700-159 (R 04/22)

Page 1 of 5

$\times$	ATV/UTV Trail Aid
	Snowmobile Trail Aid

**Notice:** Completion of this form is required under Wisconsin Statutes 23.09(26) and 23.33. Failure to complete this form will result in denial of financial assistance. Personally identifiable information found on this form is not intended to be used for any other purpose. The Department of Natural Resources (DNR) may provide this information to requesters as required by Wisconsin's Public Records law {ss. 19.31 – 19.39, Wis. Stats.}.

Natural Resources (DNR) may provide	this inform	nation to reques	sters as re	quired by V	Visconsin'	's Public Records la	aw {ss. 1	9.31 – 1	19.39, Wis. Stats.}.
Instructions: Applications may co							ONR Us	e Only	
be submitted for consideration of tr Stewardship funding. Submit one c necessary attachments. Send appl	opy of all t	forms and atta	achments	. See Page	e 2 for	Category			Number
Section 1: Applicant Information	n								
Applicant / Organization Name						ndividual other tha	ın autho	rized in	dividual to act
Jeff Wolfe / Barron County				on behalf	of the app	olicant. 🔲 Se	elect if th	ne sam	e as applicant.
Individual Authorized to Act on Beh	alf of Appl	licant per Res	olution	Check Re	cipient l	Name (Name to A	oppear o	n Ched	ck)
Jeff Wolfe				Jodi Buse	ch				
Title				Title					
Deputy Sheriff				Finance I	Director				
Address				Address					
1420 Highway 25 N.				335 E. M	onroe A	venue			
City	5	State ZIP Co	de	City				State	ZIP Code
Barron		WI 54	812	Barron				WI	54812
Telephone Number	E	Email Address	3						
(715) 637-6710	j	eff.wolfe@d	o.barror	ı.wi.us					
Section 2: Project Information I	Required	for all Projec	ts						
Project Title					Current	Funded Miles	New M	iles (if	applicable)
Cattail State Trail Rehab Phase	1				91.90		N/A		
County	Township	Range	Section	1 1/4 1/4	1/4	GPS Coordinate	s:		

**Project Description Summary** 

Barron

Barron County, along with the recommendation and support of the Wisconsin Department of Natural resources are proposing to began a rehabilitation of the Cattail State trail within the geographical boundaries of Barron County. The Cattail State Trail is a year round motorized ATV/UTV Trail, and is also a snowmobile trail in the winter months when conditions permit. Rehabilitation will include boom mowing to control brush encroachment, overhead limb cutting and clearing to allow for quad axle dump trucks to spread gravel, and a 6" gravel lift to the trail surface from Willow Street in the Village of Turtle Lake to 3rd Street in Almena Township (Approximately 2.4 miles). This will allow the Dusty Trail Finders ATV Club to shape and grade the trail on a regular basis, maintain a crown in the trail surface to avoid pooling of rainfall and trail erosion. The Barron County Highway Department will complete the work, and we have divided the work into 3 phases, this being the first phase.

29

X I certify that all maintenance land use agreements are on file.

Maintenance	Acquisition	Insurance	Development	Bridge Rehab.	Trail Rehab.	Total Estimated Cost			
					\$106,075.00	\$106,075.00			
			Leave Blank - DNF	R Use Only					
Applicant Cer	tification			A STATE OF S					
	f Authorized Offici	al	Of	ficial's Title					
Jeff Wolfe			D	Deputy Sheriff					

As the applicant's authorized official, I certify that, to the best of my knowledge, the information in this application is true and correct.

Signature of Authorized Official O4/04/2 Date Prepared

Form 8700-159 (R 04/22)

Page 2 of 5

Checklist for N	Maintenance	and Projects
Snowmobile	ATV/UTV	
	$\times$	
		Project is on public land and I will be applying for RTP funds for this project. \$
		Land Acquisition – consult your Regional Grant Specialist for required procedures
Maintenance		
		Current trail map identifying funded/unfunded miles.
		Troutes – identify gas tax or no gas tax
Bridge Rehab/	Replace/New	r, Re-Route w/bridge - Must complete Appendix A
		Quality photos showing need for rehabilitation (no snow photos)
		County wide trail map showing bridge location on the funded trail
		Aerial, wetland, topo, and plat maps showing bridge location with trails overlaid
		Detailed construction plans (show length, width, rail height and approaches)
		Reroute - trail map showing old trail and proposed new trail with bridge location
		Identify season - Summer, Winter, Year-Round (Winter include rules)
Trail Rehab/Qu	alified Trout	e - Must complete Appendix B
	X	Quality photos showing need for rehabilitation
	$\overline{\mathbb{X}}$	County wide trail map showing the segment proposed for rehabilitation on the funded trail
	$\overline{\mathbb{X}}$	Aerial, wetland, topo, and plat maps with the trails overlaid
	$\boxtimes$	
	$\overline{\mathbb{X}}$	Depth and location of gravel to be used
	$\overline{\mathbb{X}}$	Identify season - Summer, Winter, Year-Round (Winter include rules)
New Miles - N		Appendix B if development funds are requested
		Current county trail map identifying all requested segments.
H		Aerial and topo site maps for each segment requested. Include Town-Range-Section.
H	一一	grand and the second
౼		Construction plans for bridges or other structures. Include Appendix A
H		provide the second state of the second state o
		Troutes – identify gas tax or no gas tax
	<del> </del>	Identify season - Summer, Winter, Year-Round (Winter include rules)
Intensive Use A	\rea	ruentily escasor. Carrinor, Fran Franka (Frince molado falco)
		County, plat, wetland, topo maps showing project boundaries, trails, and elements
		Site plans showing any existing facilities along with proposed new construction including trails,
		riding courses, bridges, culverts, shelters, parking lots and toilets
		Preliminary construction plans for new trails, major grading, buildings, bridges, etc.
New Support		
		Campgrounds, shelter, etc. Please provide detailed information.

Form 8700-159 (R 04/22)

Page 3 of 5

Appendix A -	Required for	Bridge	Rehab	/Repl	ace, N	ew, or l	Reroute	e with New B	ridge	
☐ Bridge R	ehab/Replace	☐ Ne	w Bridg	je	R	eroute w	ith new	bridge		
County		Township N	Range	OE OW	Section	1/4 1/4	1/4	GPS Coordinate Lat. Long.	es:	
Water Body Name	9				Brio	lge Name	9		County Inve	ntory Number
Funded Trail Nam	e or Number (SN	NARS if app	olicable)			this brid ne past?	ge site ev	_	elopment or rehab 'ear: \$	ilitation funds
Bridge is located of	on: O Private	property			Old	Bridge/C	ulvert Siz	ze		
		property			Nev	v Bridge/	Culvert S	ize		
Landowner Where	e Bridge is Locate	ed			Tele	ephone N	lumber	Length of 1	Frail Use Agreeme	ent (5 year minimum)
Current maximum	load		lbs.	Age of	Bridge	Bridg	e Materia	al		
Proposed maximu	ım load		lbs.							
Sponsoring Club I	Name				Club C	Contact			Telephone Numb	er
Do you have your	trail bridges pos	_		load? ) No			ximum loa nis bridge		ridges on the syst	em if
What is the weigh	t of your puller &	drag/gradii	ng equip	ment?						
What other recrea	tional trail uses a	are planned	for this	bridge?	>					
If there are other I	Recreational use	s planned,	how mu	ch of th	e bridge	cost will	be paid f	or by non-snown	nobile or non-ATV	users?
○ Yes ○ No	Have you conta	cted your lo	cal DN	R Water	Manag	ement Sp	pecialist (	WMS) regarding	a permit?	
○ Yes ○ No	Is a permit need	led? (Pleas	se provi	de any	written c	orrespon	dence fro	om WMS.)		
	Have you conta	cted your C	ounty Z	oning D	ept. reg	arding a	floodplair	n determination?		
○ Yes ○ No	Will an H & H (I	nydrologic a	and hyd	raulic) s	tudy be	required'	?			
Bridge Project De	etailed Descript	ion								

Form 8700-159 (R 04/22)

Page 4 of 5

		Bridge Struc	ture	
		Quote 1		Quote 2
		◯ Steel ◯ Woode	en (	◯ Steel ◯ Wooden
Bridge Dimensions:				
Bridge Manufacture	r:			
Design Weight Load	i	Ib	s.	lbs.
Cost of Structure:	1. Engineering	\$		\$
	2. Structure	\$		\$
	Subtotal			\$
		Quote 1		Quote 2
	0	Contractor or O Spo	onsor O	Contractor or O Sponsor
nstallation Costs:		Estimate		Estimate
<ol> <li>Engineering</li> </ol>		\$		\$
<ol><li>Site Preparat</li></ol>	ion	\$		\$
3. Abutments		\$		\$
4. Pilings/Piers		\$		\$
5. Approaches		\$		\$
6. Riprap		\$		\$
7. Labor		\$		\$
8. Equipment R	ental	\$		\$
9. Culverts		\$		\$
10. H & H Study		\$		\$
11. Wetland Delir	neation	\$		\$
12. Other		\$		\$
	Subtota	I \$		\$
		t \$		\$
or the applic			_ lowest of the two	
Entire Deck and I	Railing Projects	() Co	ontractor	○ Club
Bridge Dimensions:			Ŭ i	
Design Weight Load	l	lb	 S.	
		\$	<del></del> -	
1. Materials				
2. Labor		\$	<del></del>	

Form 8700-159 (R 04/22)

Page 5 of 5

Appendix B –	Required for	Trail/Qualifie	d Troute	Reh	ab, Re	route, d	or Devel	opment	
	ab 🗌 C	tualified Troute	□ N	ew Tr	ail	☐ Tra	ail Reroute	e (Mandat	tory or Discretionary)
County		Township Range	OE	ection	1/4 1/4	1/4	GPS Coo Lat.	rdinates:	
Barron		34 N 14	⊙W	29			Long.		
Funded Trail Nam	e or Number (SN	IARS if applicable	<u>e)</u>	Has past	_	ever rece	_	lopment or Year:	rehabilitation funds in the
Trail is located on	:		Length of I	Easem	ent or La	andowne	r Use Agre	ement	Expiration Date
O Private pro	operty    Pub	lic property				99		years	01/01/2122
Landowner Where	e Trail is Located		•		0		Telephone	Number	•
State of Wiscons									
What other recrea	tional trail uses a	are planned for thi	s trail?			4			
ATV/UTV/Snov									
If there are other I	Recreational uses	s planned, how m	uch of the t	rail de	velopme	nt/rehab.	. cost will b	e paid for b	by other users?
N/A									
How many miles v	vould be affected	I if this project is r	ot funded?	· V	Vill this re	esult in cl	osure of a		O
	7							O Y	es   No
Is this a critical se	ction to the overa	•		a reaso	onable al	ternative	?		
		Yes     No	No						
Does any section contain a bridge?	of this trail  Yes   O	:	idge require ext few yea		bilitation			at is the we	eight of your puller & drag/ ment?
									lbs.
○ Yes ● No	Have you conta	cted your local <u>DI</u>	NR Water N	/lanage	ement Sp	pecialist (	(WMS) reg	arding a pe	ermit?
Yes No	Is a permit need	ded? (Please pro	vide any wr	itten c	orrespon	idence fro	om WMS.)		
○ Yes ● No	Will this project	be located near o	r cross any	intern	nittent or	perennia	al waterway	? Surface	Water Data Viewer
◯ Yes ⊙ No	Will this project	be located near o	r cross any	wetla	nd?				
○ Yes ● No		involve land distu th mile for a typica						1 acre or r	more of land?

#### **Trail Project Detailed Description**

Barron County, along with the recommendation and support of the Wisconsin Department of Natural resources are proposing to began a rehabilitation of the Cattail State trail within the geographical boundaries of Barron County. Rehabilitation will include boom mowing to control brush encroachment, overhead limb cutting and clearing to allow for quad axle dump trucks to spread gravel, and a 6" gravel lift to the trail surface from Willow Street in the Village of Turtle Lake to 3rd Street in Almena Township (Approximately 2.4 miles). This will allow the Dusty Trail Finders ATV Club to shape and grade the trail on a regular basis, maintain a crown in the trail surface to avoid pooling of rainfall and trail erosion. The Barron County Highway Department will complete the work, and we have divided the work into 3 phases, this being the first phase. The Barron County Highway Department will provide 6,200 Tons of gravel to place a 6 inch layer on the trail surface, will then shape, water, and compact the gravel after placing.

State of Wisconsin Department of Natural Resources PO Box 7921, Madison WI 53707-7921 dnr.wi.gov

### **Recreation Grant Project Cost Estimate Worksheet**

Form 8700-014 (R 02/23)

Page 1 of 2

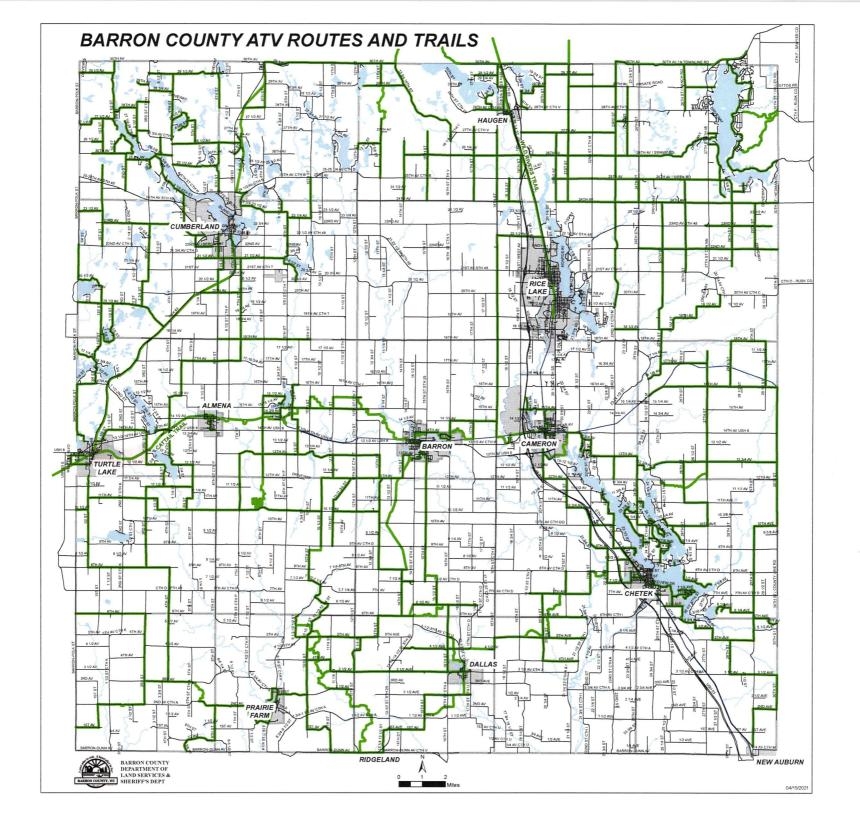
For use with Recreation Grant Application Forms

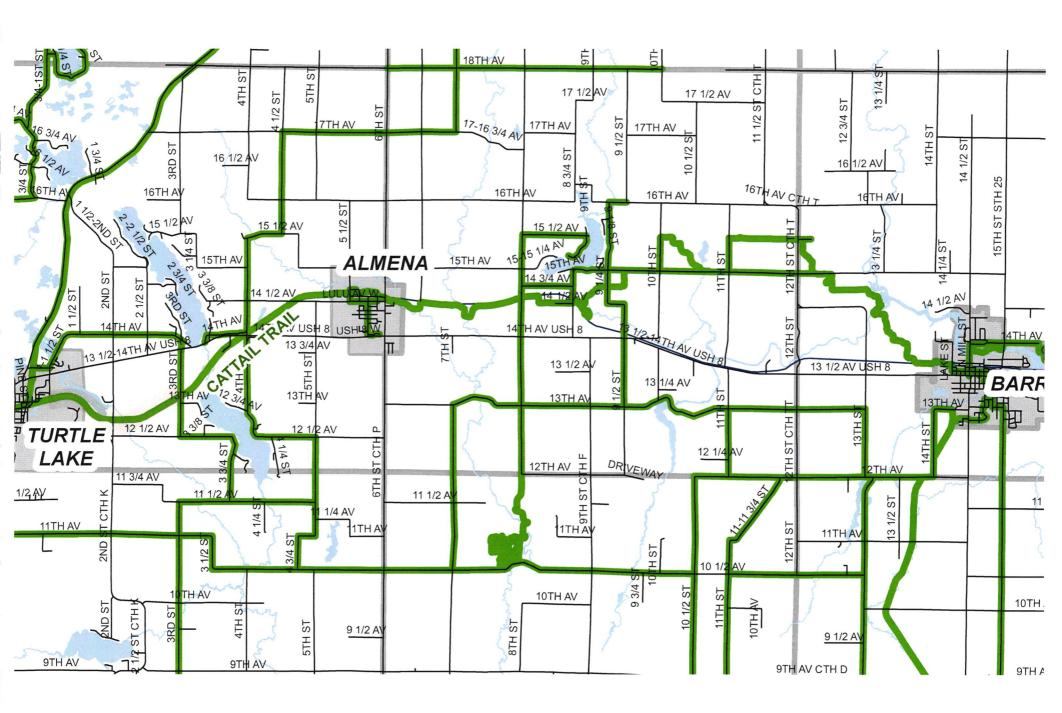
Project Name:		Prepared By:	Date
Cattail State Trail Reh	ab Phase 1	Jeff Wolfe	04/04/2023
County	Project Applicant:	Landowner Name	Public
Barron	Jeff Wolfe / Barron County	State of Wisconsin	O Private

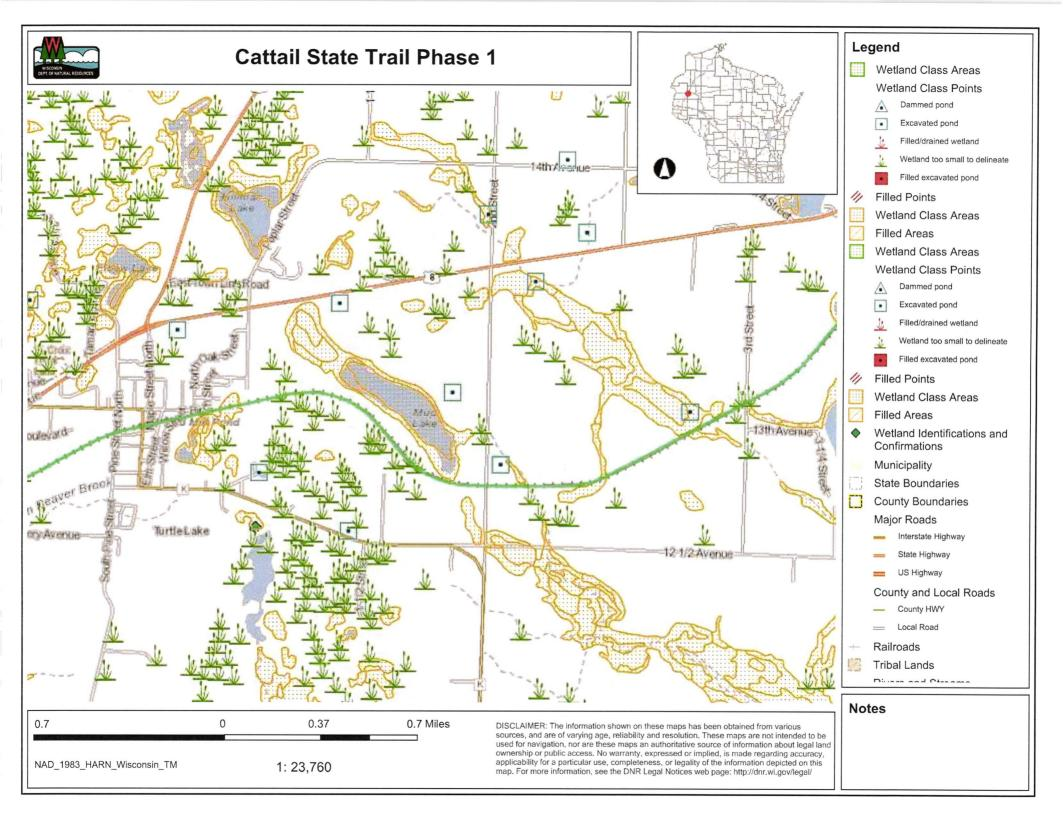
	DEVELOPMENT PROJECT ITEMS  List by individual item or break down by Use Areas  (See Item List On Back Of This Form)	Quantity	Unit of Measure	Component Costs	Estimated Total Item Cost
2	gravel, 6,200 Ton	6,200	Ton	\$4.55	28,210.00
2	County Highway Department Labor	1	Total	\$32,736.00	32,736.00
2	Highway Department Equipment	1	Total	\$45,129.00	45,129.00

#### NOTE:

- For development projects, contingency and indirect costs are not eligible expenses.
- For acquisition projects, complete the Acquisition Project Cost Estimate Section of this form.







# W-SCONEN DEFT. OF NATURAL RESOURCES

### **Cattail State Trail Phase 1 Aerial**



Legend

Municipality

State Boundaries

County Boundaries

Major Roads

Interstate Highway

State Highway

US Highway

County and Local Roads

County HWY

\_\_\_ Local Road

Railroads

Tribal Lands

Rivers and Streams

Intermittent Streams

Lakes and Open water

0.7 0 0.37 0.7 Miles

NAD\_1983\_HARN\_Wisconsin\_TM

1: 23,760

DISCLAIMER: The information shown on these maps has been obtained from various sources, and are of varying age, reliability and resolution. These maps are not intended to be used for navigation, nor are these maps an authoritative source of information about legal land ownership or public access. No warranty, expressed or implied, is made regarding accuracy, applicability for a particular use, completeness, or legality of the information depicted on this map. For more information, see the DNR Legal Notices web page: http://dnr.wi.gov/legal/

**Notes** 

**State of Wisconsin DEPARTMENT OF NATURAL RESOURCES** 101 S. Webster Street Box 7921 Madison WI 53707-7921

Tony Evers, Governor Adam N. Payne, Secretary Telephone 608-266-2621 Toll Free 1-888-936-7463

WISCONSIN **DEPT. OF NATURAL RESOURCES** TTY Access via relay - 711

April 10, 2023

Deputy Jeff Wolfe Barron County Sheriff's Office 1420 Highway 25 N Barron WI 54812

> Cattail Trail Grant Application Subject:

Dear Deputy Wolfe:

I am writing on behalf of the Cattail State Trail and Wisconsin Department of Natural Resources in support of Barron County's grant application for funding to do trail surface work to a 2 mile section of the State Trail. This surface work will improve drainage on the trail and provide a safer experience and enhanced recreation opportunity for trail users.

Barron County is an important partner to the Cattail State Trail and we look forward to working with you to ensure this project is successful.

Sincerely,

Sarah Bolser

Sarah Bolser NW District Recreation Liaison Wisconsin Department of Natural Resources 608-228-5172



