#20 Oneida Co Little Rice Rehab (Kelly to McCord)

State of Wisconsin
Department of Natural Resources
dnr.wi.gov

Due Date: April 15

Motorized Recreation Grant Application

For: (choose all that apply)

Form 8700-159 (R 02/2024)

Page 1 of 5

\times	ATV/UTV Tra	ail Aid	t
	Snowmobile	Trail	Aid

Notice: Completion of this form is required under Wisconsin Statutes 23.09(26) and 23.33. Failure to complete this form will result in denial of financial assistance. Personally identifiable information found on this form is not intended to be used for any other purpose. The Department of Natural Resources (DNR) may provide this information to requesters as required by Wisconsin's Public Records law {ss. 19.31 – 19.39, Wis. Stats.}.

tatalal (toodalood (Bitity ma) provide and men						<u> </u>	
Instructions: Applications may combine me	funds. They may	DNR Use Only					
be submitted for consideration of traditional Stewardship funding. Submit one copy of all necessary attachments. Send applications to	s. See Page 2 for	Category		Number			
Section 1: Applicant Information		N WALLSON		The state of the			
Applicant / Organization Name			Check Recipient: Individual other than authorized individual to act				
Jake Truitt / Oneida County Forestry Dept			on behalf of the applicant.				
Individual Authorized to Act on Behalf of Applicant per Resolution			Check Recipient Name (Name to Appear on Check)				
Jake Truitt			Oneida County Forestry Department				
Title		Title					
County Forester							
Address			Address				
PO Box 400			PO Box 400				
City	State	ZIP Code	City		State	ZIP Code	
Rhinelander	WI	54501	Rhinelander		WI	54501	
Telephone Number	Email	Address		d			
(715) 369-6281	jtruitt	@oneidacount	ywi.gov				
Section 2: Project Information Required	for al	l Projects		15年1月2日 美国		MINISTER ST	
Project Title			Curron	at Funded Miles	New Miles (if	annlicable)	

County

Oneida

Current Funded Miles | New Miles (If applicable) |

Section | 1/4 1/4 | GPS Coordinates:
Lat.
Long.

Project Description Summary

See attached narrative for information.

I certify that all maintenance land use agreements are on file.

Maintenance	Acquisition	Insurance	Development	Bridge Rehab.	Trail Rehab.	Total Estimated Cos
					\$173,875.00	\$173,875.0
			Leave Blank - DNF	R Use Only		
Applicant Com	tification					
Applicant Cer Printed Name of	of Authorized Offic	ial	O	fficial's Title		
Jake Truitt			C	ounty Forester		

As the applicant's authorized official, I certify that, to the best of my knowledge, the information in this application is true and correct.

Signature of Authorized Official

Date Prepared

Motorized Recreation Grant Application

Form 8700-159 (R 02/2024)

Page 5 of 5

Appendix B – Required for Trail/Qualified	l Troute Rehab, Reroute, or Development					
	☐ New Trail ☐ Trail Reroute (Mandatory or Discretionary)					
County Township Range	OE Section 1/4 1/4 1/4 GPS Coordinates: Lat.					
Oneida N	OW Long.					
Funded Trail Name or Number (SNARS if applicable)	past?					
Trail is located on:	Length of Easement or Landowner Use Agreement Expiration Date					
Private property Public property	N/A years					
Landowner Where Trail is Located	Telephone Number					
Oneida County	(715) 369-6140					
What other recreational trail uses are planned for this	trail?					
Current ATV/Snowmobile Trail If there are other Recreational uses planned, how much	ich of the trail development/rehab. cost will be paid for by other users?					
None						
How many miles would be affected if this project is no						
5	● Yes ○ No					
Is this a critical section to the overall trail system?	Is there a reasonable alternative?					
	Only alternative is via currently open Town roads.					
	dge require rehabilitation now with few years? Yes No What is the weight of your puller & drag/grading equipment?					
26	lbs.					
Yes No Have you contacted your local DN	IR Water Management Specialist (WMS) regarding a permit?					
● Yes ○ No Is a permit needed? (Please provi	ride any written correspondence from WMS.)					
Yes O No Will this project be located near or cross any intermittent or perennial waterway? Surface Water Data Viewer						
Yes No Will this project be located near or	Yes No Will this project be located near or cross any wetland?					
Yes						

Trail Project Detailed Description

See narrative for details. Project will require a DNR stormwater permit due to length of trail be rehabilitated. No wetland fill or culvert permits will be needed for this project as we are rehabilitating an existing ATV/Snowmobile trail.

State of Wisconsin Department of Natural Resources PO Box 7921, Madison WI 53707-7921 dnr.wi.gov

Recreation Grant Project Cost Estimate Worksheet

Form 8700-014 (R 02/23)

Page 1 of 2

For use with Recreation Grant Application Forms

Project Name:		Prepared By:	Date
Kelly to McCo	ord Rehab	Jake Truitt	02/14/2024
County	Project Applicant:	Landowner Name	Public
Oneida	Oneida County Forestry Dept	Oneida County	O Private

,	DEVELOPMENT PROJECT ITEMS List by individual item or break down by Use Areas (See Item List On Back Of This Form)	Quantity	Unit of Measure	Component Costs	Estimated Total Item Cost
;	Gravel	500	yds	\$25.00	12,500.00
;	Pit-run fill	7,400	yds	\$20.00	148,000.00
;	2"-4" Rock	75	yds	\$25.00	1,875.00
7	Trail Prep	1	EA	\$5,000.00	5,000.00
)	DNR Permits (Engineering, fees, etc.)	1	EA	\$5,000.00	5,000.00
?	Administration	1	EA	\$1,500.00	1,500.00
					. p.:

NOTE:

- For development projects, contingency and indirect costs are not eligible expenses.
- For acquisition projects, complete the Acquisition Project Cost Estimate Section of this form.

Kelly to McCord Rehab

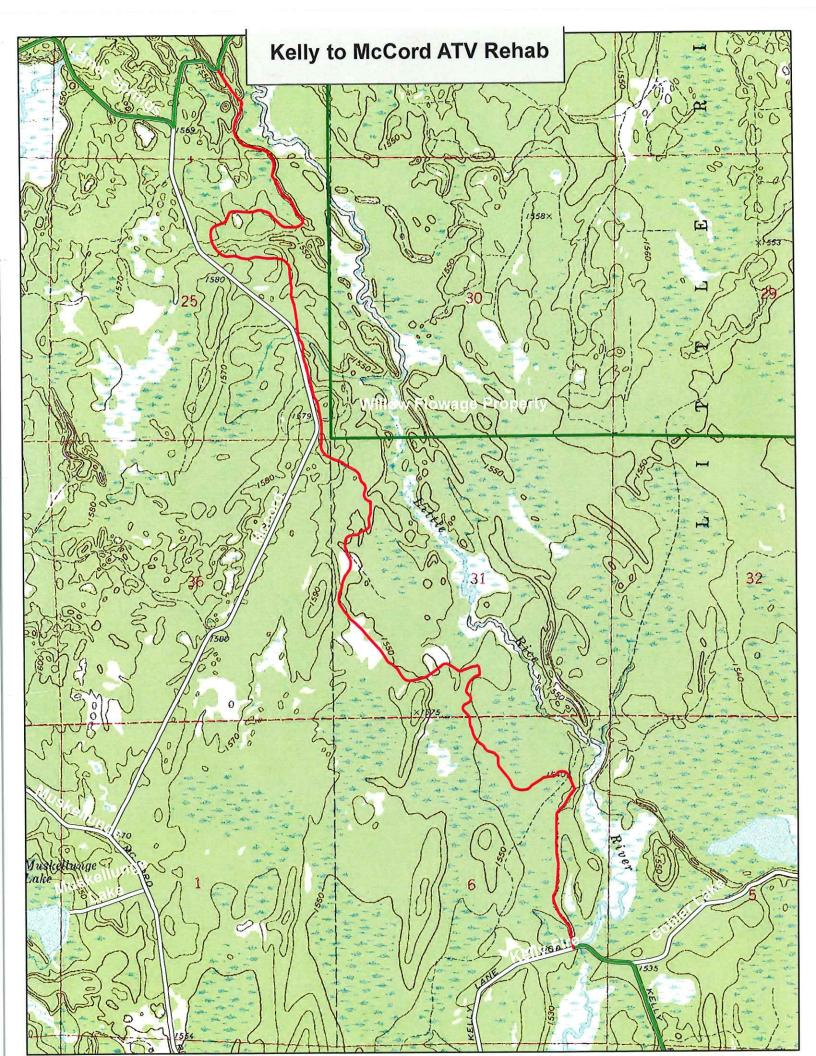
The Oneida County Forestry Department along with the Oneida County ATV Council would like to apply for a grant to rehabilitate a portion of the Little Rice ATV/UTV Trail system. This section of trail system (S6 T36N R5E Town of Little Rice; S31 T37N R5E, S24,25,36 T37N R4E Town of Little Rice, Oneida County) has been in existence for 20+ years, is located on Oneida County lands and is a spring/summer/fall use only trail. This 5 mile section of the trail system is in need of immediate repair.

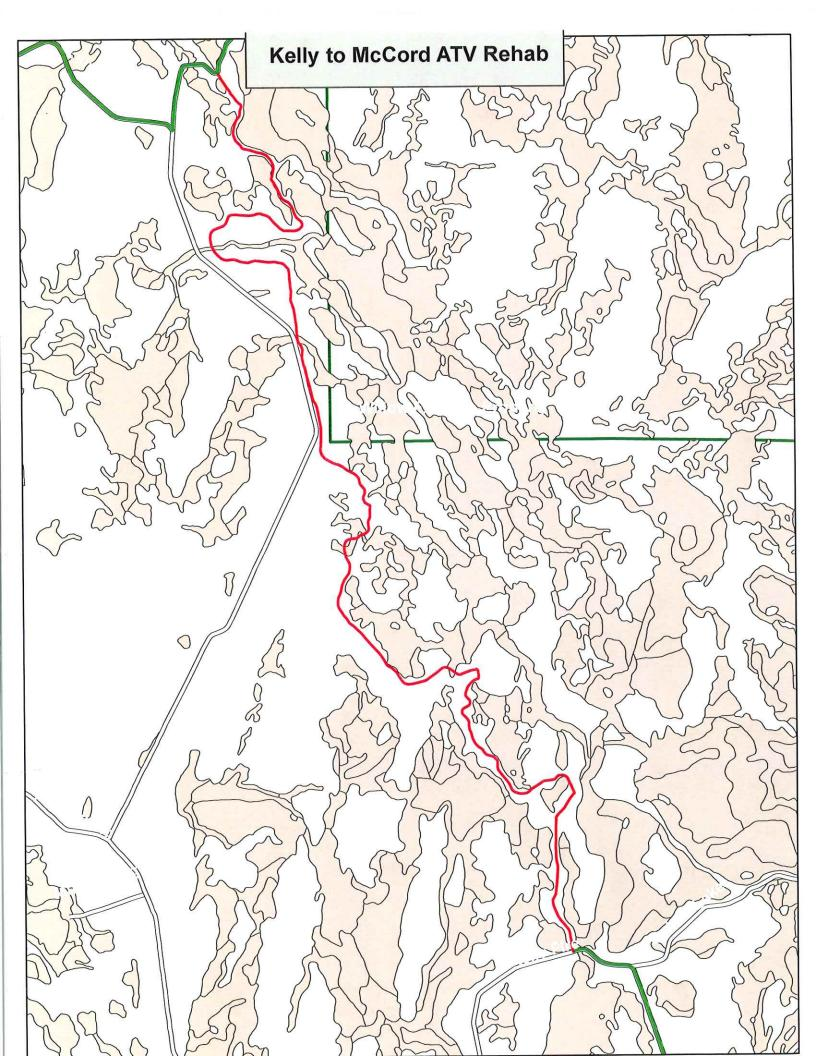
This trail has existed for over 25 years and has not had any major rehabilitation work done since its inception. The majority of the trail is on flat ground, but with the high usage and soil makeup of the trail there are major erosion issues. One of the biggest issues with this trail is the amount of soil that has disappeared over the years. Many portions of this trail system are below grade due to its use. (see attached pictures) Many portions of the trail are 10"-12" below grade, with some spots being 2' below grade and therefore most water "sits" in the trail during the open ATV season. This makes the trail impossible to maintain, keep sustainable and makes the trail quite muddy. These sections of trail consist of loose sand pockets, which have washed out overtime creating large potholes. The purpose of this application is to fix the "hotspots" and install water diversions to help drain the trail to prevent future erosion issues. The goal is to make this trail as safe and sustainable as possible.

The main objective is to fill the hotspots with "pit-run", then spread 4 inches of loose gravel over the top to have material to work with for future grading. The majority of this trail needs pit-run to bring the trail back up to grade so it can be maintained properly. Diversion ditches will be installed and lined with 6"-12" rip-rap, in appropriate areas. Gravel volume is based on a 12 foot wide trail surface and a depth of 4 inches spread over the pit-run. The entire trail will not be graveled. This grant is for tending to the sections of the trail that need immediate attention for safety and erosional issues.

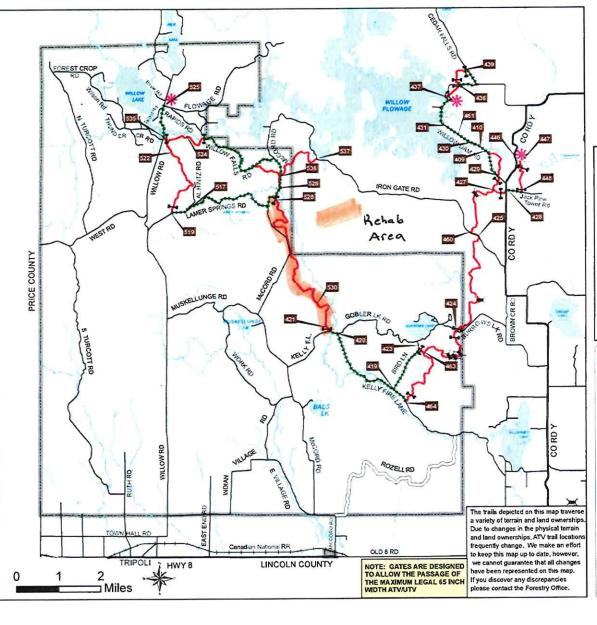
Oneida County is an audited and certified county through the Sustainable Forestry Initiative (SFI) and Forest Stewardship Council(FSC). The SFI and FSC standards of 2019 – 2024 include, forest roads and motorized recreational trails that must adhere to BMP's and protect water quality. These standards address the layout, construction and maintenance of roads, recreational trails & skid trails to protect waters to make sure the quality of the roads and surrounding areas are sustainable and not degraded.







Kelly to McCord Rehab



This Little Brown Sign Could Save Your Life!



Oneida County Snowmobile and ATV/UTV Clubs have placed brown, 3 digit number signs throughout the County at key intersections. In the event of an emergency, the 911 operator will ask you for this number. Their omergency response system can identify these numbers and give important location information to rescue personnel.

PAY ATTENTION TO THESE INTERSECTION NUMBER SIGNS.
They can save lives!

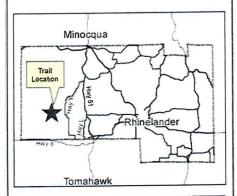
Questions or Comments? Call Your Local Snowmobile or ATV/UTV Club or the Oneida County Forestry Department



LITTLE RICE ATV/UTV TRAIL Oneida County Forest



Oneida County Forestry PO Box 400 - Courthouse Rhinelander, WI 54501 (715)369-6140



The Little Rice ATV/UTV Trail consists of 24 miles of woods trail and 15 miles of road routes located in the Lynne/Little Rice block of the Oneida County Forest. The trail system is maintained by the Little Rice ATV Club

Oneida County trails open on May 22 and close December 2. Please ride safely and obey all traffic signs. Be aware of changing trail conditions.

STAY ON THE TRAIL.

March 2022









