#### #17 Florence F2 Trail Rehab

State of Wisconsin Department of Natural Resources dnr.wi.gov

Due Date: April 15

### **Motorized Recreation Grant Application**

For: (choose all that apply)

Form 8700-159 (R 04/22)

Page 1 of 5

X	ATV/UTV Trail Aid
$\Box$	Snowmobile Trail Aid

**Notice:** Completion of this form is required under Wisconsin Statutes 23.09(26) and 23.33. Failure to complete this form will result in denial of financial assistance. Personally identifiable information found on this form is not intended to be used for any other purpose. The Department of Natural Resources (DNR) may provide this information to requesters as required by Wisconsin's Public Records law {ss. 19.31 – 19.39, Wis. Stats.}.

Instructions: Applications may combine more than one source of funds. They may
be submitted for consideration of traditional ATV, UTV, Snowmobile and Motorized
Stewardship funding. Submit one copy of all forms and attachments. See Page 2 for
necessary attachments. Send applications to your Community Services Specialist.

DN	R Use Only
Category	Number

Section 1: Applicant Information		Fall of	75 C S C	(4) 2 M 2 M 2 M 2 M 2 M 2 M 2 M 2 M 2 M 2					
Applicant / Organization Name	Applicant / Organization Name				Check Recipient: Individual other than authorized individual to act				
Florence County Forestry and Parks				on behalf of the applicant. Select if the same as applicant.					
Individual Authorized to Act on Behalf of Applicant per Resolution				Check Recipient Name (Name to Appear	on Che	eck)			
Mathew Gummin				Mathew Gummin					
Title				Title					
Recreation Manager				Recreation Manager					
Address				Address					
5617 Forestry Drive				5617 Forestry Drive					
City	State	ZIP C	Code	City	State	ZIP Code			
Florence	WI	5	54121	Florence	WI	54121			
Telephone Number	Email	Addre	ss	•					
(715) 528-3207	mgun	nmin@	@florence	ecountywi.gov					
Section 2: Project Information Require	d for a	II Proj	ects	<b>对于特别的人的关系,但是</b>		的特殊 新華 新華 新華			
Project Title				Current Funded Miles New N	Ailan /if	applicable)			

( )	100		11160	OI CITCOCO.	Julie y vv	.50		
Section 2: Project Information	Required	for all P	roject	S				的各种政治的特殊的
Project Title						Currer	nt Funded Miles	New Miles (if applicable)
Raising Weavers F2, F2A 2024	1					62.7		
County	Township	Range	<b>⊙</b> E	Section	1/4 1/4	1/4	GPS Coordinate Lat. 45.888	
Florence	39 N	18	$\bigcirc$ W	5	S2	S2	Long88.276	507

**Project Description Summary** 

Florence County would like to raise a section of ATV/UTV trail that experiences a great deal of flooding. This trail section sees a great deal of traffic during the summer months. Over the course of the last 8-10 years this trail has been slowly getting lowered through the process of grooming maintenance and high usage. We have estimated this area to have approximately 2100' of trail that is affected. The rehabbed area will require a 10" lift consisting of 6" of crushed ore and 4' of compacted gravel. The installation of rip rap lined ditches will help move water away from the trail sections to lower common ground consisting of VsC, SnB, and SnC type soils.

$\nabla$	I certify that all maintenance	land	use	agreements	are	on file
$I \wedge I$	I CEILIIV LIIAL AII IIIAIIILEIIAIICE	Idilu	use	adiccilicita	aic	OII IIIO

<b>Estimated Co</b>	st					<b>三次共产的共享的</b>
Maintenance	Acquisition	Insurance	Development	Bridge Rehab.	Trail Rehab.	Total Estimated Cost
					\$21,596.19	\$21,596.19
			Leave Blank - DNF	R Use Only		
Applicant Cer	tification			1000年14年18日	1000年10日 1000年1000日	
Printed Name of	of Authorized Offic	ial	Of	fficial's Title		
Mathew Gum	min		R	ecreation Manage	r	
A - 4b	Hd	in I comit that to	the best of my lens.	uladaa tha informat	ing in this conditions	1. 1

As the applicant's authorized official, I certify that, to the best of my knowledge, the information in this application is true and correct.

Signature of Authorized Official

<u>09/13/2027</u> Date Prepared

## **Motorized Recreation Grant Application**

Form 8700-159 (R 04/22)

Page 5 of 5

Appendix B -	Appendix B – Required for Trail/Qualified Troute Rehab, Reroute, or Development										
⊠ Trail Reh	ab 🗌 Q	ualified Tr	oute	☐ Nev	w Tr	ail	☐ Tr	ail Rero	oute (Manda	tory or Discre	etionary)
County		Township	•	)E	tion	1/4 1/4	1/4	GPS C Lat.	oordinates: 45.88842		
Florence											
Funded Trail Nam F2, F2A	<u>e or Number (SN</u>	IARS if appl	<u>licable)</u>		Has past		ever rec	_	•	r rehabilitation : \$	funds in the
Trail is located on:			Len	gth of Ea	sem	ent or La	andowne	r Use Aç	greement	Expiration Da	te
<ul><li>Private pro</li></ul>	perty O Publ	ic property		F	Revo	olving a	greemer	nt every	2 years	04/13	/2025
Landowner Where	Trail is Located								ne Number	•	
Goodman Forest	t - Managed by	Huber Re	sources C	orp (To	ny I	Derleth	mgr.))		(906	) 282-2819	
What other recrea	tional trail uses a	re planned	for this trai	il?				•			
None If there are other F	None If there are other Recreational uses planned, how much of the trail development/rehab. cost will be paid for by other users?										
No other uses pl					_						
How many miles v	vould be affected	if this proje	ct is not fu	nded?	٧	Vill this re	esult in cl	losure of	_	, ON	
	0								<u> </u>	∕es <b>⊙</b> No	
Is this a critical se	ction to the overa	•	т.				ternative				
		Yes (	No III	ran F2 C	onu	inues No	orth to C	o tran			
Does any section contain a bridge?	of this trail	orin	this bridge the next fe			_	now 'es •		What is the w grading equip	veight of your poment?	uller & drag/
										19,500	lbs.
• Yes No	Yes										
Yes      No	Yes  No Is a permit needed? (Please provide any written correspondence from WMS.)										
Yes ● No	Yes No Will this project be located near or cross any intermittent or perennial waterway? Surface Water Data Viewer								<u>'iewer</u>		
Yes     No	Will this project	be located i	near or cro	ss any v	vetla	nd?					
○ Yes ● No											

### **Trail Project Detailed Description**

Florence County would like to raise a section of ATV/UTV trail that experiences a great deal of flooding. This trail section sees a great deal of traffic during the summer months. Over the course of the last 8-10 years this trail has been slowly getting lowered through the process of grooming maintenance and high usage. We have estimated this area to have approximately 1725' of trail that is affected. The rehabbed area will require a 10" lift consisting of 6" of crushed ore and 4' of compacted gravel. The installation of rip rap lined ditches will help move water away from the trail sections to lower common ground consisting of VsC, SnB, and SnC type soils.

Work area will start on the east end of trail at 45.887161,-88.272413 and head west for approximately 1200' to end/start point 45.88842,-88.27607. Starting at the last location and heading south for approximately 525' to end point located at 45.887312,-88.277155.

State of Wisconsin Department of Natural Resources PO Box 7921, Madison WI 53707-7921 dnr.wi.gov

# **Recreation Grant Project Cost Estimate Worksheet**

Form 8700-014 (R 02/22)

Page 1 of 2

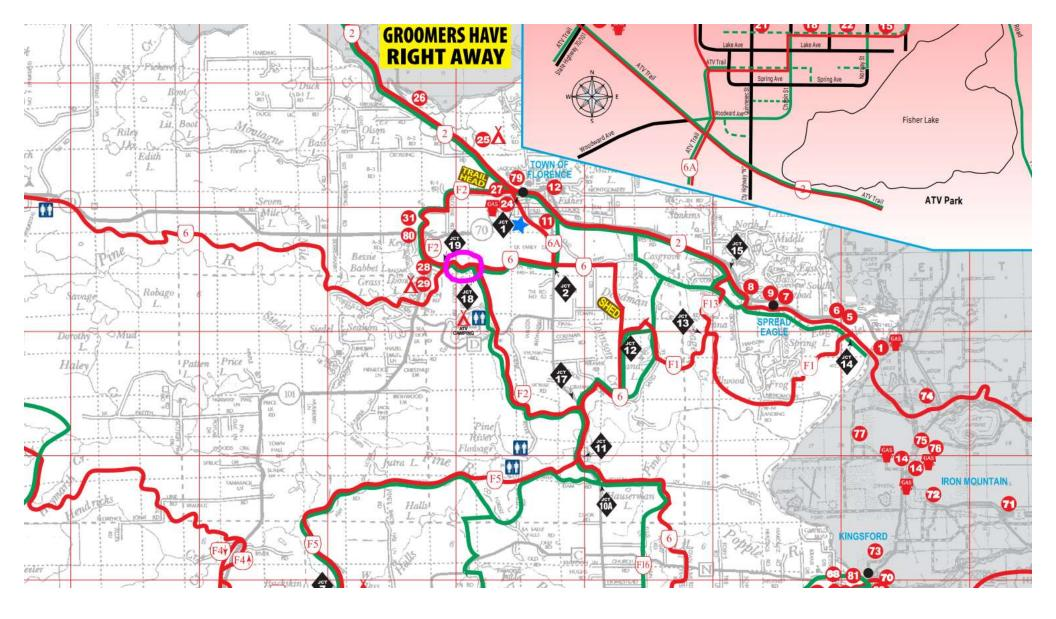
For use with Recreation Grant Application Forms

Project Name:		Prepared By:	Date
Raising Weave	rs F2, F2A	Mathew Gummin	03/23/2023
County	Project Applicant:	Landowner Name	Public
Florence	Florence County Forestry and Parks	Goodman Forest	O Private

	DEVELOPMENT PROJECT ITEMS  List by individual item or break down by Use Areas  (See Item List On Back Of This Form)	Quantity	Unit of Measure	Component Costs	Estimated Total Item Cost
С	Tandem 128	80	hr	\$60.00	4,800.00
С	Tag Trailer 493	2	hr	\$26.00	52.00
С	Grader 307	8	hr	\$78.10	624.80
С	Dozer 217	22.5	hr	\$53.00	1,192.50
С	Loader 207	8	hr	\$52.00	416.00
C	Tractor w/wobble wheel 283+530	3	hr	\$44.38	133.14
C	Labor	125	hr	\$47.07	5,883.75
С	Gravel (6" compacted to 4")	511	yd	\$7.00	3,577.00
С	Iron Ore	511	yd	\$7.00	3,577.00
С	Riprap	20	yd	\$17.00	340.00
C	Erosion control (silt fence, matting, erosion fabric)	1	ea	\$1,000.00	1,000.00
С	Grass seed, wildlife mix, roadside mix		ea		
С	Bale mulcher 9284		hr	\$32.76	
С	AFE Forestry head 9408		hr	\$43.56	
C	Fecon mulching head		hr	\$30.00	
С	ATV/UTV 9145		hr	\$19.00	
С	Mower 413		hr	\$16.00	
С	Harrow/Disc 919		hr	\$11.00	
С	Auger 915		hr	\$32.00	
				TOTAL \$	\$21,596.19

### NOTE:

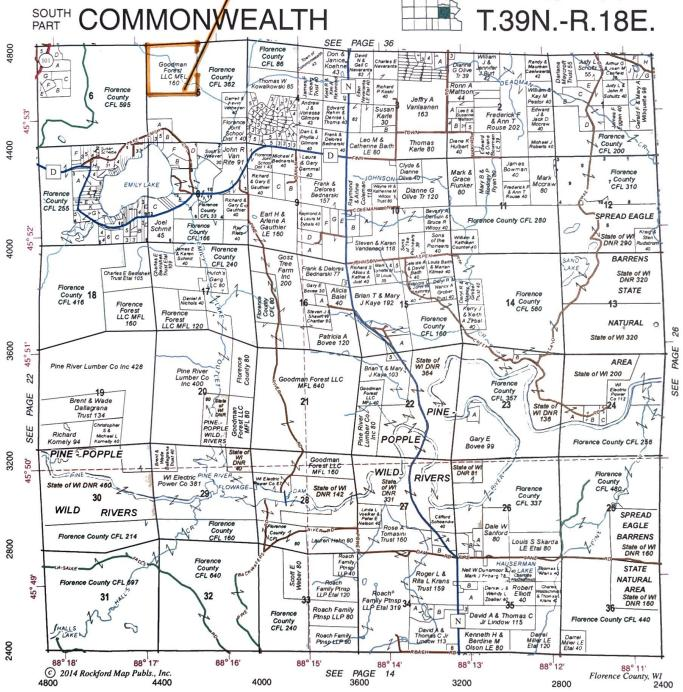
- For development projects, contingency and indirect costs are <u>not</u> eligible expenses.
- For acquisition projects, complete the Acquisition Project Cost Estimate Section of this form.



Work Site

Refer to page 49 for keyed parcels

T.39N.-R.18E.





# Superior Cedar Products Inc

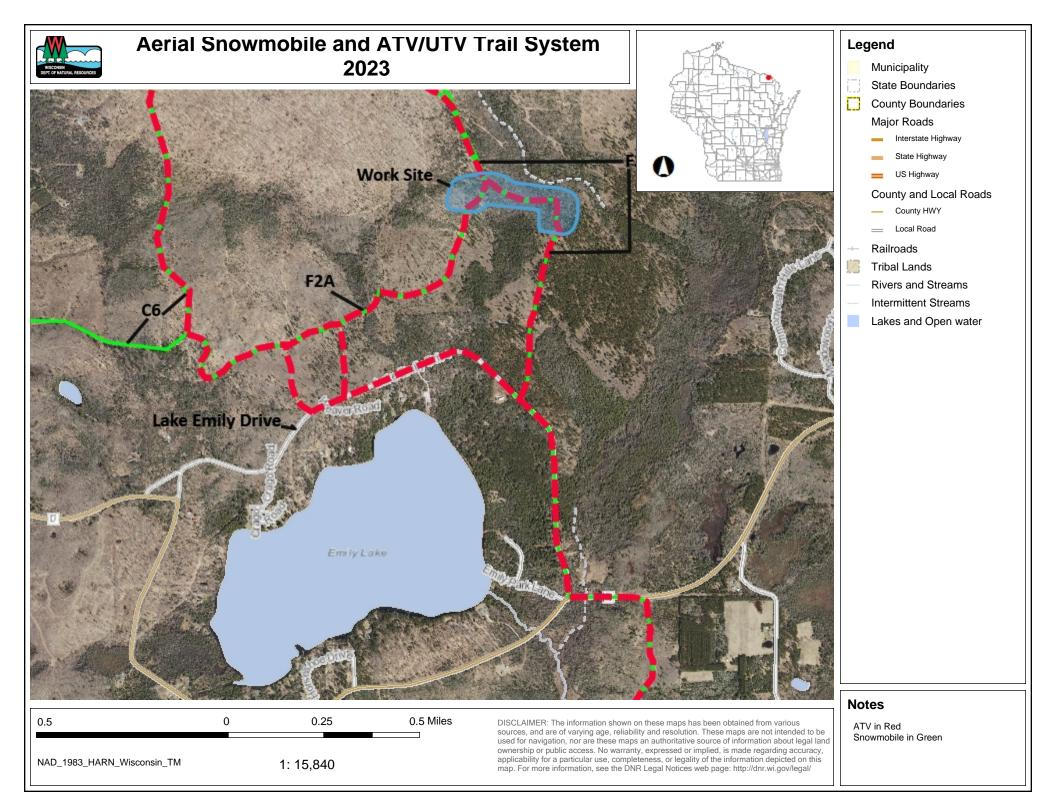
P.O. Box 38 • Carney, MI 49812 www.superiorcedar.com

Phone: (906) 639-2138

Fax: (906) 639-2196

(906) 639-2132 (906) 639-2107

**WE BUY CEDAR POST YEAR ROUND** 



# Legend Raising Weavers 2024 Wetlands Map Wetland Indicators Wetland Class Areas Wetland Class Points Dammed pond Excavated pond Filled/drained wetland Wetland too small to delineate Filled excavated pond Filled Points **Project Location** Wetland Class Areas Filled Areas Wetland Class Areas Wetland Class Points Dammed pond Excavated pond Filled/drained wetland Wetland too small to delineate Filled excavated pond Filled Points Wetland Class Areas Filled Areas Wetland Identifications and Confirmations NRCS Wetspots Municipality State Boundaries **County Boundaries** Major Roads Interstate Highway State Highway US Highway County and Local Roads County HWY



1: 7,920

NAD\_1983\_HARN\_Wisconsin\_TM

DISCLAIMER: The information shown on these maps has been obtained from various sources, and are of varying age, reliability and resolution. These maps are not intended to be used for navigation, nor are these maps an authoritative source of information about legal land ownership or public access. No warranty, expressed or implied, is made regarding accuracy, applicability for a particular use, completeness, or legality of the information depicted on this map. For more information, see the DNR Legal Notices web page: http://dnr.wi.gov/legal/

#### Notes

Local Road







