#15 Washburn Co Trail 8 East Rehab

State of Wisconsin Department of Natural Resources dnr.wi.gov

Due Date: April 15

Motorized Recreation Grant Application

For: (choose all that apply)

Form 8700-159 (R 04/22)

Page 1 of 5

X	ATV/UTV Trail Aid
П	Snowmobile Trail Aid

Notice: Completion of this form is required under Wisconsin Statutes 23.09(26) and 23.33. Failure to complete this form will result in denial of financial assistance. Personally identifiable information found on this form is not intended to be used for any other purpose. The Department of Natural Resources (DNR) may provide this information to requesters as required by Wisconsin's Public Records law (ss. 19.31 – 19.39, Wis. Stats.).

DNR Use Only Instructions: Applications may combine more than one source of funds. They may be submitted for consideration of traditional ATV, UTV, Snowmobile and Motorized Category Number Stewardship funding. Submit one copy of all forms and attachments. See Page 2 for necessary attachments. Send applications to your Community Services Specialist. Section 1: Applicant Information Applicant / Organization Name Check Recipient: Individual other than authorized individual to act on behalf of the applicant. Washburn County Select if the same as applicant. Individual Authorized to Act on Behalf of Applicant per Resolution Check Recipient Name (Name to Appear on Check) Brandon Shutt **Brandon Shutt** Title Title Assistant Recreation Administrator Assistant Recreation Administrator Address Address 1760 Roundhouse Road 1760 Roundhouse Road City State ZIP Code ZIP Code City State

WI 54801 Spooner WI 54801 Spooner Telephone Number **Email Address**

(715) 635-4490 bshutt@co.washburn.wi.us

Section 2: Project Information Required for all Projects									
					Current Funded Miles			New Miles (if applicable)	
Trail 8 East Stony Brook Rehab						3.2			
County	Township	Range	ΟE	Section	1/4 1/4	1/4	GPS Coordinates: Lat. 46.064721		
Washburn	41 N	11	W	2			Long91.	6981	161

Project Description Summary

Trail 8 East (Snowmobile/year round ATV) segment from Hall Rd. to Hwy 77 has 3 wooden structure boradwalk bridges for crossing lowland swamp areas. The 3 bridges are located across a 3.2 mile stretch which makes access for maintenance work impossible for larger equipment. The County is looking to remove 2 out of the 3 bridges and placing wetland fill, in order to gain access for trail maintenance. The far West and far East bridges are the ones that are going to be removed (See Attached Maps). The middle bridge will be left. Upon removal we will be placing culverts and backfilling with material to create a trail across the wetland. We will be using rock as a base and then filling in gravel over top of the rock base and compacting the gravel to create a solid trail surface. Trail will be a 12 foot wide finished trail surface. Remaining 3.2 miles will consist of a 6" loose gravel cap on about 50% of length. Large mud holes will have new lifted trail built with 3-5" fractured rock and gravel, leaving adjacent mud holes for a "mudding" experience.

I certify that all maintenance land use agreements are on file.

Estimated Co	st								
Maintenance	Acquisition	Insurance	Development	Bridge Rehab.	Trail Rehab.	Total Estimated Cost			
					\$108,700.00	\$108,700.00			
region of Egoli Station and Co.			Leave Blank - DN	R Use Only					
				more (1995) 1993 - Marchall March (1995)					
	now constitution and action of the				es concurrencio de la como de aceles	State Spirit No. Processor			
Applicant Cer	tification				医神经染色学的生命				
Printed Name	of Authorized Offic	ial	C	Official's Title					
Brandon Shut	t		A	Assistant Recreation Administrator					
				And the second second second					

As the applicant's authorized official, I certify that, to the best of my knowledge, the information in this application is true and correct.

ature of Authorized Official

Motorized Recreation Grant Application

Form 8700-159 (R 04/22)

Page 5 of 5

Appendix D -	Required for	ıran/Qu	annec	Tiou	ite Ker	iab, Ke	route,	or Develop	ment		
⊠ Trail Reh	ab 🔲 C	ualified Tr	oute		New T	rail	☐ Tra	ail Reroute (I	Mandat	ory or Discr	etionary)
County		Township	Range	ΩE	Section	1/4 1/4	1/4	GPS Coordin	nates:		
Washburn		41 N	11	⊙w	2			Lat. Long.			
Funded Trail Name or Number (SNARS if applicable) Has this trail ever received development or rehabilitation funds in the											
8 East											
Trail is located on			L	ength o	of Easen	nent or La	andowne	r Use Agreem	ent	Expiration Da	ate
O Private pro	perty Pub	lic property							years		
Landowner Where	Trail is Located							Telephone Nu	umber		
Washburn Coun									(715)	635-4490	
What other recrea	tional trail uses a	re planned	for this	trail?							
Also Current Sn	owmobile Trail										
If there are other F	Recreational uses	s planned, h	ow mu	ch of th	e trail de	evelopme	ent/rehab	. cost will be p	aid for b	y other users	?
Harris and a series and a series		:£ 41=:==:=	-4 !	. f l .	-10	A /: 11 - 1 - 1 -			10		
How many miles v			ct is no	t tunae	a? v	VIII this re	esuit in ci	osure of a trai	_	es No	
	3.2									es (NO	
Is this a critical se-				ls ther No	e a reas	onable a	Iternative	?			
		Yes () No	110							
Does any section contain a bridge?			his brid the nex			bilitation Y	now 'es (1.	s the we	eight of your p ment?	ouller & drag/
											lbs.
Yes No	Yes										
Yes											
Yes No									/iewer		
Yes No											
Yes No					•		a and an	ıbbina – of 1 s	acre or r	more of land?	
Yes No Will this project involve land disturbance – including clearing and grubbing – of 1 acre or more of land? (Less than 4/10th mile for a typical trail) DNR Storm Water Contact List											

Trail Project Detailed Description

Washburn County will be removing 2 out of the 3 current boardwalk bridges that span wetlands located on this segment of Trail 8 East (Snowmobile/year round ATV). This project will consist of removing 2 out of 3 current wooden structure boardwalk bridges. Upon removal of structures we will be placing culverts and backfilling with material to create a trail across the wetland for suitable access for maintenance. During this process we will also be placing gravel at a 6" loose depth on about 50% of the trail length for hauling activities as well as filling low spots on the trail surface. This is being done to eliminate water holes, create safe riding conditions for riders and to have a trail surface that is suitable and maintainable. The remaining 3.2 miles will have a 6" loose gravel cap on about 50% of trail length. Large mud holes will have new lifted trail built with 3-5" fractured rock and gravel, leaving adjacent mud holes for a "mudding" experience.

As it currently sits, this segment of Trail 8 receives very little maintenance other than what can be done by skid steer. Grading activity, gravel projects and normal maintenance is almost impossible due to trucks and equipment being unable to cross the punch- on bridges.

State of Wisconsin Department of Natural Resources PO Box 7921, Madison WI 53707-7921 dnr.wi.gov

Recreation Grant Project Cost Estimate Worksheet

Form 8700-014 (R 07/14)

Page 1 of 2

For use with Recreation Grant Application Forms

Project Name:		Prepared By:	Date
Trail 8 East Stor	ny Brook Rehab	Brandon Shutt	04/05/2024
County	Project Applicant:	Landowner Name	Public
Washburn	Washburn County Forestry	Washburn County Forestry	O Private


	Indicate - (C) Contract , (F) Force Acct., (D) Donated				
\downarrow	DEVELOPMENT PROJECT ITEMS List by individual item or break down by Use Areas (See Item List On Back Of This Form)	Quantity	Unit of Measure	Component Costs	Estimated Total Item Cost
С	Gravel	3,828	Tons	\$15.00	\$57,420.00
С	4/5" Select Rock	1,452	Tons	\$18.00	\$26,136.00
С	Culverts	5		\$244.00	\$1,220.00
F	Dozer	50	Hours	\$57.88	\$2,894.00
F	Grader	100	Hours	\$78.30	\$7,830.00
F	County Labor	250	Hours	\$48.00	\$12,000.00
С	Club Labor	100	Hours	\$12.00	\$1,200.00
		_			
	1			TOTAL\$	\$108,700.00

Trail 8 East Bridge 1





Trail 8 East Bridge 2









Trail 8 East



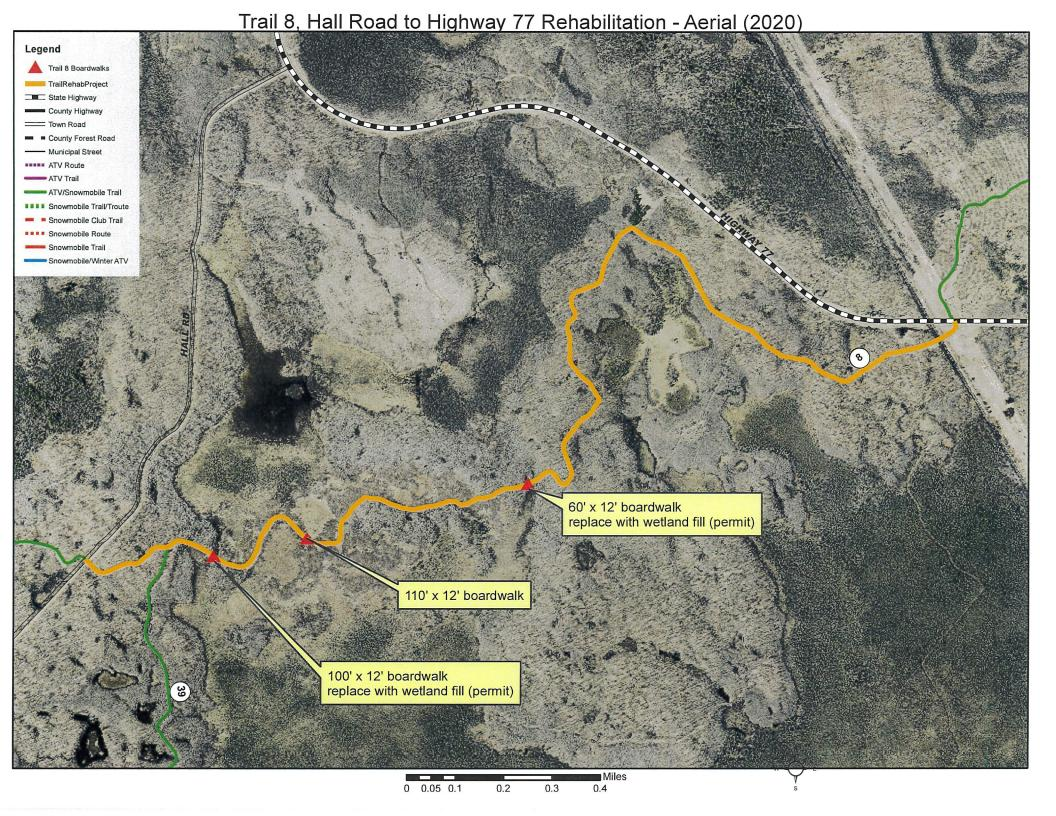


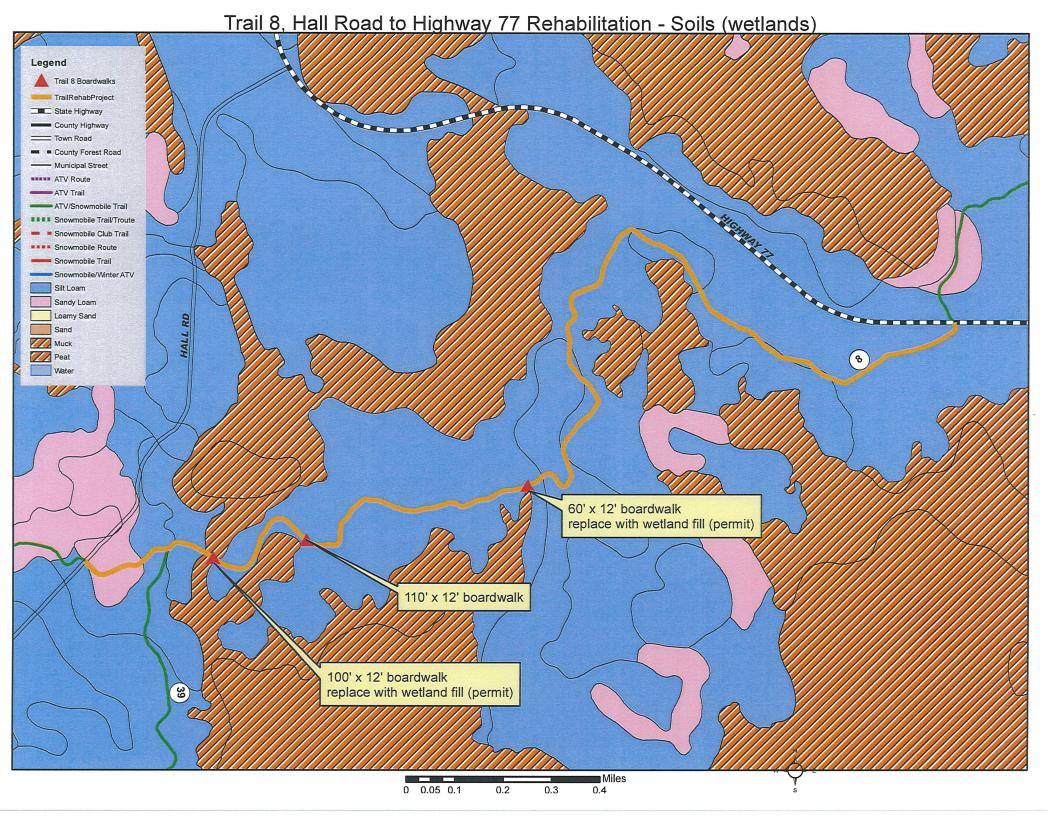
Trail 8 East

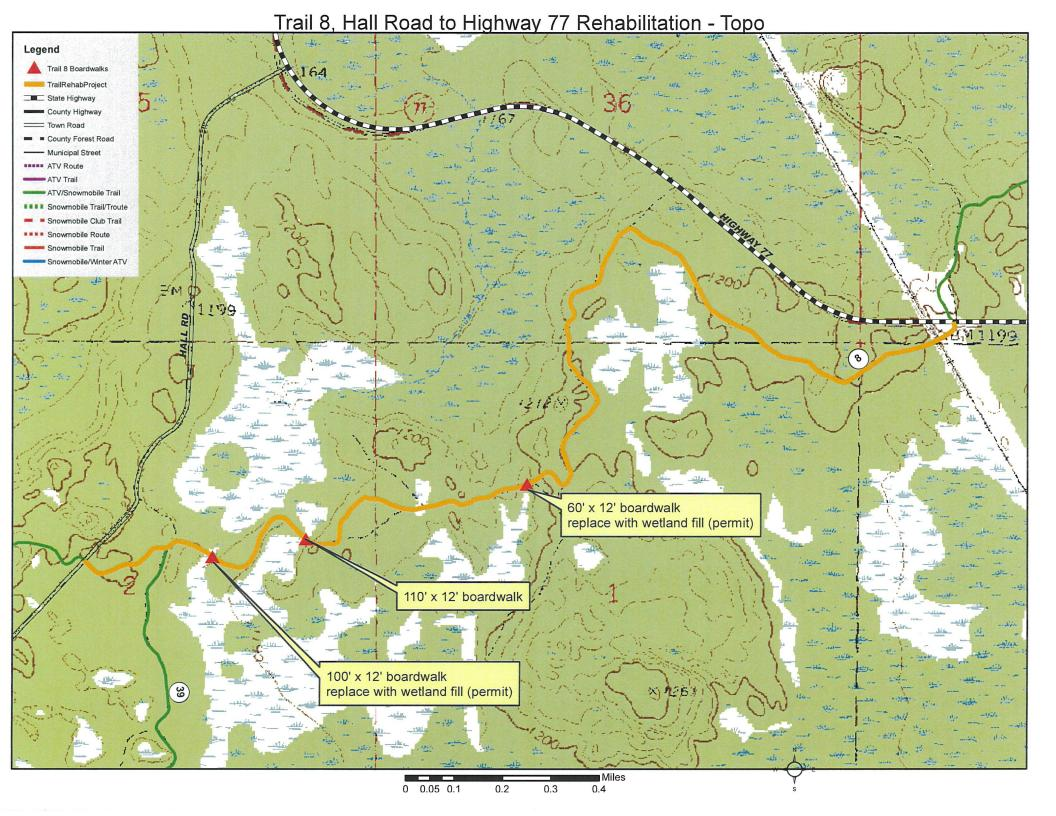


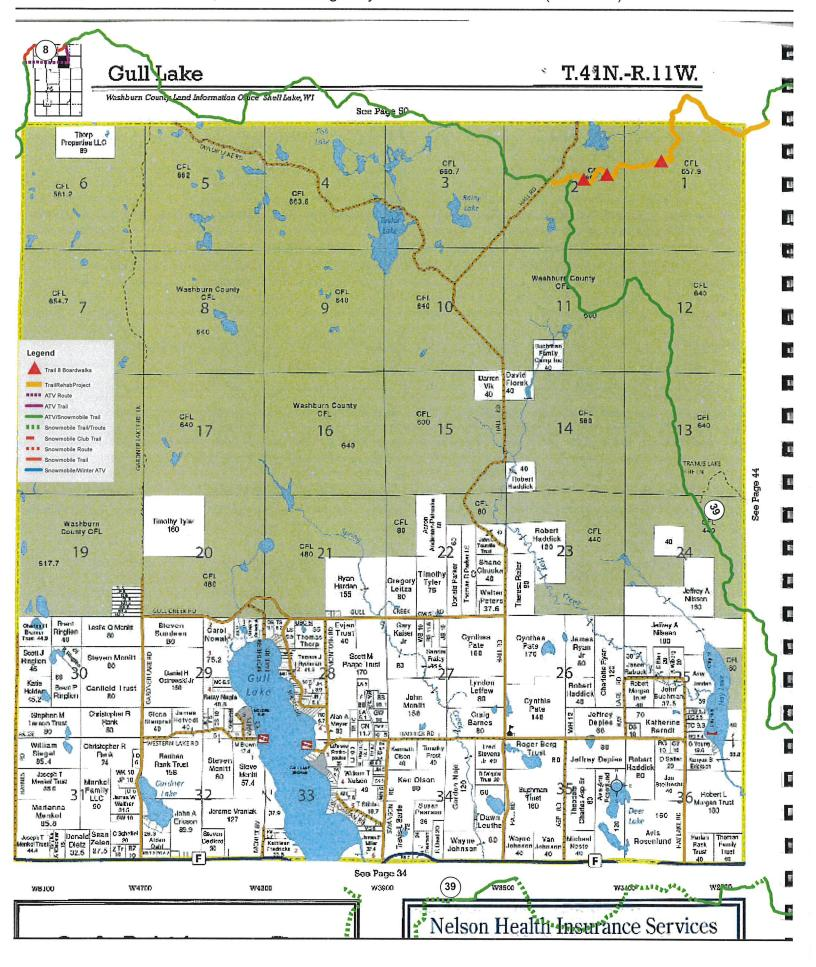














WASHBURN COUNTY FORESTRY

1760 Roundhouse Road - Spooner, WI 54801

Office: (715) 635-4490 Fax: (715) 388-7947 Shop: (715) 635-4456 forestry@co.washburn.wi.us

PROJECT NARRATIVE TRAIL 8 EAST STONY BROOK REHAB

INTRODUCTION: Washburn County secured grant funds in 2005 for initial development of this trail which included three wood constructed boardwalks to cross lowland swamp and wetland areas. Funds for Trail 8 again were secured in 2012 for rehab of trail surface. The section of Trail 8 from Hall Road to Highway 77 has been neglected due to difficult access. Washburn County is looking at doing a major rehab project to get this segment of trail back into a safe and maintainable condition.

BACKGROUND: Trail 8 east is part of Washburn County's ATV/Snowmobile Trail System. This trail is major connector from the Wild Rivers Trail corridor just south of Minong, east to Sawyer County. Trail 39 that loops down to the South off of Trail 8 accesses the Stanberry and Springbrook areas, eventually leading to Trego and connecting back to the Wild Rivers Trail.

Initial construction and development started in 2005, and was completed in 2006 with grant funds. This included dozer work of existing roads from previous logging with some new trail building also. There were also wood structure boardwalks that were constructed to span over lowland swamp areas. In 2012, grant funds were secured for rehab of Trail 8 east, primarily west, of Hall Road. Activities included draining and filling low spots and water holes along with materials put down in order to re-shape and ensure more consistent trail surface maintenance. Over time, lack of access across boardwalks resulted in Trail 8 east of Hall Road not receiving any rehab work.

ISSUES:

 Very little to no maintenance work done since 2012, other than what can be done by skid steer and hand tools.

- Lack of maintenance efforts on this trail segment caused by restricted access related to boardwalks.
- Major deterioration of trail surface and material, which has led to significant water holes and large rock exposure on trail.
- We are unable to access gravel pits during frozen ground conditions.
- Frozen ground conditions are the only time work could be done. This however, is not possible as this is snowmobile trail also.

<u>PROPOSAL</u>: After discussion and review, we feel the best option at this time is to remove two out of the three boardwalk bridges and place culverts and fill in the wetland areas with material to create a solid drivable trial. We are in the process of obtaining a wetland fill permit through the State. This will give us access to the deteriorated trail sections for rehab.

- Remove current punch-on bridges and haul material out.
- Dig out area down to hard bottom where fill is going in.
- Place culverts where needed.
- Haul in rock fill for base layer.
- Haul in gravel and overlay on rock base to build up trail.
- Spread gravel on about 50% of trail surface
- Build 14-foot wide lifted trail on one side of large water holes. Lift will be base of 3-5" rock, capped with gravel.
- Leave remainder of water hole as alternate "play" section for ATVs.

We would like to note that a wetland fill permit is needed. We have contacted our WMS representative. Permit has been applied for, and correspondence from him indicated that the permit is being processed. We will likely have the permit before the August funding meeting.