#15 Langlade Bridge 19 Replacement

Instructions: Applications may combine more than one source of funds. They may be submitted for consideration of traditional ATV, UTV, Snowmobile and Motorized

Stewardship funding. Submit one copy of all forms and attachments. See Page 2 for

State of Wisconsin Department of Natural Resources dnr.wi.gov

Due Date: April 15

Motorized Recreation Grant Application

For: (choose all that apply)

Form 8700-159 (R 04/22)

Number

DNR Use Only

Page 1 of 5

Category

Notice: Completion of this form is required under Wisconsin Statutes 23.09(26) and 23.33. Failure to complete this form will result in denial of financial assistance. Personally identifiable information found on this form is not intended to be used for any other purpose. The Department of Natural Resources (DNR) may provide this information to requesters as required by Wisconsin's Public Records law {ss. 19.31 – 19.39, Wis. Stats.}.

necessary attac	hments. Send appl	ications to	o your <u>l</u>	Commun	ity Service	ces Spec	cialist.					
	plicant Informatio	n			A SEE	N. S. L. Y			1	ALC: N	975	AND STATE
Applicant / Orga	nization Name								other tha	n authoi	ized in	dividual to act
Langiage County Polestry Department				on behalf of the applicant. Select if the same as applicant.								
Individual Autho	rized to Act on Beh	alf of App	olicant	per Reso	lution	Check R	ecipient l	Name (Na	ame to A	ppear o	n Ched	ck)
Al Murray						Langlad	le County	y Treasu	rer			
Title						Title	<u> </u>					
Forest Admini	istrator				ŀ	Treasur	er					
Address						Address						
1633 Neva Ro	ad					1633 No	eva Raod	1				
City			State	ZIP Cod	le	City					State	ZIP Code
Antigo			WI	544	109	Antigo					WI	54409
Telephone Num	ber		Email A	Address		<u> </u>						
(715) 627-630	0		amurr	ay@co.l	langlade	e.wi.us						
	oject Information I	Required								90 St		
Project Title							Curren	t Funded	Miles	New M	iles (if	applicable)
Langlade Cour	nty Bridge 19 Re	placeme	nt				539.1					
County		Townshi	Rang	ge	Section	1/4 1/4	1/4	The state of the state of the state of	ordinate			
Tanalada		21 3	т 1	⊙ E	16	NIE	NIC	Lat.	45.176			
Langlade Project Descrip		31 N	1 1	1 OW	16	NE	NE	Long.	-89.116	579		
Spring Brook to the decking	nty proposes to re on the north end of the capacity of the re heaved and will rm.	of Antigo	o. Thi e is un	is bridge der rated	is 30 y	ears old	and the ding equip	deck is in the deck is the deck in the deck is in the deck index in the deck i	n very p ing used	oor cor	ndition The p	n. In addition ilings/
snowmobile tr	o be split 50% Sn rails open. They a on the Langlade (are open	to AT	Vs only	and on	ly when	de Count the temp	ty Winte perature	r ATV t is less th	rails o _l an 28 c	oen ter degree	n days after the es. UTVs are
☑ I certify that	all maintenance la	nd use a	reeme	nte are o	n file							
☐ I certify that ☐ Estimated Cos		nu use a	JI GGIIIG	into are 0	ni ilio.	TO TO YOU					18. 7.00	
Maintenance	Acquisition	Insurar	nce	Dev	/elopmei	nt B	ridge Reh	nab. T	rail Reha	b.	Total	Estimated Cost
							\$105,1				10000000	\$105,108.00
				Leave E	3lank –	DNR Us		100.00		FINE .		\$105,100.00
A souling and Court	CG - 41	2-12-12-12			-		the State of		4.000	Hospital .	la la constitución de la constit	
Applicant Cert	писацоп f Authorized Officia					Official	's Title					
					Official's Title Forest Administrator							
Al Murray	tie en tie en in en en en en en	-1 1 · · · · ·	. 11 1 - 1	- 4l 1-						-P - C		
As the applicant	t's authorized officia	ai, i certify	r tnat, t	o the bes	st of my l	knowledg	ge, the info	ormation i	n tnis ap	plication	ıs true	e and correct.
al	un.							3,	123/2	3		
Signature o	f Authorized Officia							Date	Prepare	ed	-	

Motorized Recreation Grant Application

Form 8700-159 (R 04/22)

Page 3 of 5

Appendix A – Required for	Bridge Reha	b/Repla	ce, Nev	v, or l	Reroute	e with New Br	ridge			
⊠ Bridge Rehab/Replace	☐ New Brid	lge	Rero	oute w	ith new l	bridge				
County	Township Rang	e S	ection 1/4							
Langlade	31 N 11	⊚E ⊝W	16	NE	NE	Lat. 45.176 Long89.116				
Water Body Name	31 11 11	0		Name	5-8041-00000	Long.	County Inventor	v Number		
Spring Brook			"		ounty#	19	19			
Funded Trail Name or Number (SN	NARS if applicable	e)		Has this bridge site ever received development or rehabilitation funds						
Antigo Loop			in the		O Yes		ear: \$			
Bridge is located on: Private	property		Old Bi	ridge/C	ulvert Siz	ze 35'x12'				
O Public	property		New E	New Bridge/Culvert Size 35'x12'						
Landowner Where Bridge is Locate	ed		Telepl	Telephone Number Length of Trail Use Agreement (5 year						
Dan Wild and James Spychalla	Farms, Inc.					9		minimum)		
Current maximum load 10	0,000 lbs.	Age of E	ridge	Bridg	e Materia	al				
Proposed maximum load 25	5,000 lbs.	About 3	30 Years	Steel	with W	ood Deck				
Sponsoring Club Name			Club Cor	ntact		Telephone Number				
Antigo Sno-Drifters				all		(715) 216-39	910			
Do you have your trail bridges posted as to maximum load? W				What is the maximum load of the other bridges on the system if						
() 100 (-) 110 [-				groomed with this bridge? 12,000+ midspan						
What is the weight of your puller &	drag/grading equ	uipment?	12,000	r IIIIus	pan					
25,000 Lbs										
What other recreational trail uses a	are planned for th	is bridge?								
None.										
If there are other Recreational use	s planned, how n	nuch of the	bridge c	ost will	be paid f	for by non-snown	nobile or non-ATV us	ers?		
Yes	cted your local D	NR Water	Manager	ment S	pecialist ((WMS) regarding	a permit?			
Yes No Is a permit needed? (Please provide any written correspondence from WMS.)										
● Yes ○ No Have you conta	cted your County	Zoning D	ept. regar	rding a	floodplai	n determination?				
Yes No Will an H & H (hydrologic and hydraulic) study be required?										

Bridge Project Detailed Description

This bridges is approximately 30 years old and has deteriorating decking and the pilings have heaved. The weight rating of the existing bridge is to low for grooming equipment used by the club. Langlade County is proposing to replace the existing bridge with a 12'x35' bridge rated for 25,000 lbs to accommodate modern grooming equipment. This new structure would be expected to have a lifespan of more than 30 years. No chapter 30 permits are required for an in-kind replacement. A zoning permit will be required for work taking place within a floodplain. Cost estimates include permits, the bridge structure, removal of the existing bridge, installation of the new bridge and disposal of the old structure.

Labor

2.

Form 8700-159 (R 04/22)

Page 4 of 5

Appendix A			· · · · · · · · · · · · · · · · · · ·
Summarize Co	osts in Appropriate Categ	ories: Bridge Structure	
Etas Selection		Quote 1	Quote 2
		Steel Wooden	Steel
Bridge Dimens	ione:	36x12	35x12
Bridge Manufa			Contech
Design Weight		lbs.	lbs.
Cost of Structu		\$	\$
	2. Structure	\$65,480	\$ 40,000
	Subtotal		\$ 40,000
		Quote 1	Quote 2
	•	Contractor or O Sponsor	Contractor or Sponsor
Installation Co	osts:	Estimate	Estimate
1. Engine	ering	\$	\$ <u>4,000</u>
2. Site Pre	paration	\$	\$
3. Abutme	nts	\$	\$ <u>15,000</u>
4. Pilings/	Piers	\$ 22,460	\$
5. Approac	ches	\$	\$
6. Riprap		\$	\$
7. Labor		\$ 21,240	\$ <u>43,750</u>
8. Equipm	ent Rental	\$	\$
9. Culverts	S	\$	\$
10. H&HS	Study	\$	\$
11. Wetland	d Delineation	\$	\$
12. Other $\underline{\Gamma}$	Disposal existing Bridge	\$ 18,740	\$ <u>1,000</u>
	Subtot	al \$62,440	\$ 63,750
	Total Co	st \$ <u>127,920</u>	\$ <u>103,750</u>
For the ap	pplication grant, yo	ou must take the lowe	st of the two quotes.
Entire Deck	and Railing Projects	○ Contracto	or O Sponsor O Club
Bridge Dimens	sions:		
Design Weigh	t Load	lbs.	
1. Materials		\$	

Total \$_____

State of Wisconsin Department of Natural Resources PO Box 7921, Madison WI 53707-7921 dnr.wi.gov

Recreation Grant Project Cost Estimate Worksheet

Form 8700-014 (R 04/22)

Page 1 of 2

For use with Recreation Grant Application Forms

Project Name:		Prepared By:	Date
Bridge # 2 Rep	lacment	Cody Brauner	03/23/2023
County	Project Applicant:	Landowner Name	O Public
Langlade	Langlade County	Wild/Spychalla	Private

\downarrow	DEVELOPMENT PROJECT ITEMS List by individual item or break down by Use Areas (See Item List On Back Of This Form)	Quantity	Unit of Measure	Component Costs	Estimated Total Item Cost
F	Administration (Permitting/bidding/project oversight)	20	hrs	\$50.00	1,000.00
С	Floodplain Permit	1	each	\$150.00	150.00
С	Signs/posts	8	each	\$6.00	48.00
F	Equipment Use (Truck, ATV/Snowmobile and Trailer)	10	hrs	\$16.00	160.00
С					

NOTE:

- For development projects, contingency and indirect costs are not eligible expenses.
- For acquisition projects, complete the Acquisition Project Cost Estimate Section of this form.

Bridge # 19

Sno-Drifters Trails


Town of Antigo, Langlade County

T31N R11E Section 16



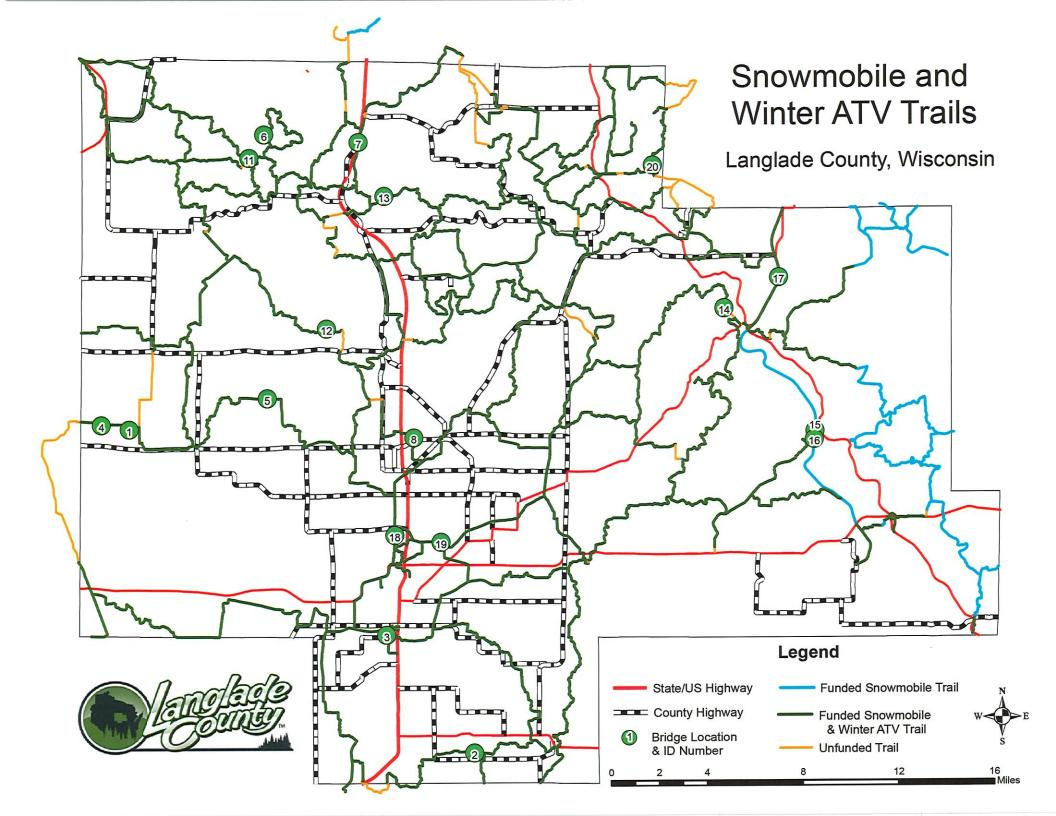
Bridge Deck Looing West

Bridge Deck Looking East



Bridge Substructure and Abutment Looking West

Bridge Substructure and Abutment Looking East



Bridge 19 Replacement Project

Langlade County, Wisconsin



WISCONSIN DEPT OF NATURAL RESOURCES

Langlade County Bridge 19 Replacement Wetlands



Charry Road.

Bridge Location

Fi

Legend

Wetland Class Areas Filled Areas

Filled Points

Wetland Class Areas
Wetland Class Points

Dammed pond
Excavated pond
Filled/drained wetland
Wetland too small to delineate
Filled excavated pond

Wetland Class Areas
Wetland Class Points

Dammed pond

Excavated pond

Filled/drained wetland

Wetland too small to delineate
Filled excavated pond

Filled Points

Wetland Class Areas

Filled Areas

 Wetland Identifications and Confirmations

Municipality

State Boundaries

County Boundaries

Major Roads

Interstate Highway

State Highway

US Highway

County and Local Roads

County HWY

Local Road

— Railroads

Tribal Lands

Direct and Chance

0.5 0 0.25 0.5 Miles

Miles Lane

NAD_1983_HARN_Wisconsin_TM

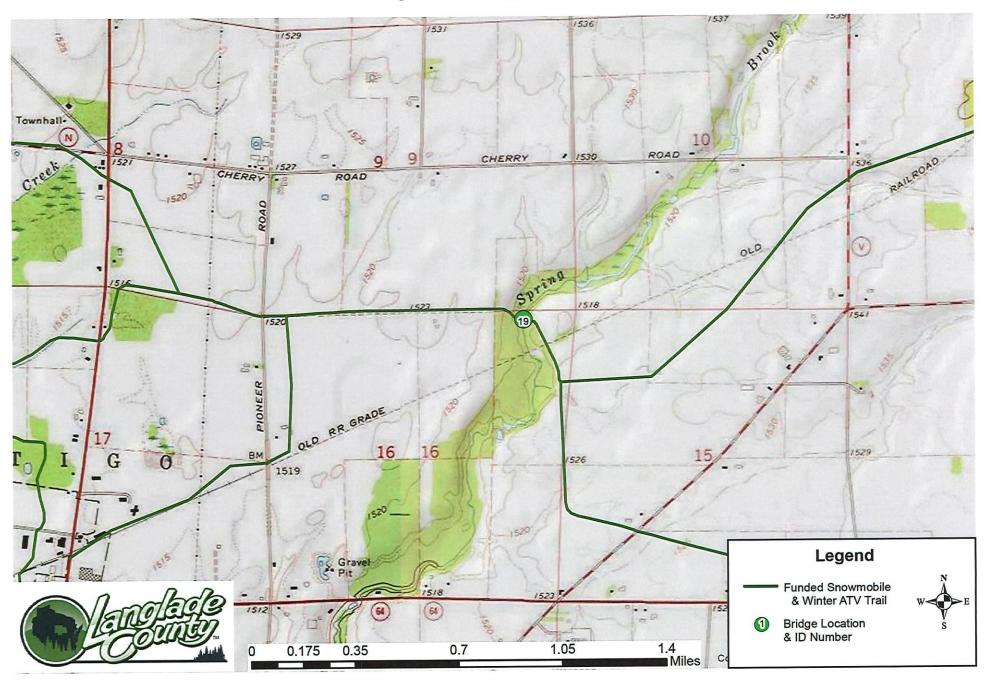
1: 15,840

DISCLAIMER: The information shown on these maps has been obtained from various sources, and are of varying age, reliability and resolution. These maps are not intended to be used for navigation, nor are these maps an authoritative source of information about legal land ownership or public access. No warranty, expressed or implied, is made regarding accuracy, applicability for a particular use, completeness, or legality of the information depicted on this map. For more information, see the DNR Legal Notices web page: http://dnr.wi.gov/legal/

Notes

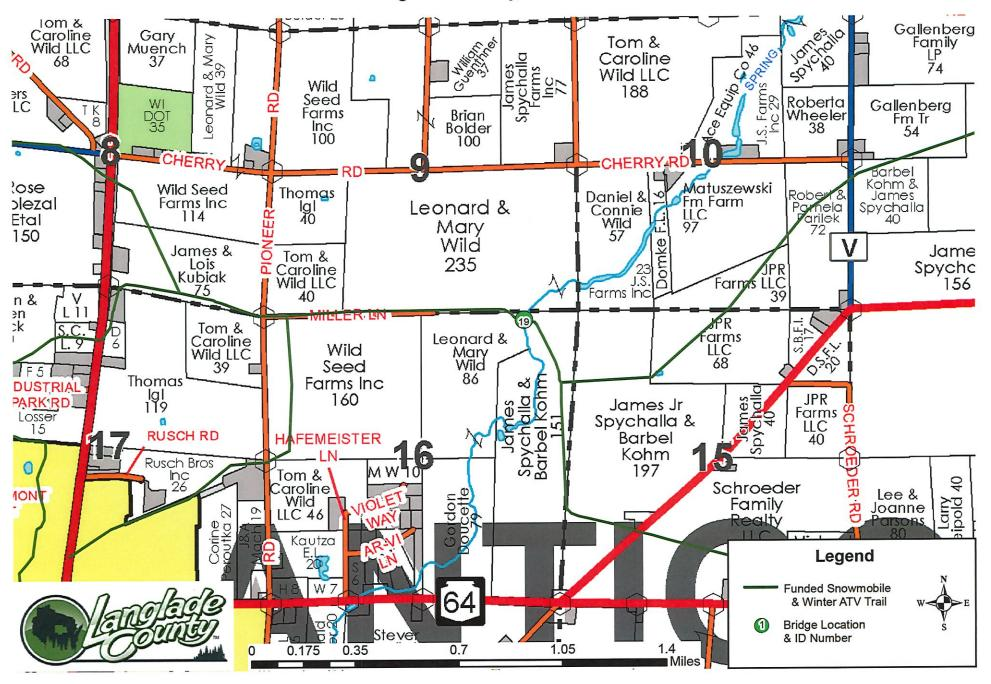
Bridge 19 Replacement Project

Langlade County, Wisconsin



Bridge 19 Replacement Project

Langlade County, Wisconsin



Cody Brauner

From:

Seidl, Jared W - DNR < Jared. Seidl@wisconsin.gov>

Sent:

Thursday, January 5, 2023 9:35 AM

To:

Cody Brauner

Subject:

External Email 3 snowmobile bridges

Good Morning Cody,

Per our discussion and review of the 3 permitted snowmobile bridges listed below, no additional DNR permitting is required to repair or replace these bridges with "in-kind" bridges of the same specifications as this is deemed maintenance to those existing, previously approved structures. Be sure to contact and obtain any required authorizations from the Langlade County zoning office. Please let me know if you need any further information or assistance.

#3-NC-1990-34-1018 #3-NC-1991-34-1070 #3-NC-1993-34-1031

Thanks,

We are committed to service excellence.

Visit our survey at http://dnr.wi.gov/customersurvey to evaluate how I did.

Jared Seidl

Water Management Specialist – Habitat & Outdoor Recreation Team Wisconsin Department of Natural Resources 473 Griffith Ave., Wisconsin Rapids, WI 54494 Phone: (920) 420-5960



jared.seidl@wisconsin.gov

CAUTION: This email originated from outside of our organization. Proceed with caution.