#13 Langlade Bridge 4 Replacement

State of Wisconsin Department of Natural Resources dnr.wi.gov

Signature of Authorized Official

Due Date: April 15

Motorized Recreation Grant Application

Date Prepared

For: (choose all that apply)

Form 8700-159 (R 04/22) Page 1 of 5

Notice: Completion of this form is required under Wisconsin Statutes 23.09(26) and 23.33. Failure to complete this form will result in denial of financial assistance. Personally identifiable information found on this form is not intended to be used for any other purpose. The Department of Natural Resources (DNR) may provide this information to requesters as required by Wisconsin's Public Records law {ss. 19.31 – 19.39, Wis. Stats.}.

nstructions: Applications may combine more than one source of fund				funds. The	y may	DNR Use Only							
be submitted for consideration of traditional ATV, UTV, Snowmobil Stewardship funding. Submit one copy of all forms and attachment				wmobile chments	and Moto	and Motorized Category				Number			
necessary attachments. Send applications to your Community Serv					ices Speci	alist.							
	licant Informatio	n						100 NAC 15-00					
Applicant / Organ	nization Name							ndividual other tha	an autho	rized in	dividual to act		
	ty Forestry Depa					on behalf					e as applicant.		
Individual Authori	ized to Act on Beh	nalf of Ap	plicant	per Reso	lution			Name (Name to A	Appear o	n Chec	ck)		
Al Murray						Langlade County Treasurer							
Title						Title							
Forest Adminis	trator					Treasurer							
Address						Address							
1633 Neva Roa	d					1633 Ne	va Raod				<u> </u>		
City			State	ZIP Cod	е	City				State	ZIP Code		
Antigo			WI		54409					WI	54409		
Telephone Numb	er		Email .	Address									
(715) 627-6300				ay@co.		e.wi.us							
Section 2: Project Title	ect Information I	Required	l for al	l Project	s		Симмом	t Fundad Miles	Now M	iloo /if	annliachla)		
NO STOCKE STRUCTURE OF THE SECTION OF	D.: 1 #4 D -	1						t Funded Miles	INEW IV	iles (ii	applicable)		
	ty Bridge #4 Re	<u> </u>			0	1444	539.1	GPS Coordinate					
County		Townshi	p Rang	ge ⊙E	Section	n 1/4 1/4	1/4	Lat. 45.247					
Langlade		32 1	N 9		19	NE	NE	Long89.407581					
McCloud Creek in very poor con being used now	tion Summary ty proposes to re to on a major ease ndition. In addit to The pilings/at the bridge usable	t to west tion to th outments	conne ne decl have	ection to king the heaved a	Lincol capacit	n County ty of the b	County oridge is	 This bridge is under rated for 	30 yea	rs old oming	and the deck is generated		
snowmobile tra	be split 50% Sn ils open. They a n the Langlade (are open	to AT	Vs only	and on	ily when	le Coun the temp	ty Winter ATV perature is less t	trails o _l han 28	oen ter degree	n days after the ss. UTVs are		
I certify that a	all maintenance la	nd use a	greeme	nts are o	n file.								
Estimated Cost							idea D.			T. C.	E-though 10		
Maintenance	Acquisition	Insura	nce	Dev	/elopme	ent Br	idge Reh		ab.	lotai	Estimated Cost		
			I a sur Diant			DNR Use Only		008.00		\$144,608.00			
				Leave	siank –	DNK Use	Only		A SAN				
Applicant Certif	fication Authorized Officia					Official's	Title						
	Authorized Officia	ı				200000							
Al Murray							Admini		p				
	s authorized officia	20	y tnat, t	o tne bes	st of my	knowledge	e, the inf			ıs true	e and correct.		
al	mn							3/23	23				

Motorized Recreation Grant Application

Form 8700-159 (R 04/22)

Page 3 of 5

Appendix A – Required for	Briage i	Kenab	икері	ace	, ne	w, or r	<i>Reroute</i>	with New Di	lage	
⊠ Bridge Rehab/Replace	☐ Ne	w Bridg	je] Re	route w	ith new b	oridge		
County	Township	Range	⊙ E	Sect	tion	1/4 1/4	1/4	GPS Coordinate Lat. 45.247		
Langlade	32 N	9	$\bigcirc M$	1	9	NE	NE	Long89.407		
Water Body Name					Bridg	ge Name			County Inventor	ry Number
McCloud Creek							ounty #4		4	
Funded Trail Name or Number (SN	IARS if app	licable)			Has this bridge site ever received development or rehabilitation funds					
County Line					in the	e past?	O Yes		ear: \$	
Bridge is located on: Private	property						ulvert Siz			20
<u> </u>	property					A 1/2/2		ize <u>45'x12'</u>		
Landowner Where Bridge is Locate Jeffery Pahls	ed				Tele	phone N	umber	Length of T	rail Use Agreement	(5 year minimum)
A CONTRACT C	0,000	lbs.	Age of	Brid	ge	Bridge	e Materia			
	5,000	lbs.	31			Steel	with wo	ood deck		
Sponsoring Club Name	,,,,,,,,,,,,,,,,,,,,,,,,,,,,,,,,,,,,,,,	100.		CI	ub C	ontact	***************************************		Telephone Number	
Antigo Sno-Drifters				Ti	im G	rall			(715) 216-3	910
Do you have your trail bridges post	ted as to m	aximum	load?	W	hat is	s the max			ridges on the system	
	\circ	Yes (● No	1 -			nis bridge			
What is the weight of your puller &	drag/gradir	ng equi	pment?	12	2,000) lbs+ lv	Iidspan l	ioad		
25,000lbs										
What other recreational trail uses a	re planned	for this	bridge	?						
None.										
If there are other Recreational uses	s planned,	how mu	ich of tl	ne br	idge	cost will	be paid f	or by non-snown	nobile or non-ATV us	ers?
Yes No Have you contain	cted your lo	cal <u>DN</u>	R Wate	er Ma	anage	ement Sp	pecialist (WMS) regarding	a permit?	
Yes No Is a permit need	led? (Pleas	se prov	ide any	writt	en co	orrespon	dence fro	om WMS.)		
● Yes ○ No Have you contain	cted your C	ounty 2	Zoning	Dept	. rega	arding a	floodplair	n determination?		
Yes No Will an H & H (I										

Bridge Project Detailed Description

This bridges is approximately 30 years old and has deteriorating decking and the pilings have heaved. The weight rating of the existing bridge is to low for grooming equipment used by the club. Langlade County is proposing to replace the existing bridge with a 12'x45' bridge rated for 25,000 lbs to accommodate modern grooming equipment. This new structure would be expected to have a lifespan of more than 30 years. No chapter 30 permits are required for an in-kind replacement. A zoning permit will be required for work taking place within a floodplain. Cost estimates include permits, the bridge structure, removal of the existing bridge, installation of the new bridge and disposal of the old structure.

2. Labor

Motorized Recreation Grant Application

Form 8700-159 (R 04/22)

Page 4 of 5

Appendix A (continued)		
Summarize Costs in Appropriate Category	ories:	
	Bridge Structure	
	Quote 1	Quote 2
	Steel	SteelWooden
Bridge Dimensions:	45x12	45x12
Bridge Manufacturer: Wheeler Ir	nc.	Contech
Design Weight Load	25,000 lbs.	
Cost of Structure: 1. Engineering	\$	\$
2. Structure	\$104,380	\$ 50,000
Subtotal	\$ <u>104,380</u>	\$ 50,000
	Quote 1	Quote 2
•	Contractor or O Sponsor	Contractor or Sponsor
Installation Costs:	Estimate	Estimate
1. Engineering	\$	\$ 4,000
2. Site Preparation	\$	\$
3. Abutments	\$	\$ <u>15,000</u>
4. Pilings/Piers	\$ 26,760	\$
5. Approaches	\$	\$
6. Riprap	\$	\$
7. Labor	\$ 32,621	\$ <u>72,250</u>
8. Equipment Rental	\$	\$
9. Culverts	\$	\$
10. H & H Study	\$	\$
11. Wetland Delineation	\$	\$
12. Other Disposal existing Bridge	\$ <u>25,460</u>	\$ <u>1,500</u>
Subtota	al \$84,841	\$ <u>92,750</u>
Total Co	\$ <u>142,750</u>	
For the application grant, yo	ou must take the lowes	t of the two quotes.
Entire Deck and Railing Projects	○ Contractor	○ Sponsor ○ Club
Bridge Dimensions:		
Design Weight Load	Ibs.	
1. Materials	\$	

Total \$_____

State of Wisconsin Department of Natural Resources PO Box 7921, Madison WI 53707-7921 dnr.wi.gov

Recreation Grant Project Cost Estimate Worksheet

Form 8700-014 (R 04/22)

Page 1 of 2

For use with Recreation Grant Application Forms

Project Name:		Prepared By:	Date	
Bridge # 4 Rep	lacment	Cody Brauner	03/23/2023	
County	Project Applicant:	Landowner Name	O Public	
Langlade	Langlade County	Robert Samolinski	Private	

\downarrow	DEVELOPMENT PROJECT ITEMS List by individual item or break down by Use Areas (See Item List On Back Of This Form)	Quantity	Unit of Measure	Component Costs	Estimated Total Item Cost
F	Administration (Permitting/bidding/project oversight)	30	hrs	\$50.00	1,500.00
C	Floodplain Permit	1	each	\$150.00	150.00
С	Signs/posts	8	each	\$6.00	48.00
F	Equipment Use (Truck, ATV/Snowmobile and Trailer)	10	hrs	\$16.00	160.00
С					
					×

NOTE:

- For development projects, contingency and indirect costs are <u>not</u> eligible expenses.
- For acquisition projects, complete the Acquisition Project Cost Estimate Section of this form.

Bridge # 4

Sno-Drifter Trails


Town of Vilas, Langlade County

T32N R9E Section 19

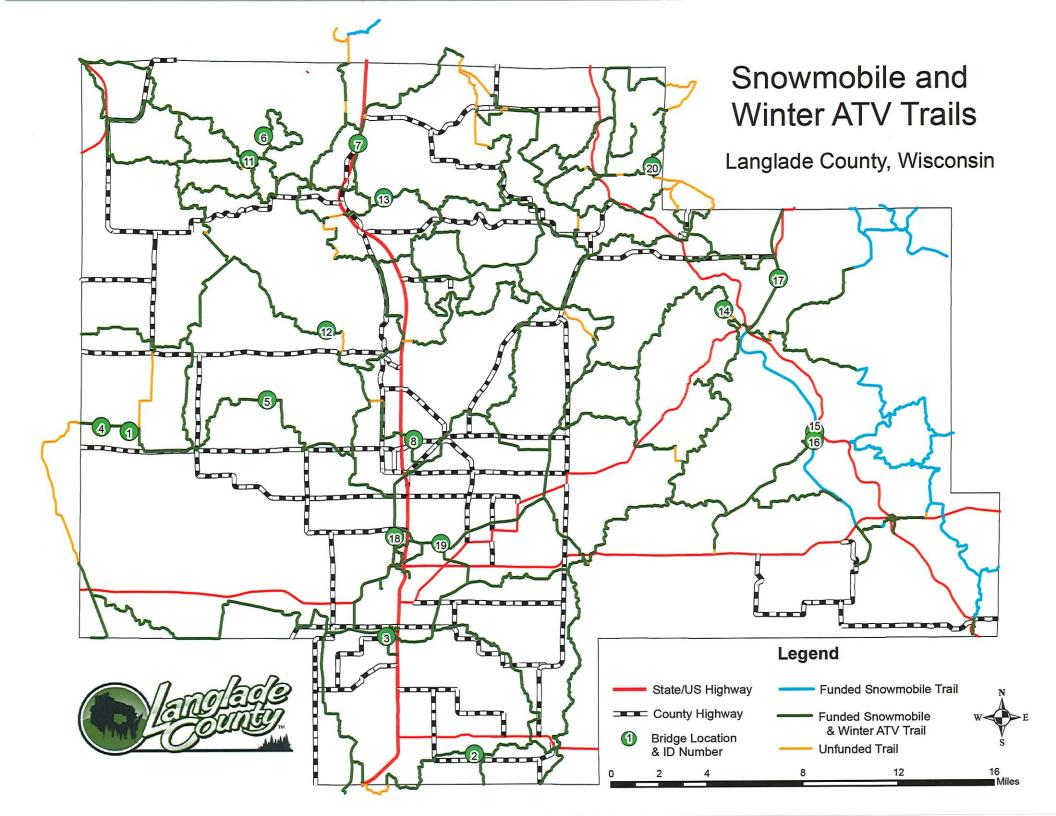


Bridge Deck Looing West

Bridge Deck Looking East

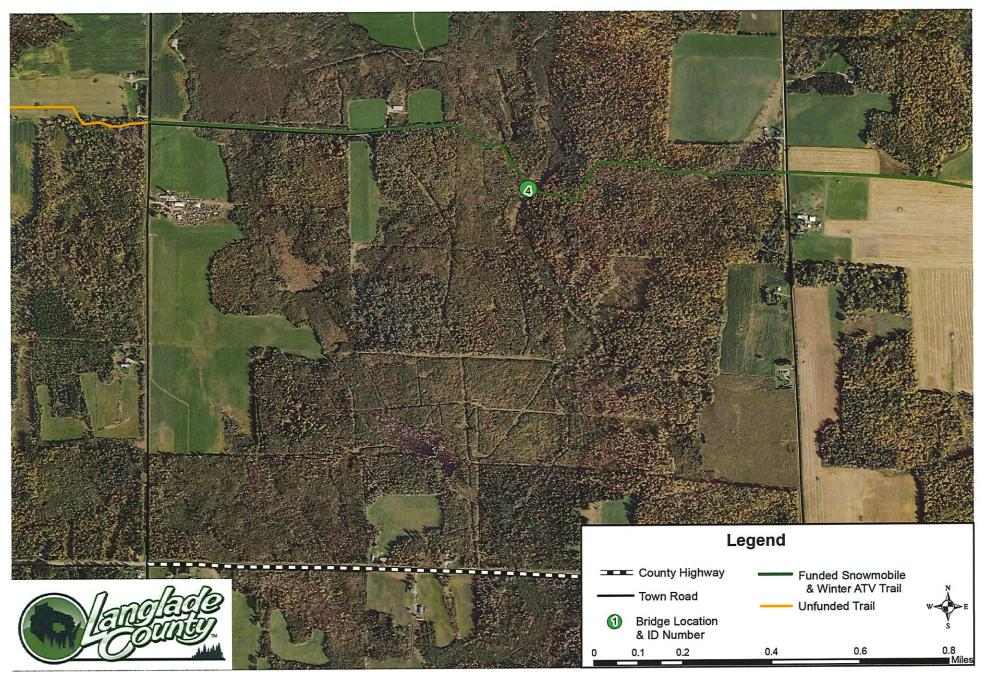


West Abutment



Bridge 4 Replacement Project

Langlade County, Wisconsin



Langlade County Bridge 4 Replacement Wetlands





Filled/drained wetland

Filled Points

Filled Areas

Wetland Class Areas

Wetland Class Areas Wetland Class Points Dammed pond Excavated pond

Legend

Wetland Class Areas Wetland Class Points Dammed pond Excavated pond Filled/drained wetland Wetland too small to delineate Filled excavated pond

> Wetland too small to delineate Filled excavated pond

Filled Points

Wetland Class Areas

Filled Areas

Wetland Identifications and Confirmations

Municipality

State Boundaries

County Boundaries

Major Roads

Interstate Highway

State Highway

US Highway

County and Local Roads

County HWY

Local Road

Railroads

Tribal Lands

0.25 0.5 Miles 0 0.5

NAD_1983_HARN_Wisconsin_TM

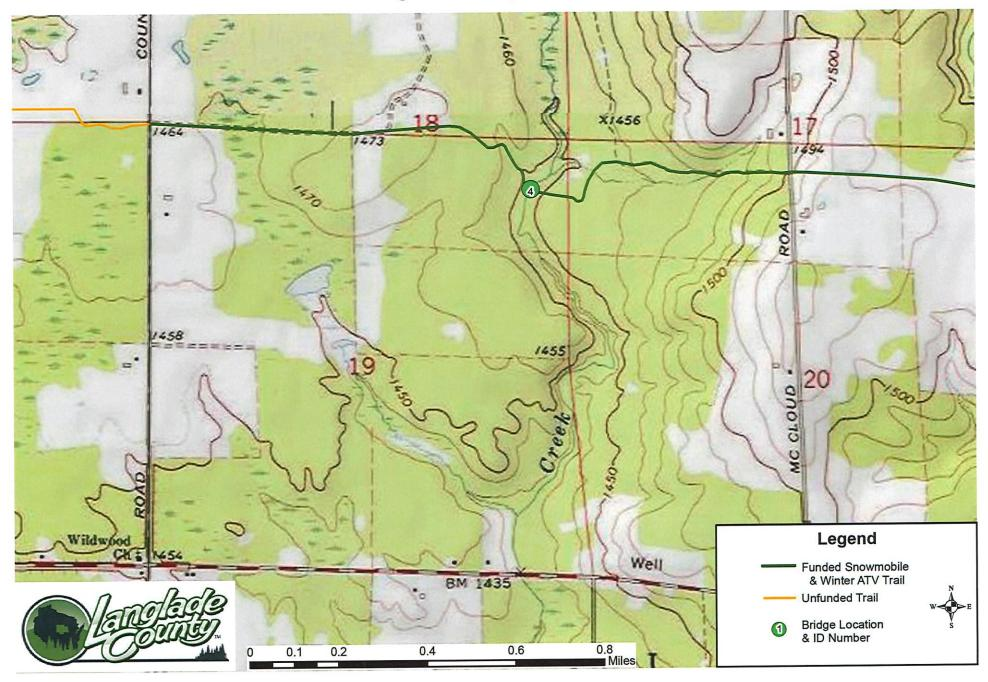
1: 15,840

DISCLAIMER: The information shown on these maps has been obtained from various sources, and are of varying age, reliability and resolution. These maps are not intended to be used for navigation, nor are these maps an authoritative source of information about legal land ownership or public access. No warranty, expressed or implied, is made regarding accuracy, applicability for a particular use, completeness, or legality of the information depicted on this map. For more information, see the DNR Legal Notices web page: http://dnr.wi.gov/legal/

Notes

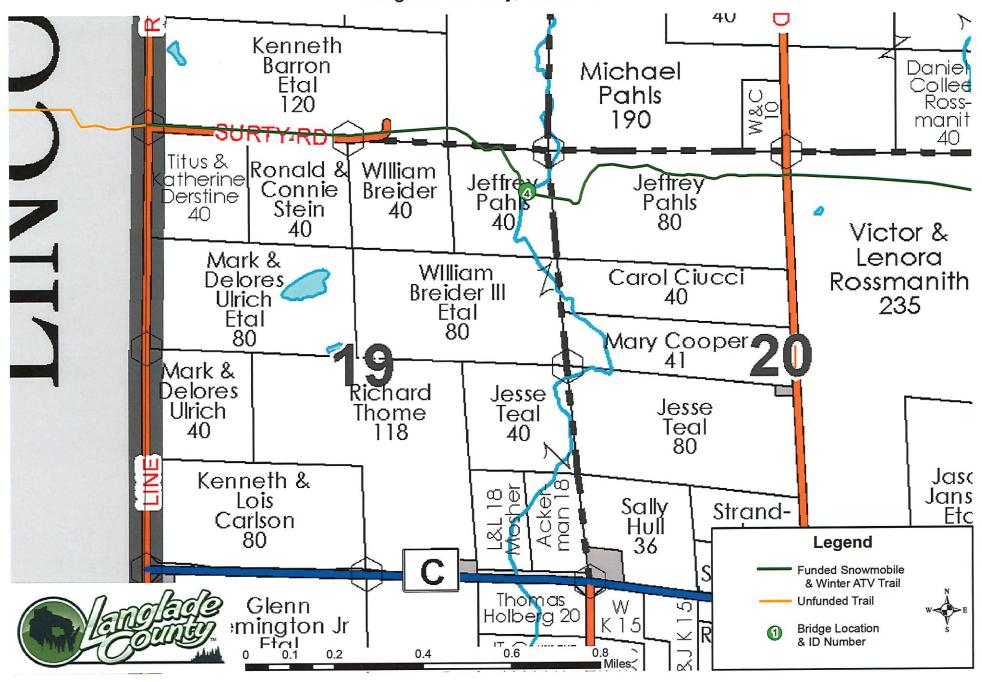
Bridge 4 Replacement Project

Langlade County, Wisconsin



Bridge 4 Replacement Project

Langlade County, Wisconsin



Cody Brauner

From:

Seidl, Jared W - DNR < Jared. Seidl@wisconsin.gov>

Sent:

Thursday, January 5, 2023 9:35 AM

To:

Cody Brauner

Subject:

External Email 3 snowmobile bridges

Good Morning Cody,

Per our discussion and review of the 3 permitted snowmobile bridges listed below, no additional DNR permitting is required to repair or replace these bridges with "in-kind" bridges of the same specifications as this is deemed maintenance to those existing, previously approved structures. Be sure to contact and obtain any required authorizations from the Langlade County zoning office. Please let me know if you need any further information or assistance.

#3-NC-1990-34-1018 #3-NC-1991-34-1070 #3-NC-1993-34-1031

Thanks,

We are committed to service excellence.

Visit our survey at http://dnr.wi.gov/customersurvey to evaluate how I did.

Jared Seidl

Water Management Specialist – Habitat & Outdoor Recreation Team Wisconsin Department of Natural Resources
473 Griffith Ave., Wisconsin Rapids, WI 54494

Phone: (920) 420-5960 jared.seidl@wisconsin.gov



CAUTION: This email originated from outside of our organization. Proceed with caution.