#11 Vilas Whiskey Trail Rehab

Signature of Authorized Official

State of Wisconsin Motorized Recreation Grant Application Department of Natural Resources For: (choose all that apply) Form 8700-159 (R 12/18) dnr.wi.gov Page 1 of 5 Due Date: April 15 ☐ Snowmobile Trail Aid ☐ Motorized Stewardship - 20% County match required Notice: Completion of this form is required under Wisconsin Statutes 23.09(26) and 23.33. Failure to complete this form will result in denial of financial assistance. Personally identifiable information found on this form is not intended to be used for any other purpose. The Department of Natural Resources (DNR) may provide this information to requesters as required by Wisconsin's Open Records law (ss. 19.31 – 19.39, Wis. Stats.). **DNR Use Only** Instructions: Applications may combine more than one source of funds. They may be submitted for consideration of traditional ATV, UTV, Snowmobile and Motorized Number Category Stewardship funding. Submit one copy of all forms and attachments. See Page 2 for necessary attachments. Send applications to your Community Services Specialist. Section 1: Applicant Information Applicant / Organization Name Check Recipient: Individual other than authorized individual to act on behalf of the applicant. Select if the same as applicant. Vilas County Parks and Recreation Individual Authorized to Act on Behalf of Applicant per Resolution Check Recipient Name (Name to Appear on Check) Todd Bierman Title Title Park and Recreation Supervisor Address Address 330 Court Street City City ZIP Code State ZIP Code State Eagle River WI 54521 Telephone Number **Email Address** (715) 479-5160 tobier@vilascountywi.gov Section 2: Project Information Required for all Projects **Project Title Current Funded Miles** New Miles (if applicable) Whiskey Trail Rehab 35.8 County GPS Coordinates: Township Range Section 1/4 1/4 1/4 ●E Lat. OW Vilas 10 32 41 N Long. **Project Description Summary** Vilas County is proposing to Rehab 3.2 miles of funded Summer ATV/UTV Trail know as the Whiskey Trail. On this Trail, there are several areas of blow sand pockets and several deep holes that fill up with water. The purpose of rehabbing this is to make a safer and more maintainable trail. Sand pockets will be packed with breaker run and topped with 6" of gravel. Holes will be filled with pit run, breaker run and topped with 6" of gravel also. There will be 2 culverts installed in the trail on a portion to allow spring run off waters or, if the creek gets plugged up by beavers again, a place for water to flow to keep the trail from being submerged or washed out. There will be one DOT approved asphalt apron where the trail meets the pavement on Torch Lake Rd. This trail is maintained by the Landover ATV Club. I certify that all maintenance land use agreements are on file. **Estimated Cost** Maintenance Acquisition Development Bridge Rehab. Trail Rehab. Total Estimated Cost Insurance Leave Blank - DNR Use Only Applicant Certification Printed Name of Authorized Official Official's Title **Todd Bierman** Vilas County Parks and Recreation Supervisor As the applicant's authorized official, I certify that, to the best of my knowledge, the information in this application is true and correct.

Motorized Recreation Grant Application

Form 8700-159 (R 12/18)

Page 5 of 5

Appendix B –	Required for	Trail/Qua	alified	Trou	ute Rel	nab, Re	route,	or De	velop	ment		
⊠ Trail Reha				☐ New Trail			☐ Trail Reroute (Mandatory or Discretion				etionary)	
County		Township	Range	⊙ E	Section	1/4 1/4	1/4	GPS (Coordii	nates:		
Vilas		41 N	10	OM	32			Lon				
Funded Trail Name or Number (SNARS if applicable) Has this trail ever received development or rehabilitation funds in the												
Vilas County Trail 3 past? Yes No Year: \$\$												
Trail is located on: Length of Easement or Landowner Use Agreement Expiration Date												
Private property Public property Perpetual years												
Landowner Where Trail is Located Telephone Number												
Vilas County/Will/Seidl (715) 891-0699												
What other recrea	tional trail uses a	are planned	for this	trail?								
This currently a	funded snowm	obile trail.										
If there are other F	Recreational use	s planned, h	now mu	ch of th	he trail de	evelopme	ent/rehat	o. cost w	vill be p	aid for b	by other users	?
How many miles would be affected if this project is not funded? Will this result in closure of a trail?												
0 Yes ● No												
Is this a critical section to the overall trail system? Is there a reasonable alternative?												
Yes No No												
Does any section of this trail will this bridge require rehabilitation now contain a bridge? Will this bridge require rehabilitation now or in the next few years? What is the weight of your puller grading equipment?					ouller & drag/							
contain a bridge?	Yes ()	No or in	the nex	xt few	years?	\bigcirc	Yes () No	gradin	ig equip		
	<u> </u>										22,000	lbs.
Yes No Have you contacted your local <u>DNR Water Management Specialist (WMS)</u> regarding a permit?												
	Is a permit needed? (Please provide any written correspondence from WMS.)											
Yes No	Will this project be located near or cross any intermittent or perennial waterway? Surface Water Data Viewer											
Yes	Will this project be located near or cross any wetland?											
	Yes No Will this project involve land disturbance – including clearing and grubbing – of 1 acre or more of land? (Less than 4/10th mile for a typical trail) DNR Storm Water Contact List											

Trail Project Detailed Description

Vilas County is proposing to Rehab 3.2 miles of funded Summer ATV/UTV Trail know as the Whiskey Trail. On this Trail, there are several areas of blow sand pockets and several deep holes that fill up with water. The purpose of rehabbing this is to make a safer and more maintainable trail. Sand pockets will be packed with breaker run and topped with 6" of gravel. Holes will be filled with pit run, breaker run and topped with 6" of gravel also. There will be 2 culverts installed in the trail on a portion to allow spring run off waters or, if the creek gets plugged up by beavers again, a place for water to flow to keep the trail from being submerged or washed out. There will be one DOT approved asphalt apron where the trail meets the pavement on Torch Lake Rd. This trail is maintained by the Landover ATV Club.

State of Wisconsin Department of Natural Resources PO Box 7921, Madison WI 53707-7921 dnr.wi.gov

Recreation Grant Project Cost Estimate Worksheet

Form 8700-014 (R 07/14)

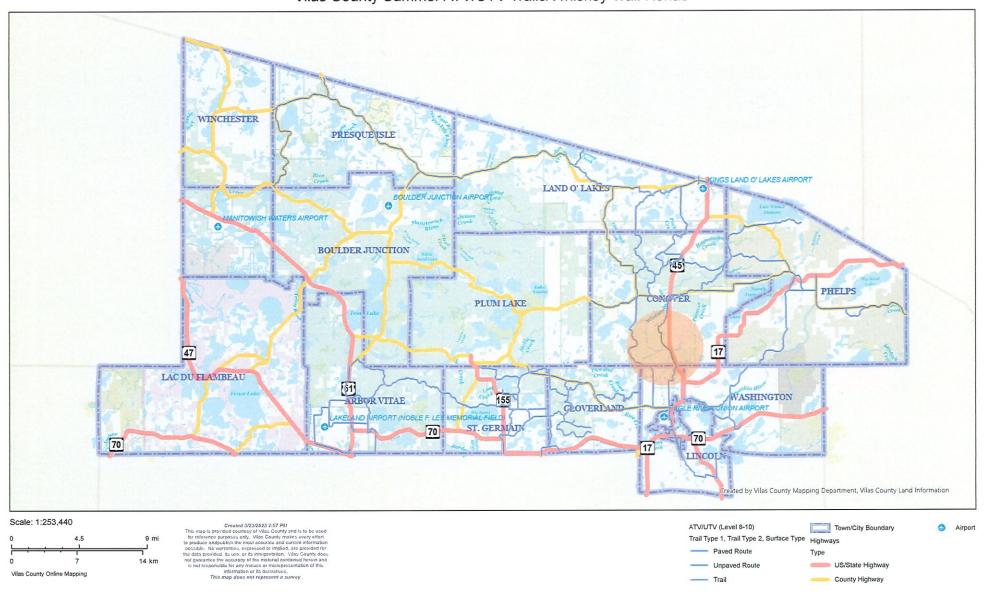
Page 1 of 2

For use with Recreation Grant Application Forms

Project Name:		Prepared By:	Date
Whiskey Trail Rehab		Todd Bierman	03/23/2023
County	Project Applicant:	Landowner Name	Public
Vilas	Vilas County Parks and Recreation	Vilas County/Will/Seidl	O Private

-	Indicate - (C) Contract , (F) Force Acct., (D) Donated DEVELOPMENT PROJECT ITEMS				
\downarrow	List by individual item or break down by Use Areas (See Item List On Back Of This Form)	Quantity	Unit of Measure	Component Costs	Estimated Total Item Cost
(C)	Pit Run	150	cuyd	\$28.65	\$4,297.50
(C)	Breaker Run	830	cuyd	\$58.26	\$48,355.80
(C)	Road Gravel	1,580	cuyd	\$50.45	\$79,711.00
(C)	1' Stone	12	cuyd	\$38.50	\$462.00
(C)	18'x18" Culvert	2	each	\$325.00	\$650.00
(C)	Dump Truck	15	hrs	\$85.16	\$1,277.40
(C)	Off-road Dump Truck	9	hrs	\$139.60	\$1,256.40
(C)	Dozer	15	hrs	\$123.35	\$1,850.25
(C)	Excavator	7	hrs	\$155.00	\$1,085.00
(C)	Loader	12	hrs	\$57.65	\$691.80
(C)	Compactor	12	hrs	\$60.75	\$729.00
(C)	Grader	10	hrs	\$84.25	\$842.50
(C)	Sid Steer	14	hrs	\$45.85	\$641.90
(C) W	Wisconsin DOT Asphalt apron	1	each	\$4,000.00	\$4,000.00
				2	
					9
				TOTAL\$	\$145,850.55

Vilas County Summer ATV/UTV Trails/Whiskey Trail Rehab

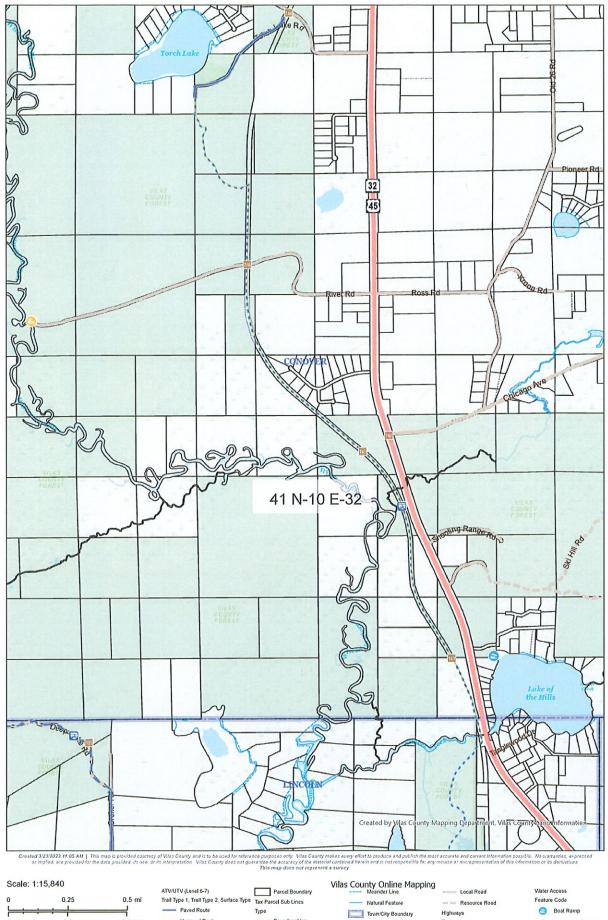


Whiskey Trail Rehab Aerial

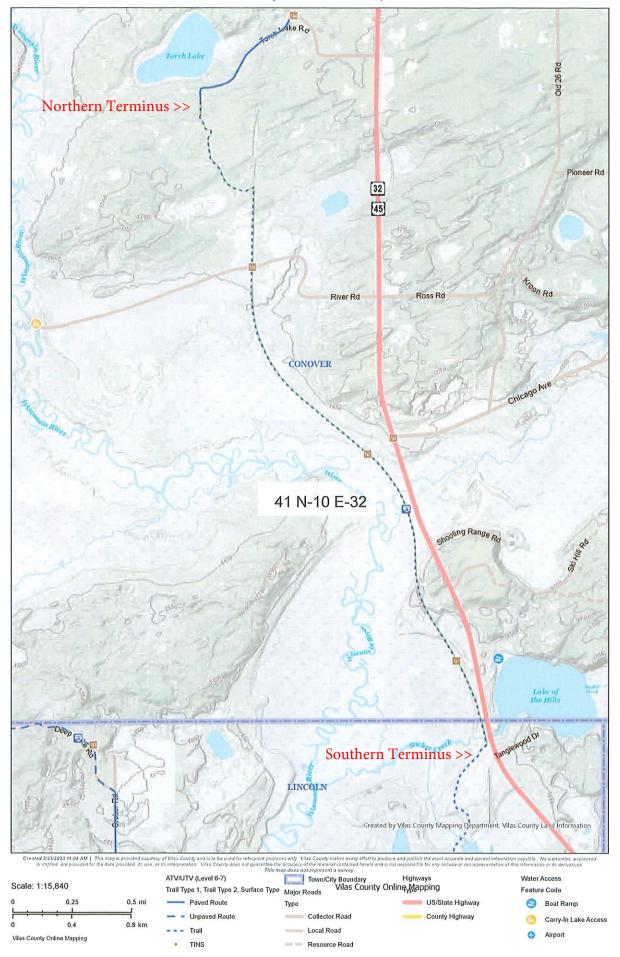


Scale: 1:15,840 Vilas County Online Mapping ATV/UTV (Level 6-7) Parcel Boundary
Trail Type 1, Trail Type 2, Surface Type Tax Parcel Sub Lines ATV/UTV (Level 6-7) Local Road 0.5 mi Feature Code --- Natural Feature Resource Road - Paved Route 6 Boat Ramp Town/City Boundary Highways Carry-In Lake Access 0.4 0.8 km Major Roads ---- Right of Way Line US/State Highway Vilas County Online Mapping

Whiskey Trail Rehab Plat

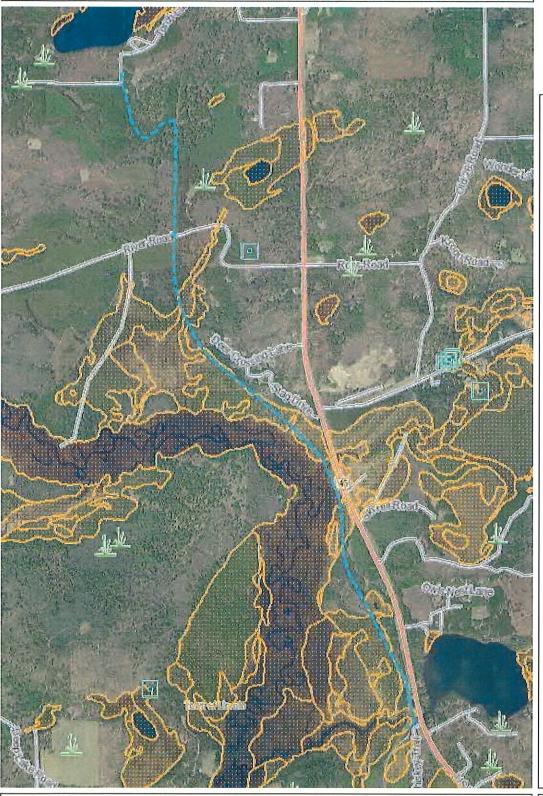








Whiskey Trail Wetland





Legend

Wetland Class Areas Wetland Class Points

Dammed pond

Excavated pond

Filled/drained wetland

Wetland too small to delineate

Filled excavated pond

Filled Points

Wetland Class Areas

Filled Areas

Wetland Class Areas Wetland Class Points

Dammed pond

Excavated pond

Filled/drained wetland

Wetland too small to delineate

Filled excavated pond

Filled Points

Wetland Class Areas

Filled Areas

Wetland Identifications and Confirmations

Municipality

State Boundaries

County Boundaries

Major Roads

Interstate Highway

State Highway

US Highway

County and Local Roads

County HWY

Local Road

Railroads

Tribal Lands

NAD_1983_HARN_Wisconsin_TM

0.7

DISCLAIMER: The information shown on these maps has been obtained from various sources, and are of varying age, reliability and resolution. These maps are not intended to be used for navigation, nor are these maps an authoritative source of information about legal land ownership or public access. No warranty, expressed or implied, is made regarding accuracy, applicability for a particular use, completeness, or legality of the information depicted on this map. For more information, see the DNR Legal Notices web page: http://dnr.wi.gov/legal/

0.37

0.7 Miles

1:23,760

0

Notes















