#### #11 Sawyer Trail 77 Rehab (Telemark to Intersection 37)

State of Wisconsin Motorized Recreation Grant Application Department of Natural Resources For: (choose all that apply) Form 8700-159 (R 02/2024) dnr.wi.gov Page 1 of 5 Due Date: April 15 ☐ Snowmobile Trail Aid Notice: Completion of this form is required under Wisconsin Statutes 23.09(26) and 23.33. Failure to complete this form will result in denial of financial assistance. Personally identifiable information found on this form is not intended to be used for any other purpose. The Department of Natural Resources (DNR) may provide this information to requesters as required by Wisconsin's Public Records law (ss. 19.31 – 19.39, Wis. Stats.). **DNR Use Only** Instructions: Applications may combine more than one source of funds. They may be submitted for consideration of traditional ATV, UTV, Snowmobile and Motorized Number Category Stewardship funding. Submit one copy of all forms and attachments. See Page 2 for necessary attachments. Send applications to your Community Services Specialist. Section 1: Applicant Information Applicant / Organization Name Check Recipient: Individual other than authorized individual to act on behalf of the applicant. Select if the same as applicant. Sawyer County Forestry Department Individual Authorized to Act on Behalf of Applicant per Resolution Check Recipient Name (Name to Appear on Check) Greg Peterson Title Title Forest Administrator Address Address 10610 Main Street, Suite 100 ZIP Code City State City State ZIP Code Hayward WI 54843 Telephone Number Email Address (715) 634-4846 greg.peterson@sawyercountygov.org Section 2: Project Information Required for all Projects **Project Title Current Funded Miles** New Miles (if applicable) Trail 77 Rehab Telemark Rd. - Intersection 37 2.13 **GPS** Coordinates: Township Range County Section 1/4 1/4 1/4 OE Lat. 42 N 7 W Sawyer Long. **Project Description Summary** This application is for rehabilitation of 2.13 miles of summer ATV Trail 77 from Telemark Road to Intersection 37. This portion of the trail currently has poor quality material on it and has poor drainage. There are also several hills that will need diversions and shaping to prevent continual washouts. This section of trail will have four inches of gravel 10 feet wide placed down and crowned. I certify that all maintenance land use agreements are on file. **Estimated Cost** Maintenance Acquisition Insurance Development Bridge Rehab. Trail Rehab. **Total Estimated Cost** \$47,950.00 \$47,950.00 Leave Blank - DNR Use Only **Applicant Certification** Printed Name of Authorized Official Official's Title Greg Peterson Forest Administrator As the applicant's authorized official, I certify that, to the best of my knowledge, the information in this application is true and correct.

Signature Authorized Official

#### **Motorized Recreation Grant Application**

Form 8700-159 (R 02/2024)

Page 5 of 5

Appendix B –	Required for	or Trail/Quali	fied Trou	ute Rel	nab, Re	eroute,	or Deve	lopment	
⊠ Trail Reha	ab 🔲	Qualified Trou	te 🗌	New T	rail	☐ Tr	ail Rerou	te (Mandai	tory or Discretionary)
County		Township Ra	OE	Section	1/4 1/4	1/4	GPS Co Lat.	ordinates:	
Sawyer		42 N	7 <b>⊙</b> W				Long.		
Funded Trail Name or Number (SNARS if applicable)  Has this trail ever received development or rehabilitation funds in the past?  Page 1979  Pa									
Trail 77				1.		O Ye	~		<u> </u>
Trail is located on:	_		Length	of Easer	nent or L	andowne.	er Use Agr	eement	Expiration Date
O Private pro		ublic property						years	
Landowner Where	Trail is Locate	ed					Telephon	e Number	
Sawyer County						·····			
What other recrea	tional trail uses	s are planned for	this trail?						
This is a dual funded snowmobile/ATV trail.  If there are other Recreational uses planned, how much of the trail development/rehab. cost will be paid for by other users?									
None									
How many miles v	vould be affect	ed if this project	is not funde	ed?	Will this r	esult in c	losure of a	_	· •
	2	.13						O Y	′es   No
Is this a critical se	ction to the ove	erall trail system	? Is the	re a reas	sonable a	alternative	э?		
		Yes	No						
Does any section contain a bridge?			s bridge red e next few		_	_		/hat is the w rading equip	reight of your puller & drag/ oment?
									lbs.
Yes  No	Have you cor	ntacted your loca	I DNR Wat	er Mana	gement S	Specialist	(WMS) re	garding a p	ermit?
O Yes   No	Is a permit needed? (Please provide any written correspondence from WMS.)								
Yes No	No Will this project be located near or cross any intermittent or perennial waterway? <u>Surface Water Data Viewer</u>								
Yes No	No Will this project be located near or cross any wetland?								
Yes  No	No Will this project involve land disturbance – including clearing and grubbing – of 1 acre or more of land?  (Less than 4/10th mile for a typical trail) DNR Storm Water Contact List								

#### **Trail Project Detailed Description**

This application is for rehabilitation of 2.13 miles of summer ATV Trail 77 from Telemark Road to Intersection 37. This portion of the trail currently has poor quality material on it and has poor drainage. There are also several hills that will need diversions and shaping to prevent continual washouts. This section of trail will have four inches of gravel 10 feet wide placed down and crowned.

State of Wisconsin Department of Natural Resources PO Box 7921, Madison WI 53707-7921 dnr.wi.gov

#### **Recreation Grant Project Cost Estimate Worksheet**

Form 8700-014 (R 02/23)

Page 1 of 2

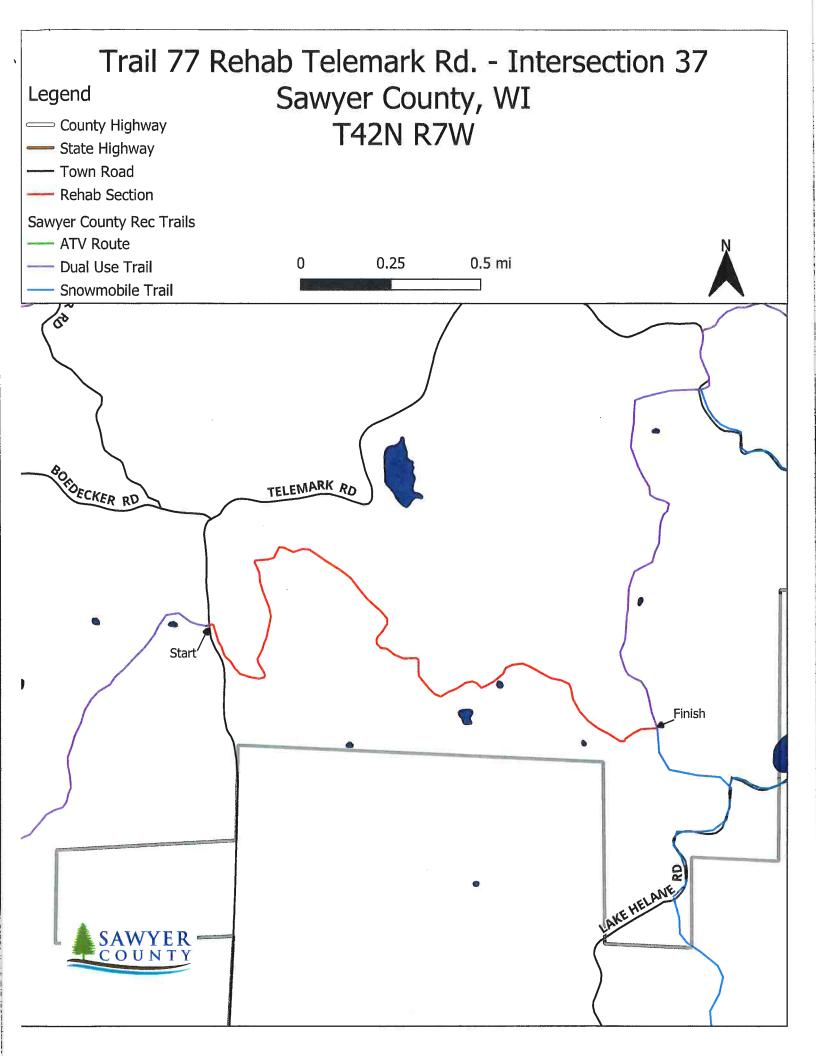
For use with Recreation Grant Application Forms

Project Name:		Prepared By:	Date 04/02/2024	
Trail 77 Rehab	Telemark Rd Intersection 37	Kyle Cummings		
County	Project Applicant:	Landowner Name	Public	
Sawyer	Sawyer County Forestry Department	Sawyer County	○ Private	

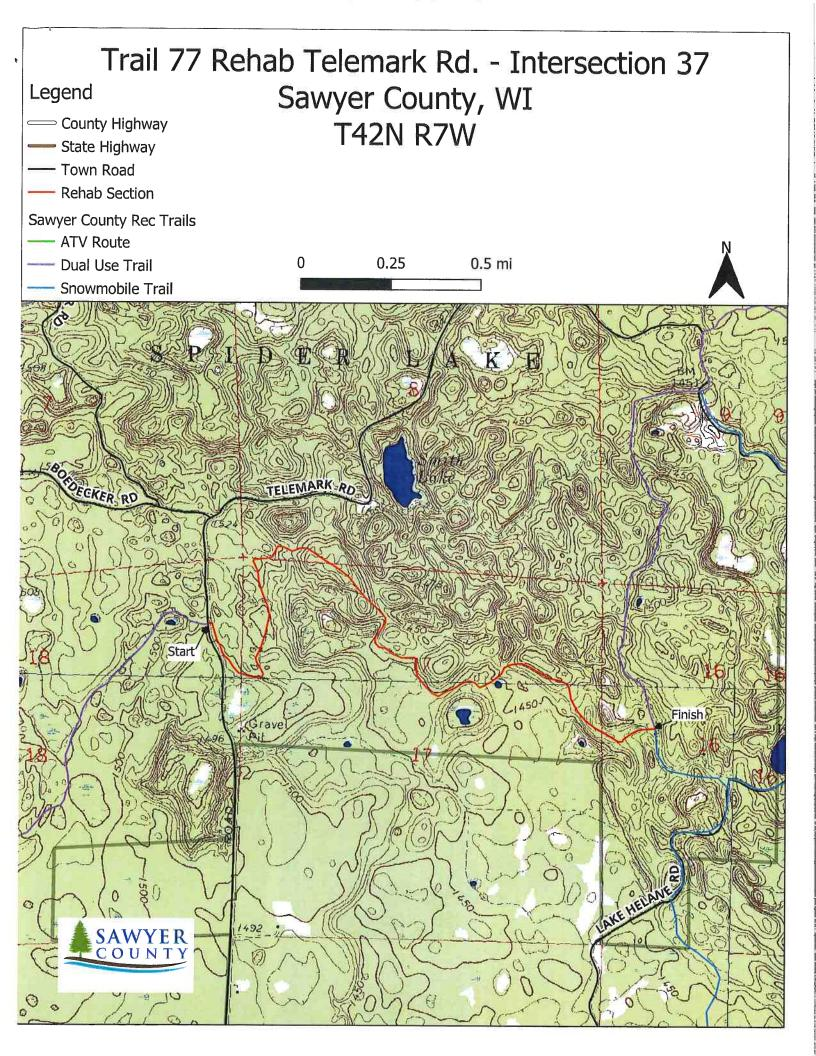
SHILL	Indicate - (C) Contract , (F) Force Acct., (D) Donated							
ļ	DEVELOPMENT PROJECT ITEMS  List by individual item or break down by Use Areas  (See Item List On Back Of This Form)	Quantity	Unit of Measure	Component Costs	Estimated Total Item Cost			
С	Surfacing 3/4" gravel (\$26.00/yard)	1,400	yards	\$26.00	36,400.00			
С	Grading (\$5,500/mile)	2.1	miles	\$5,500.00	11,550.00			
	3.440.0.460.440.600							
				<u>.</u>				
		-						
			4 7					
		+		<u> </u>	, , , , , , , , , , , , , , , , , , ,			
			1					
					**************************************			
			<u> </u>					
	<u> </u>			TOTAL \$	\$47,050,00			

#### NOTE:

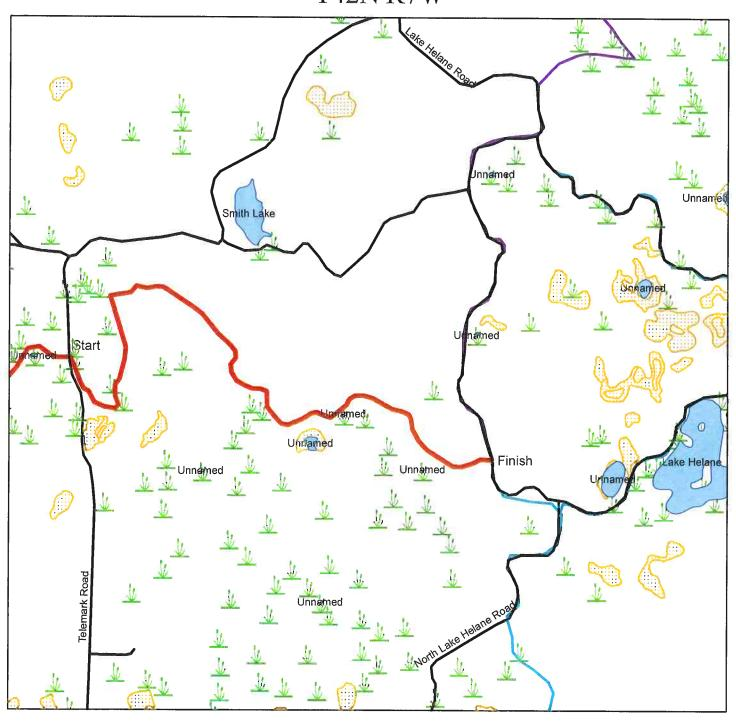
- For development projects, contingency and indirect costs are not eligible expenses.
- For acquisition projects, complete the Acquisition Project Cost Estimate Section of this form.




# Trail 77 Rehab Telemark Rd. - Intersection 37 Legend Sawyer County, WI — County Highway **T42N R7W** State Highway Town Road Rehab Section Sawyer County Rec Trails ATV Route 0 0.25 0.5 mi **Dual Use Trail** Snowmobile Trail EQUIEUE (ID TELEMARIS (D) Start Finish SAWYER COUNTY



## Trail 77 Rehab Telemark - Intersection 37 Sawyer County, WI T42N R7W



### Legend



Wetland Class Areas

**Area North Realty** 

P.O. Box 747 • 15453 W. County Road B • Hayward, WI 54843 Office: 800-344-2300 • 715-634-3522 • Fax: 715-634-5949

J. Spencer Wiley Owner / Broker Jim Gajewski Ty Wiley Cathy LaReau Elliott Hough Darcie Sudenga Cathy Helm

Email: anr@cheqnet.net • Website: www.areanorthrealty.com



