#10 Langlade CTH H Rec Wing

State of Wisconsin Department of Natural Resources dnr.wi.gov

Signature of Authorized Official

Due Date: April 15

Motorized Recreation Grant Application

For: (choose all that apply)

Form 8700-159 (R 04/22)

Page 1 of 5

Notice: Completion of this form is required under Wisconsin Statutes 23.09(26) and 23.33. Failure to complete this form will result in denial of financial assistance. Personally identifiable information found on this form is not intended to be used for any other purpose. The Department of Natural Resources (DNR) may provide this information to requesters as required by Wisconsin's Public Records law {ss. 19.31 – 19.39, Wis. Stats.}

Natural Resources (DNR) may provide Instructions: Applications may co			5. 7	9. *		1	3 T UDIIC T		ONR Use		5.55, Wis. Otats.
be submitted for consideration of tra Stewardship funding. Submit one on necessary attachments. Send appli	′, Snov d attac	vmobile a hments.	and Motor See Page	ized e 2 for	Category			Comy	Number		
Section 1: Applicant Information	n					STATE OF		9.3	CHA	*	、
Applicant / Organization Name								10-22-2			dividual to act
Langlade County Forestry Depa		on behalf of the applicant. Select if the same as applicant.									
Individual Authorized to Act on Beh		Check Recipient Name (Name to Appear on Check)									
Al Murray		Langlade County Treasurer									
Title	IT.	itle									
Forest Administrator					reasure	•					
Address				I ^A	ddress						
1633 Neva Road					633 Nev	/a Raod					
City		State ZIP Code			City					State	ZIP Code
Antigo		WI 54409			Antigo				WI	54409	
Telephone Number		Email Ad	dress								
(715) 627-6300		amurray	@co.1	anglade	.wi.us						
Section 2: Project Information I	Required	for all P	roject	S						46	A SERVICE OF THE SERV
Project Title CTH H Rec wing						Current	t Funded	Miles	New M	iles (if	applicable)
County	Township	Range	⊙ E	Section	1/4 1/4	1/4	GPS Co	ordinate 45.417			
Langlade	34 N	9	\bigcirc W	19	SE	NE	Long89.40214				
Project Description Summary The County Hwy H bridge that 2023. This bridge has been use an effort to provide a safer cross traffic. This segment of trail is The replacement of the highway Prairie River that will greatly in be completed as part of the high Langlade County winter ATV to degrees. I certify that all maintenance land	d as a sno sing, we heavily to bridge of nprove sa tway pro rails open	owmobi propose used in t creates a afety and ject. Th n 10 day	le cros to add h Parr very d the e e antice s after	ssing for darected a recression area. cost effect experience in a recrease area. The recrease area area area area area area area	ective we ce of the lifespan	ears to any to ge riders. of the nails open	cross the new be t a perm All permew bridgen and on	e Prairie oridge th anent sr mitting a ge will b	River of at will now modern H& great the ten	on the allow bile cr zH stu er than	roadway. In for two way ossing on the dy costs will 180 years.
Estimated Cost	na acc ag	reement	o are e	it illo:		AT 1500	100				
Maintenance Acquisition	Insuran	ce	Dev	relopmen	t Bri	dge Reh	ab. T	rail Reha	ab.		Estimated Cost 5,750.00
		L	eave E	Blank – D	NR Use	Only					
										\$77	,875.00
Applicant Certification		HANGE TO	N WAS					PER SE		MAN TO	
Printed Name of Authorized Officia	l				Official's Title						
Al Murray					Forest .	Adminis	strator				
As the applicant's authorized officia	al, I certify	that, to t	he bes	t of my k	nowledge	e, the info	ormation	in this ap	plication	n is tru	e and correct.

Motorized Recreation Grant Application

Form 8700-159 (R 04/22)

Page 3 of 5

Appendix A – Required for	bridge Rena	in/Kebi	ace, iv	ew, or r	reroute	with new bi	nuge			
☐ Bridge Rehab/Replace	R	Reroute with new bridge								
County	Township Rang	e © E	Section	1/4 1/4	1/4	GPS Coordinate Lat. 45.417				
Langlade	34 N 9	Ow	19	SE	NE	Long89.402				
Water Body Name			Brid	Bridge Name County Inventory N						
Prairie River			СТ	CTH Rec Wing NA						
Funded Trail Name or Number (SN	IARS if applicabl	<u>e)</u>	3.5	Has this bridge site ever received development or rehabilitation funds						
12			lin t	in the past? Yes No Year: \$\$						
Bridge is located on: O Private	property		Old	Old Bridge/Culvert Size						
	property			New Bridge/Culvert Size						
Landowner Where Bridge is Locate	ed		Tel	Telephone Number Length of Trail Use Agreement (5 year minimum						
Langlade County			,	15) 627-6		Continuous				
Current maximum load	lbs.	Age of	Bridge	Bridge	e Materia	al .				
Proposed maximum load	lbs.			Concrete						
Sponsoring Club Name		Contact			Telephone Number					
Sno-Devils		Fred Schauer (715) 275-4051								
Do you have your trail bridges pos				What is the maximum load of the other bridges on the system if groomed with this bridge?						
	○ Yes	● No	10	16,000lbs						
What is the weight of your puller &	drag/grading eq	uipment?	,,,,,,							
	16,000lbs									
What other recreational trail uses are planned for this bridge?										
None										
If there are other Recreational uses planned, how much of the bridge cost will be paid for by non-snowmobile or non-ATV users?										
RTP Funds Applied for										
Yes No Have you contacted your local <u>DNR Water Management Specialist (WMS)</u> regarding a permit?										
Yes On No Is a permit needed? (Please provide any written correspondence from WMS.)										
Yes No Have you conta	cted your County	/ Zoning I	Dept. re	garding a	floodplaiı	n determination?				
○ Yes ● No Will an H & H (hydrologic and h	ydraulic) :	study be	e required	?					

Bridge Project Detailed Description

The Langlade County Highway Department is planning on replacing the CTH H bridge over the Prairie River in the Town of Parrish. This provides an opportunity to greatly improve the trail and safety of this crossing for Snowmobile and Winter ATV use. Currently the snowmobile/ winter ATV trail is utilizing the existing highway bridge to cross the Prairie River. The angel of the access to the bridge relative to the road make visibility difficult when making the crossing. The addition of the recreational wing will separate vehicle traffic and recreational traffic at this location and will allow for a groomed surface on the crossing.

All permitting is to be handled by and at the cost of the Highway Department.

Motorized Recreation Grant Application

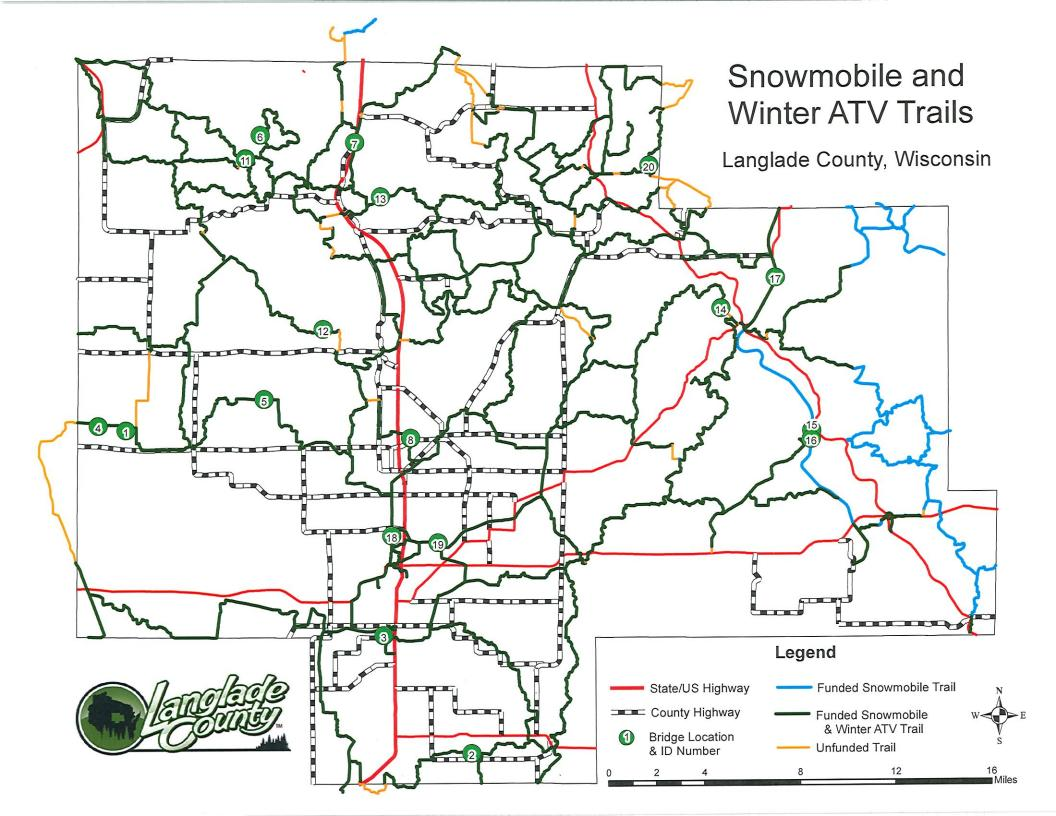
Form 8700-159 (R 04/22)

Page 4 of 5

Appendix A (continued)

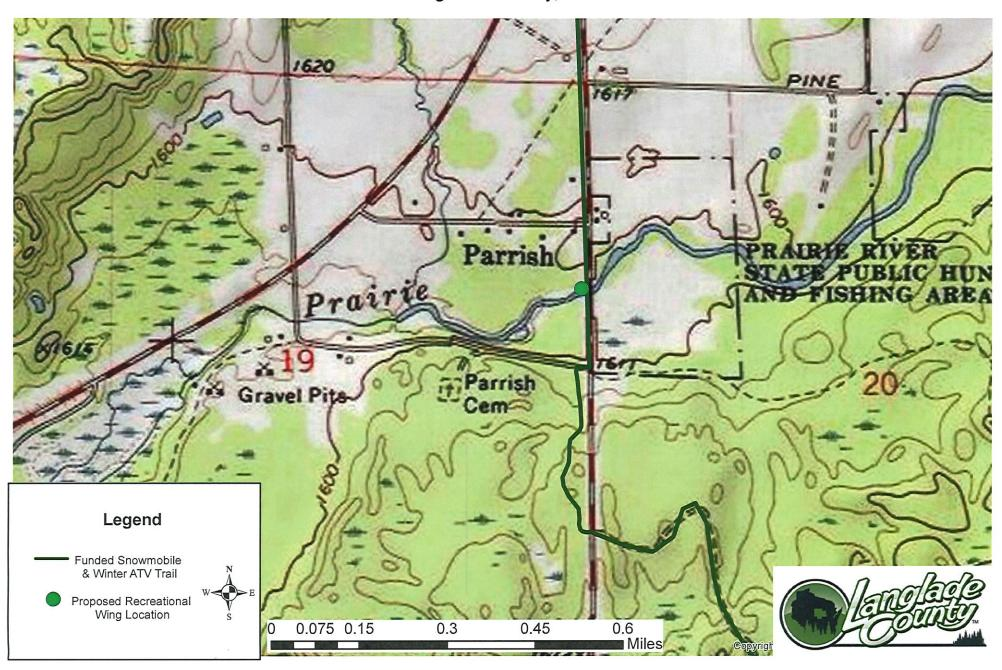
Sumn	narize Costs ir	ı Ap	propriate Catego	ories:			
				Bridge Structu	ire		
				Quote 1		Q	uote 2
					0	Steel	○ Wooden
Bridge	e Dimensions:			12x72	_		
Bridge	e Manufacturer	:					
Desig	n Weight Load			Ibs			Ibs.
Cost	of Structure:	1.	Engineering	\$ <u>11,576</u>	\$.		
		2.	Structure	\$ <u>98,948</u>	\$.		
			Subtotal	\$ <u>110,524</u>	\$.		
				Quote 1		C	luote 2
			•	Contractor or O Spon	sor Oco	ntracto	r or 🔾 Sponsor
Instal	lation Costs:			Estimate		Е	stimate
1.	Engineering			\$	\$		
2.	Site Preparation	on		\$	\$		
3.	Abutments			\$	\$		
4.	Pilings/Piers			\$ 6,945	\$		
5.	Approaches			\$ 19,643	\$		
6.	Riprap			\$ <u>4,341</u>	\$		
7.	Labor			\$	\$		
8.	Equipment Re	nta		\$	\$		
9.	Culverts			\$	\$		
10.	H & H Study			\$	\$		
11.	Wetland Delin	eati	on	\$	\$		
12.	Other Polyme	r O	verlay	\$ 14,297	\$		
			Subtota	I \$45,226	\$		
			Total Cos	t \$ 155,750	\$		
For	the applic	ati			owest of the two	auot	es.
						_	
	e Deck and F	kall	ing Projects	() (6)	ntractor O Sponsor	O Clu	D
Rudge	e Dimensions:						

Er	tire Deck and Railing Projects		○ Contractor	○ Sponsor	O Club	
Bri	dge Dimensions:					
De	sign Weight Load		Ibs.			
1.	Materials	\$		\$		
2.	Labor	\$		\$		
	Tota	al \$		\$		



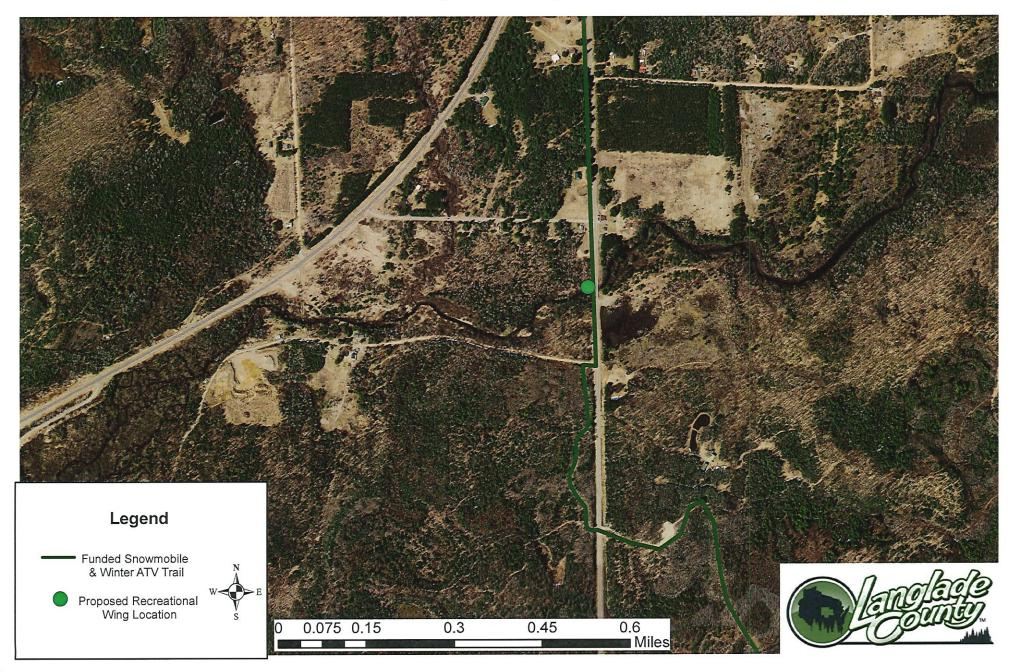
County Highway H Recreational Wing

Langlade County, Wisconsin



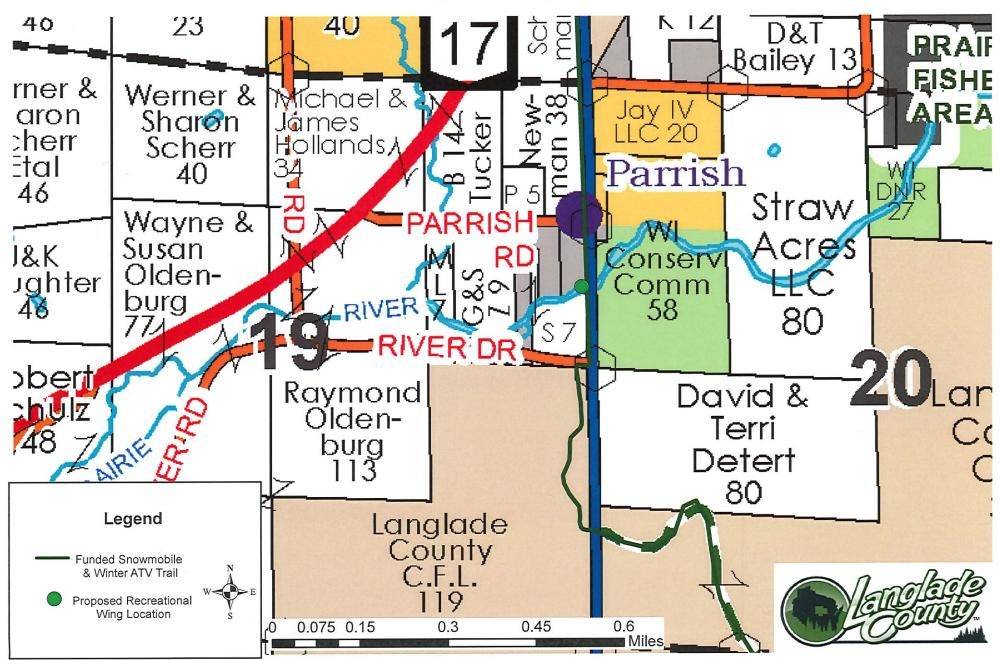
County Highway H Recreational Wing

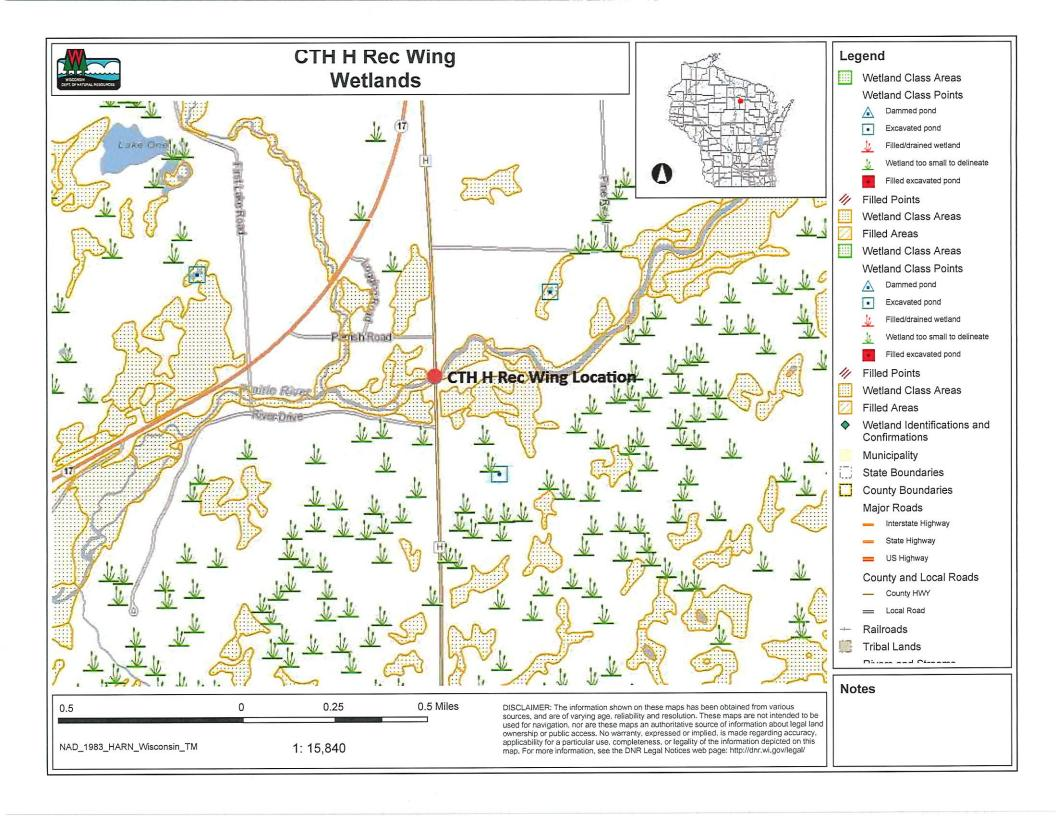
Langlade County, Wisconsin




County Highway H Recreational Wing

Langlade County, Wisconsin







South of Bridge Looing North



North of Bridge Looking South



On North End of Bridge Looking North