#### #7 Sawyer Co Trail 3 Rehab (Sissabagama to Bridge)

State of Wisconsin **Motorized Recreation Grant Application** Department of Natural Resources For: (choose all that apply) Form 8700-159 (R 02/2024) dnr.wi.gov Page 1 of 5 Due Date: April 15 ☐ Snowmobile Trail Aid Notice: Completion of this form is required under Wisconsin Statutes 23.09(26) and 23.33. Failure to complete this form will result in denial of financial assistance. Personally identifiable information found on this form is not intended to be used for any other purpose. The Department of Natural Resources (DNR) may provide this information to requesters as required by Wisconsin's Public Records law (ss. 19.31 - 19.39, Wis. Stats.). **DNR Use Only** Instructions: Applications may combine more than one source of funds. They may be submitted for consideration of traditional ATV, UTV, Snowmobile and Motorized Category Number Stewardship funding. Submit one copy of all forms and attachments. See Page 2 for necessary attachments. Send applications to your Community Services Specialist. Section 1: Applicant Information Applicant / Organization Name Check Recipient: Individual other than authorized individual to act on behalf of the applicant. Sawyer County Forestry Department Select if the same as applicant. Individual Authorized to Act on Behalf of Applicant per Resolution Check Recipient Name (Name to Appear on Check) Greg Peterson Title Title Forest Administrator Address Address 10610 Main Street, Suite 100 City ZIP Code State City State ZIP Code Hayward WI 54843 Telephone Number **Email Address** (715) 634-4846 greg.peterson@sawyercountygov.org Section 2: Project Information Required for all Projects **Project Title Current Funded Miles** New Miles (if applicable) Trail 3 Rehab Sissabagama Road - Bridge 1.32 **GPS Coordinates:** Township Range County Section 1/4 1/4 1/4 O E Lat. Sawyer 38 N 9 W Long. **Project Description Summary** This application is for rehabilitation of 1.32 miles of summer ATV Trail 3 from Sissabagama Road to the ATV bridge. This portion of the trail currently has poor rocky quality material on it and has poor drainage. This section of trail will have 4 inches of gravel 10 feet wide placed down and crowned. One 20 foot 15 inch culvert will be replaced at location specified on map. I certify that all maintenance land use agreements are on file. **Estimated Cost** Maintenance Acquisition Insurance Development Bridge Rehab. Trail Rehab. **Total Estimated Cost** \$30,650.00 \$30,650.00 Leave Blank - DNR Use Only **Applicant Certification** Printed Name of Authorized Official Official's Title Greg Peterson Forest Administrator As the applicant's authorized official, I certify that, to the best of my knowledge, the information in this application is true and correct.

Signature of Authorized Official

#### **Motorized Recreation Grant Application**

Form 8700-159 (R 02/2024)

Page 5 of 5

Appendix B - Required for	Trail/Qualified Trout	e Rehab, Reroute	or Development					
	ualified Troute	New Trail T	rail Reroute (Mandat	ory or Discretionary)				
County	, OE	Section 1/4 1/4 1/4	GPS Coordinates: Lat.					
Sawyer	38 N 9 ⊙W		Long.					
Funded Trail Name or Number (SN.	IARS if applicable)	1 40 -		rehabilitation funds in the				
Trail 3		<u> </u>	es   No Year:	<u> </u>				
Trail is located on:  Orivate property  Publi	ic property	Easement or Landown	er Use Agreement years	Expiration Date				
Landowner Where Trail is Located			Telephone Number					
Sawyer County Forest								
What other recreational trail uses a	re planned for this trail?							
This is a dual funded snowmobil there are other Recreational uses		e trail development/reha	b. cost will be paid for b	by other users?				
None								
How many miles would be affected	if this project is not funded	1? Will this result in	closure of a trail?	ina 🔘 Na				
1.32				es  No				
Is this a critical section to the overa	all trail system? Is there	e a reasonable alternativ	/e?					
Yes    No								
Does any section of this trail contain a bridge? Yes	or in the next four w	ire rehabilitation now ears? Yes •	What is the wo	eight of your puller & drag/ ment?				
				lbs.				
Yes No Have you contact	cted your local <u>DNR Wate</u>	Management Specialis	st (WMS) regarding a pe	ermit?				
Yes No Is a permit need	es   No Is a permit needed? (Please provide any written correspondence from WMS.)							
Yes    No    Will this project	Yes O No Will this project be located near or cross any intermittent or perennial waterway? Surface Water Data Viewer							
Yes No Will this project	es  No Will this project be located near or cross any wetland?							
	involve land disturbance – th mile for a typical trail)			more of land?				

#### **Trail Project Detailed Description**

This application is for rehabilitation of 1.32 miles of summer ATV Trail 3 from Sissabagama Road to the ATV bridge. This portion of the trail currently has poor rocky quality material on it and has poor drainage. This section of trail will have 4 inches of gravel 10 feet wide placed down and crowned. One 20 foot 15 inch culvert will be replaced at location specified on map.

State of Wisconsin Department of Natural Resources PO Box 7921, Madison WI 53707-7921 dnr.wi.gov

#### **Recreation Grant Project Cost Estimate Worksheet**

Form 8700-014 (R 02/23)

Page 1 of 2

For use with Recreation Grant Application Forms

Project Name:		Prepared By:	Date
Trail 3 Rehab S	Sissabagama Rd to Bridge	Kyle Cummings	04/02/2024
County	Project Applicant:	Landowner Name	Public
Sawyer	Sawyer County Forestry Department	Sawyer County	O Private

1	DEVELOPMENT PROJECT ITEMS  List by individual item or break down by Use Areas  (See Item List On Back Of This Form)	Quantity	Unit of Measure	Component Costs	Estimated Total Item Cost
;	Surfacing 3/4" gravel (\$26.00/yard)	875	yards	\$26.00	22,750.00
,	Grading (\$5,500/mile)	1.3	miles	\$5,500.00	7,150.00
,	Culvert	1	culvert	\$250.00	250.00
,	Culvert Installation (Labor)	1	unit	\$500.00	500.00
			<del>  </del>		

#### NOTE:

- For development projects, contingency and indirect costs are <u>not</u> eligible expenses.
- For acquisition projects, complete the Acquisition Project Cost Estimate Section of this form.



# Trail 3 Rehab Sissabagama Rd. to ATV Bridge Sawyer County, WI T38N R9W

County Highway

State Highway

-- Town Road

Legend

Rehab Section

Sawyer County Rec Trails

- ATV Route

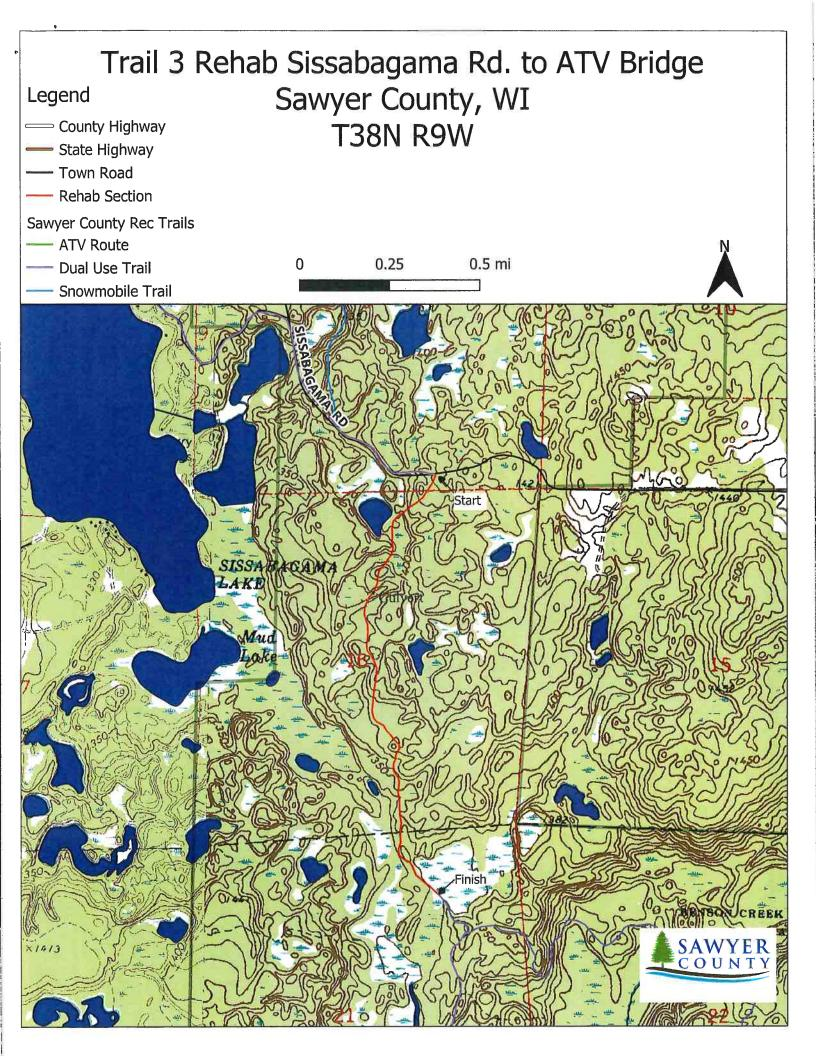
— Dual Use Trail

Snowmobile Trail

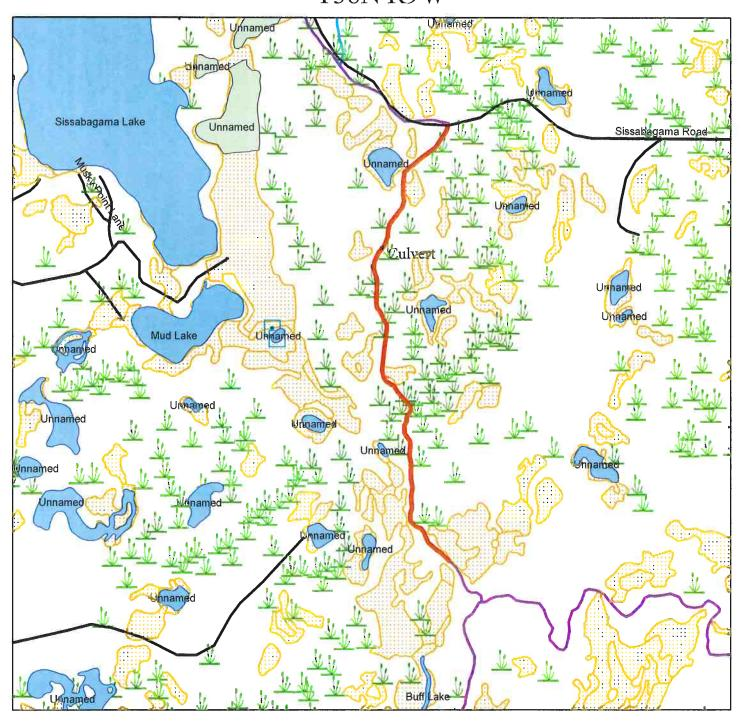
0 0.25 0.5 mi



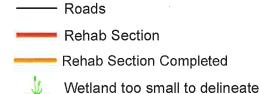





## Trail 3 Rehab Sissabagama Rd to ATV Bridge Sawyer County, WI T38N R9W



### Legend



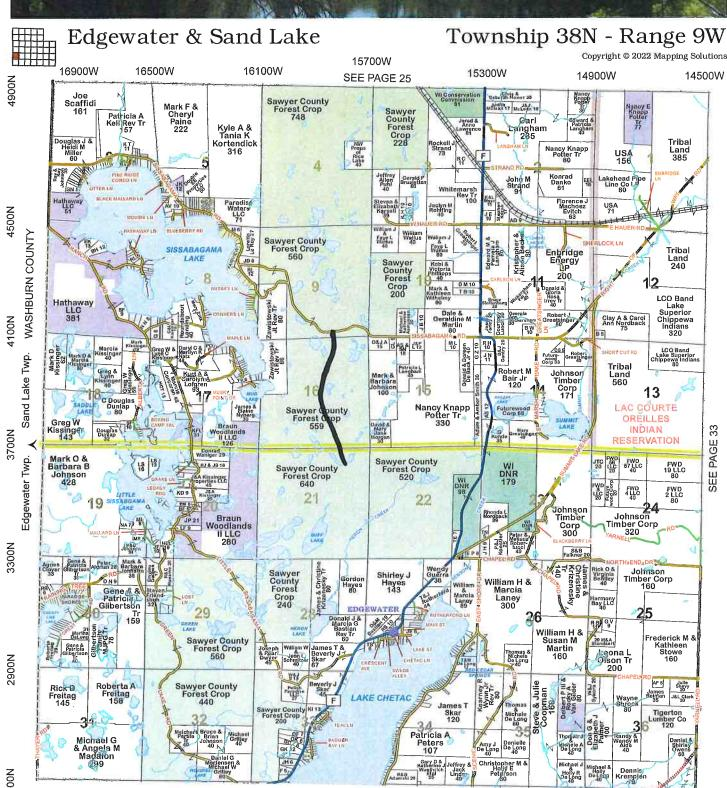






Wetland Class Areas





SEE PAGE 39